Southern Gulf Islands Active Transportation Plan



VALLEY HOME FARM



March 2022

A t

LIN





ACKNOWLEDGEMENTS

The Capital Regional District conducts its business within the traditional territories of over 20 First Nations, including Songhees, x^wsepsəm (Esquimalt), WJOŁEŁP (Tsartlip), BOЌEĆEN (Pauquachin), STÁUTW (Tsawout), WSIKEM (Tseycum), MÁLEXEŁ (Malahat), Sc'ianew (Beecher Bay), T'Sou-ke, Pacheedaht and Pune'laxutth' (Penelakut). All of whom have a long-standing relationship with the land and waters from time immemorial that continues to this day.

In collaboration with our project partner, the Union of BC Municipalities (UBCM) as well as the project consulting team of Watt Consulting Group, we would also like to thank all the Capital Regional District staff, local trail organizations, island residents, area First Nations and local government elected officials, stakeholders, and community decision makers who provided their feedback and ideas into this process.

In particular, we are grateful to the contributions of the project advisory group.





EXECUTIVE SUMMARY

In late 2020, the Capital Regional District (CRD) applied for and was awarded an Active Transportation Planning Grant from the Union of British Columbia Municipalities (UBCM). These grant funds were dedicated to developing an Active Transportation Plan for the largest islands within the Southern Gulf Islands Electoral Area: Galiano, Mayne, Saturna and North and South Pender Islands. This project builds on existing mapping proposals for the Islands, including the CRD Regional Parks' proposed spine trails and trails managed by CRD local Parks and Recreation Commissions as well local trail societies on each island. Additional objectives of this project are:

- **Policy analysis** to define best practices in trail building and Provincial requirements and applicable road standards
- **Community engagement**, including community mapping to prioritize active transportation routing

Undertaken from January 2021 to February 2022, the SGI Active Transportation Plan was guided by a collaborative process involving staff from the CRD, First Nations, Active Transportation Advisory Groups, community stakeholders and the consulting team.

Public engagement activities for this project involved three rounds of public engagement. Based on the responses received, there is support for active transportation improvements on the islands, with a majority of respondents indicating that safety is an issue and that they would consider biking/walking more if there were safe pathways to do so. This safety concern is also reflected in the prioritization of Active Transportation Improvements (shown below), with the top three being:

- 1. Creating more space for safe walking and cycling on roadways
- 2. Developing new off-road trails for walking and cycling that also connect key destinations
- 3. Improving the accessibility of existing trails for multiple users and modes





One of the major outcomes of the engagement activities was the development of an updated set of trail maps for all four islands with the objective of supporting future transportation and trail planning work on the islands.

In addition to updating the mapping, the engagement activities also helped develop Active Transportation priorities for the SGI based on the feedback received during this process. They are:

1. Coordination

Discussion around why coordination is needed and how it will help.

2. Safety & Accessibility

Discussion presents some initial ideas to improve the perception of safety on the islands.

3. Improved Connectivity

Prioritizes connections to explore further with respect to transportation trails on all four islands. A table of priorities has been created based on feedback received during engagement. These priorities can be further refined with input from the community or local trail organizations.

4. Convenience and Comfort

Provides some insight on building supporting infrastructure on the island to support community and visitor comfort and convenience while using the active transportation network on the islands. Topics include amenities like bike racks, signage, wayfinding, information sharing, EV bike charging etc.

Overall, there is potential to develop alternate transportation paths on the SGI, that would not only improve the environment of the islands but would also be beneficial in improving the health of the residents, improve accessibility to various parts of their island and reduce GHG emissions. This plan is just beginning to tap into this potential, and it is hoped that it can provide a foundation for future Active Transportation Improvements on the SGI EA.





TABLE OF CONTENTS

ACK	NOWL	EDGEMENTS	1
EXEC		SUMMARY	2
APP		ES	5
1.0	INTRO	ODUCTION	7
	1.1	What is Active Transportation?	9
	1.2	Approach	11
2.0		VE TRANSPORTATION POLICY FRAMEWORK	15
	2.1	Official Community Plans	15
	2.2	Other Plans	19
3.0	CURF	RENT CONDITIONS	23
	3.1	Context	23
	3.2	Existing Conditions (and maps)	26
		3.2.1 North Pender Island map	27
		3.2.2 Galiano Island map	27
		3.2.3 Saturna Island map	
		3.2.4 Mayne Island map	
	3.3	Issues and Opportunities	
4.0	COM	MUNITY ENGAGEMENT AND MAPPING	
	4.1	Public Engagement	38
	4.2	What We Did	
	4.3	Interactive Mapping	40
	4.4	Survey Responses Specific to AT	43
	4.5	Ideas Tool	45
	4.6	Mapping	45
5.0		VE TRANSPORTATION GAP ANALYSIS	47





	5.1	Gap Analysis	
	5.1	Pender Island	48
	5.2	Galiano Island	48
	5.3	Saturna Island	49
	5.4	Mayne Island	49
6.0	BEST	PRACTICES IN RURAL ACTIVE TRANSPORTATION	51
	6.1	Active Transportation Design Guidelines	51
	6.2	Potential Roadway Cross-Sections	54
		6.2.1 Main Rural Road	54
		6.2.2 Major Rural Road	55
		6.2.3 Minor Rural Road	56
		6.2.4 Residential / Local Road	57
	6.2	Road Standards	58
7.0		VE TRANSPORTATION PRIORITIES	60
	7.1	Coordination	60
	7.2	Funding	65
	7.2	Safety and Accessibility	68
	7.3	Improved Connectivity	69
	7.4	Convenience and Comfort	77
8.0	NEXT	STEPS	79

APPENDICES

Appendix A: Trail Maps Appendix B: What We Heard Report – Round 1



Section 1 – Introduction, Active Transportation and Approach





1.0 INTRODUCTION

In late 2020, the Capital Regional District (CRD) applied for and was awarded an Active Transportation Planning Grant from the Union of British Columbia Municipalities (UBCM). These grant funds were dedicated to developing an Active Transportation Plan for the largest islands within the Southern Gulf Islands Electoral Area: Galiano, Mayne, Saturna and North and South Pender Islands. Collectively and for this plan the area is referred to as the Southern Gulf Islands (SGI).







Alignment with Southern Gulf Islands

Transportation Integration Plan

In tandem with this Active Transportation Plan, the Capital Regional District developed a Transportation Integration Plan that encompasses walking, cycling, public transportation and passenger ferry / water taxi service. Building from past studies



and community feedback, the purpose of that larger overarching project is to create a blueprint to move from ideas to action when it comes to transportation on and between the largest Southern Gulf Islands. That project report can be found on the <u>CRD website</u>.

The Active Transportation Plan project builds on existing mapping work completed for Galiano, Mayne, Saturna, and the Pender Islands, including the CRD Regional Parks' proposed spine trails and trails managed by CRD local Parks and Recreation Commissions as well local trail societies on each island.

Additional objectives of this project are:

- **Policy analysis** to define best practices in trail building, provincial requirements and applicable road standards
- **Community engagement**, including community mapping to prioritize active transportation routing

The Active Transportation Plan key components shown below are critical to advancing active transportation planning for the SGI. A network of recreational and transportation trails will enable vulnerable residents and visitors to participate more fully in community life and better access services. In addition, safe options for biking and walking will encourage residents and visitors to live a more active lifestyle and improve community health outcomes, as well as reduce transportation costs, greenhouse gas emissions, and vehicle congestion on BC Ferries.

Active Transportation Plan Key Components

- An inventory of existing trails and an updated trail map for all four islands resulting from public engagement
- Top priorities by island for Active Transportation connections (proposed)
- Best practices to help guide the development of new trails and maintenance of existing trails on the Islands
- Summarizing outcomes in this document as well as defining the scope of Active Transportation as part of the Integrated Transportation Plan





1.1 What is Active Transportation?

This section largely draws from Chapter B of the BC Active Transportation Design Guide (BCATDG), which includes a detailed overview of active transportation and its benefits. According to the guide, active transportation is defined as follows: "Any form of human-powered transportation, including walking, cycling, or rolling using a skateboard, in-line skates, wheelchair, or other wheel-based forms of human-powered transportation. It also includes winter-based active modes, water-based active modes, and horseback riding, although these modes are typically more recreational in nature."







Active transportation users are a diverse group and include those who are walking, cycling, rolling (e.g., skateboarding, longboarding, scootering) and people using mobility devices such as wheelchairs, walkers, and strollers. All these forms of active travel are pursued for a variety of reasons; some people may choose to walk for recreation, others may bike to work, some may use active transportation due to the lack of a personal vehicle, and others may be choosing to travel this way because of the environmental benefits. The reasons to travel by an active mode are multi-fold and so are the benefits, discussed below.

BENEFITS OF ACTIVE TRANSPORTATION



Environmental Benefits

Active transportation can cut GHG emissions and air pollution and is a critical part of lowering overall emissions in the SGI's transportation sector. According to a study conducted by the CRD in 2020, almost 50% of the GHG emission for the SGI Electoral Area (EA) was from transportation.



Economic Benefits

Active transportation has multiple economic benefits. Using active transportation as the main way of getting around is more economical compared to owning a vehicle and can enable participation in the economy by a broader spectrum of society. Neighbourhoods and destinations that are more accessible and attractive for people using active modes can attract more visitors and tourists, who contribute to the local economy. Maintaining the SGI economy as a visitor destination without adding further automobiles to the constrained road and ferry network also supports the ability for island residents and goods to move more freely.









Health Benefits

Hundreds of academic papers and technical reports have found that active transportation is associated with healthier communities. This includes physical activity lowering the risk of early death and chronic diseases including obesity and cardiovascular issues along with mental health benefits and cleaner air from reduced emissions.

Societal Benefits

Active transportation facilities can help make a community more accessible, affordable, and equitable. It can encourage social interactions and create opportunities for face-to-face meetings, helping build trust, respect, understanding, and a sense of community.



Safety Benefits

Active transportation facilities that are well designed enhance the overall visibility of active transportation users, helping to reduce the risk of collisions and fatalities. This can create a safer transportation system for all road users.

1.2 Approach

Undertaken from January 2021 to February 2022, the SGI Active Transportation Plan was guided by a collaborative process involving staff from the CRD, First Nations, Active Transportation Advisory Groups, community stakeholders and the consulting team.

The Plan encompassed four distinct tasks that are presented briefly below:

TASK 1 – Updating trail mapping. The consultant team updated mapping using available literature, maps and studies provided by the CRD. The trail maps were digitized and then uploaded into GIS and a series of map outputs were created for review and edits by local trail societies, other stakeholders, and the public. The feedback received was used to edit and finalize the trail mapping. It is anticipated that the final output will be used to create informational trail material for residents and visitors, including residents who may be travelling between Southern Gulf Islands.





TASK 2 – Community engagement on issues, opportunities, and priorities. The

outreach was a combined task between this Plan and the larger Transportation Integration Plan. Engagement was done in three stages:

- **Targeted Outreach** took place in Spring 2021 and involved virtual workshops with the Transit Advisory Groups (TAG), stakeholder outreach, and information provided to the community via the CRD website, posters, and a media release.
- Round 1 engagement took place in Fall 2021 and invited the public to provide feedback using the CRD's digital engagement platform which included interactive mapping, quick polls, a survey, and an ideas forum. A mailout FAQ was sent to every SGI mailbox to encourage people to fill out the survey.
- Round 2 engagement completed in January 2022 focused on public feedback on the different options for establishing a transportation function for the SGI.





TASK 3 – Literature review to understand best practices in the rural context specific to governance, coordination, trail construction and maintenance basics like: classification, signage, surfacing, wayfinding etc.

TASK 4 – Summarizing outcomes and providing overarching thoughts in terms of Active Transportation (i.e., in an Integrated Transportation Framework).





PLAN OUTREACH AND INVOLVEMENT

Transportation Advisory Group Participating Organizations:

- Community Economic Sustainability Commission
- Southern Gulf Islands Tourism Partnership
- Southern Gulf Islands Community Resource Centre
- CRD Liaisons + Senior Transportation Planner
- Southern Gulf Islands Harbour Commission
- Ferry Advisory Committee
- Water taxi providers
- Indigenous Liaison
- SGITP Water taxi pilot
- Salish Sea Inter-Island Transportation Society
- Mayne Island Bus Society
- Saturna Shuttle
- Moving Around Pender
- Galiano Bus Society
- Gertie
- BC Community Bus Coalition
- Galiano Trails Society
- Mayne Island Pathways
- Moving Around Pender
- SGI Parks and Recreation Commissions
- Gulf Islands Trails Society + Citizen cycling reps

First Nations:

- Tsartlip Nation,
- Tsawout Nation
- Tseycum Nation
- Penelakut Nation

Stakeholder Organizations:

- Internal CRD (Regional Planning, Regional Parks, SGI Parks Commission, SSI Transportation Commission, etc.)
- Islands Trust
- Water Taxi Service Providers
- BC Ferries
- BC Transit
- Ministry of Transportation and Infrastructure
- Emcon
- School District 64 + School Trustees
- Parks Canada
- RCMP



Section 2 – Active Transportation Policy Framework





2.0 ACTIVE TRANSPORTATION POLICY FRAMEWORK


There is a strong policy framework supporting Active Transportation development in the Southern Gulf Islands. As part of the development of this plan, the project team reviewed all of these plans to identify specific supporting policies. The following provides a summary of that review.

2.1 Official Community Plans

North Pender Official Community Plan

The goal of the North Pender Official Community Plan (OCP) is "to plan for a transportation system which meets the needs of residents and visitors and provides for a variety of modes of transportation without detracting from the rural character of the community" (1.2.11; BL182).

• The Local Trust Committee (LTC) will "cooperate with the Pender Islands Parks Commission in the identification, designation and creation of linear parks and trails to connect residential areas and services" (3.1.3.14).



 Regarding active transportation, it is an advocacy policy of the LTC that "The Ministry of Transportation ("MoTI") shall be requested to allocate sufficient space within a road right of way to allow for the development of pedestrian and bicycle paths separate from vehicular traffic and to construct such paths should the opportunity present itself" (2.6.13).

 Infrastructure considerations when building pathways include the identification of "environmentally sensitive areas, at-risk species and their habitats, biodiversity and respect for the integrity of farms" (3.1.3.2; BL 182) and "that maintenance contractors retain as much roadside vegetation as feasible" (3.1.3.11).





South Pender Official Community Plan

The Land Transportation Objectives of the South Pender OCP are "to encourage and support alternative transportation initiatives, including...a bicycle path network and walking trails" that have "minimal adverse effects on the natural environment, [are] compatible with the rural character of the island, and primarily [serve] the South Pender Island community" (6.1.3 (a)).

 The LTC will "support agency and community group efforts to develop the network of bicycle routes, pathways, walkways and trails shown on OCP Schedules "D" and "H"" (BL 115 iv) and will

Islands True	st
	SOUTH PENDER ISLAND
	OFFICIAL COMMUNITY PLAN
	BYLAW NO. 107, 2011
	AS AMENGED BY SOUTH PENCER ISLAND LOCAL TRUST COMMITTEE BRAWIEJ NO. 118, 115 AND 119
	NOTE: This Bylaw is consolidated for convenience only and is not to be construed as a legal document.
	Certified copies of the Official Community Plan are available from the Islands Trust Office, Suite 200 – 1627 Fort Street, Victoria BC V3R 1H8
Consolidated: Decembe	n, 3891

"use rezoning applications as an opportunity to work toward development of the network of bicycle routes, pathways, walkways and trails shown on OCP Schedules "D" and "H" (6.1.3 (b) v).

- Agencies and community groups are requested to "prioritize bicycle and pedestrian paths over on-road bicycle lanes where feasible" (BL 115 iii)
- The Local Trust Committee will also "support implementation of the Capital Regional District ("CRD") Gulf Islands Regional Trails Plan on South Pender Island" (BL 115 vi).
- OCP Advocacy Policy reads that MoTI is requested "to assist in the ongoing development of the island's trail system by allowing the trails and related development under the auspices of the Pender Islands Parks and Recreation Commission on road rights-of-way and ocean accesses" (I) and that "The Islands Trust has an agreement with the ministry regarding road standards within the Islands Trust area and the procedures for designation of scenic and heritage roads and cycle paths" (6.1).





Saturna Island Official Community Plan

The Public Transportation Advocacy Policies of the Saturna Island OCP encourage transportation developments that "reduce dependence on private motor vehicles for travel to and from the Area." (F.1.2; BL 101) and that island highways "include public paths, walkways and trails...to assist in meeting local and provincial targets for greenhouse gas emission reduction" (F.2.4; BL101).

• The LTC requests that MoTI "support alternative transportation initiatives including....bicycle path networks and walking trails linking population to

Isla	nds Trust
	SATURNA ISLAND LOCAL TRUST COMMITTEE OFFICIAL COMMUNITY PLAN BYLAW NO. 70
	as aaended by saturna kland local trust committee Bylawe: 101, 109, 117, 124, 127
	NOTE: This bylaw is consolidated for convenience only and is not to be construed as a logic document. Confine copies of the Official Community Plan are available from the shareds Truct Office, 200 – 3027 ford Street, Viscosit, &C. VIRI 196
Consolida	sef February 18, 2020

services" (F.2.8; BL 101) and to "co-operate in the development of new public recreational lands by: a) approving applications by the Parks and Recreation Commission for trails on road rights-of-way; b) approving community applications to fund and construct cycle paths; and c) requiring new or upgraded roads to include cycle paths as outlined in the protocol agreement between the Ministry and the Islands Trust" (E.1.14).

• The Saturna Island LTC will "give high priority to the provision of trails for pedestrian walkways, horse riding trails, and bicycle paths" (F.2.5) to facilitate "movement...within a neighbourhood and to connect neighbourhoods to viewpoints, coastal areas, parks, open space areas, and centres of island activity" (F.2.1).






Galiano Island Official Community Plan

Land Transportation Objectives of the Galiano Island OCP include "[ensuring] roadways are safe for all users" and "[encouraging] alternative forms of transportation resulting in reduced emissions of greenhouse gases" (7; BL216).

 A specific emphasis is placed on developing active transportation infrastructure, stating that MoTI and other appropriate agencies be encouraged to "support alternative transportation initiatives, including...a bicycle path network and walking trail linking population centres to services" (Land Transportation Policy (t); BL 216) and that "MoTI should be requested to consider the



creation of bicycle paths within highway dedications" (Land Transportation Policy (u); BL 216) with a priority focus on Sturdies Bay Road.

 Support for Active Transportation facilities are found under Land Transportation Policies where "the LTC may require alternatives to parking spaces, including but not limited to bicycle racks" (Land Transportation Policy (a); BL 216) and that BC Ferry Services Inc. is encouraged to "to create and maintain facilities and services, including bicycle racks, supporting travel by means other than private automobile" (Water Transportation Policy (h); BL 216).





Mayne Island Official Community Plan

Advocacy Policies of the Mayne Island OCP state that "MoTI and others are encouraged to support alternative transportation initiatives, including...bicycle path networks and walking trails linking population to services" (3.1.1.11; BL 151).

 The policies also state that the LTC "should support the development of a bicycle path network in cooperation with MoTI, and the MoTI shall be requested to provide cycling paths along all major roads at the time of road construction or major upgrading" (2.7.4.12; BL 151).



• In addition, "the Mayne Island Parks and Recreation Commission shall be requested to develop a network of walking trails as a means of transportation in order to link population and service centres on the Island" (2.7.4.9; BL 151).

2.2 Other Plans

Experience the Gulf Islands Concept Plan (2016)

Experience the Gulf Islands ("ETGI") started as a transportation (trails) focused initiative that grew and evolved into an inter-island community tourism initiative for the Southern Gulf Islands (Galiano, Mayne, North and South Pender, Salt Spring, Saturna).



- An objective of the Concept Plan itself is to provide local trail societies with leverage when applying for grant funding. The Plan's policy goals include generating greater economic benefits for local people and enhancing the well-being of communities and making positive contributions to the conservation of natural and cultural heritage.
- The ETGI Concept Plan summarizes several short-, medium- and long-term transportation goals for the SGI. One key goal that relates to Active






Transportation identified in the ETGI Concept Plan is: **build sustainable transportation connections and linkages that limit or lower on-island car traffic, such as cycling and walking paths.**

Gulf Islands Regional Trails Plan (2018)

The Capital Regional District ("CRD") Regional Trails Plan for the Gulf Islands advances regional goals to connect trails across the CRD. It identifies a conceptual multi-modal spine trail on each of Galiano, Mayne, North and South Pender, Salt Spring, and Saturna Islands.

 "Each of the trail routes proposed in this plan will connect a main transportation hub, such as a ferry terminal, with key destinations on island; for example, a commercial hub or a regional, provincial or national park" (5), and in total the



five new regional trails will cover approximately 50kms and help to facilitate transportation and tourism goals in the SGI.

- The Gulf Islands Regional Trails Plan sets out policy direction specific to these regional trails that supplements the direction provided by the Regional Trails Management Plan (2016). In particular, the Plan notes that the regional trails in the Gulf Islands "will be developed and classified as Bike and Pedestrian Trails, located within the public road dedications, separated from the travelled portion of the road and developed using a phased approach" (5).
- Some further policies outlined in the Plan include opportunities for public input on trail design, field checks for significant archaeological/cultural features, coordinating with First Nations to create signage, and liaising with MoTI, BC Ferries and CRD commissions to align resources, create efficiencies and achieve multiple goals.
- The Plan provides guidance on how development of these conceptual regional trails will be prioritized and how the CRD will work with others to implement the plan.
- "Completion of this Plan achieves a strategic action identified in the Regional Parks Strategic Plan 2012-2021 and a priority action identified in the Regional Trails Management Plan" (5).





- The Plan supports or complements other initiatives, including the Experience the Gulf Islands Concept Plan, The Great Trail, and the Salish Sea Marine Trail.
- The potential trials identified in this plan are conceptual and will need to be confirmed before implementation.

<u>Galiano Island Parks and Recreation Commission</u> <u>Master Plan (2020)</u>

The Galiano Island Parks and Recreation Commission's ("GIPRC") Master Plan provides a direction and focus for the planning, acquisition, development, operation and maintenance of CRD community parks, shore accesses and hiking and multi-use trails and the planning and development of community recreational opportunities for the Galiano service area (1).



 The community consultations that informed this
 Plan were "conducted against the backdrop of external initiatives that also influenced the review. These included a CRD

external initiatives that also influenced the review. These included a CRD proposal to create a multi-modal road-side trail from Sturdies Bay to Montague Harbour through The Bluffs community park" (2).

- Several policies that GIPRC have developed around trail use is that trails are for non-motorized use only, and that trails may run through existing parks, exist on their own, as easements or as casual paths through private property.
- A priority for the Commission is to assess the potential of developing trails that link key community amenities and communities.
- GIPRC has a policy to support the development of multi-use trails to accommodate cyclists, and to advocate for the development of safer facilities for cyclists.
- The Commission also plans to work with MoTI and CRD in advocating for improvements to the Sturdies Bay Trail, which is not useable by wheeled vehicles.



Section 3 – Current Conditions





3.0 CURRENT CONDITIONS

3.1 Context

For the purposes of this plan, Galiano, Mayne, North and South Pender, and Saturna Islands are collectively referred to as "the islands". These islands are within the traditional territories of several First Nations. Four First Nations have reserve lands on the Gulf Islands: Tsawout and Tseycum First Nations share a reserve on Saturna Island and one on South Pender Island, Tsartlip First Nation has a reserve on Mayne Island, and Penelakut Tribe has reserve land on Galiano.

These islands are within the Islands Trust Area. Islands Trust provides both local land use planning services and broader oversight to foster the preservation and protection of the Trust Area's ecosystems, to sustain the islands' character, and to support healthy communities. In addition to the Southern Gulf Islands, Salt Spring Island is also a key part of the archipelago and the economic and social fabric of the islands, including access to further services and Gulf Islands Secondary School. The population in the SGI EA is ageing, with residents in the 65 and over category forming almost 43% of the total population (StatsCan, 2016). While the population growth trend from the last census was negative (-2.8% from 2011 to 2016), this has been reversed recently and the SGI EA has seen a surge in population growth in the most recent census (+28.9% from 2016 to 2021). This in turn impacts resources, infrastructure and available transportation amenities on the islands. From this perspective, this planning work is timely and necessary.

BC Ferries provides ferry service to the Southern Gulf Islands from Swartz Bay and from Tsawwassen. Service to Salt Spring Island is provided from Crofton to Vesuvius, Swartz Bay to Fulford Harbour, and Tsawwassen to Long Harbour.

The Ministry of Transportation & Infrastructure (MoTI) has jurisdiction over roads in the unincorporated electoral areas and has responsibility for ongoing maintenance and road improvements in the SGI Electoral Area (SGI EA). MoTI and Islands Trust have an agreement to maintain rural road standards and to protect heritage aspects of the road corridors on the islands, with road maintenance work carried out by contract, currently Emcon.





There are many trails on the SGI, however, the majority of these trails are recreational trails and cannot be used for transportation as they do not connect key destinations such as ferry terminals, docks and marinas, residential areas, shopping and services, schools, and other community gathering places. The existing recreational trails may also not be suitable for or allow wheeled active transportation, such as bicycles, mobility devices like wheelchairs, or rollers. Recently, however, there has been increased interest in transportation trails in the SGI given their potential to provide an alternate mode of transportation for residents and visitors alike, to connect between different origins and destinations on the islands. In this respect, these trails are also able to address GHG emissions, sustainability, and environmental stewardship.

As a result, there is interest in augmenting the existing trail network on the islands with a network of transportation trails. By undertaking this Active Transportation Plan the CRD seeks to answer the following questions: Where do the gaps exist? How can these gaps be addressed? Who would be responsible for the development of this network? What kind of funding would be needed for this?

The current CRD role with respect to Active Transportation is limited to its mandate stemming from managing Regional Parks and trails on the islands, as well as managing community parks on the islands (via the SGI Parks and Recreation Commissions).

VISION FOR TRAILS IN THE SOUTHERN GULF ISLANDS AS IDENTIFIED IN THE GULF ISLANDS REGIONAL TRAILS PLAN BY THE CRD

The Gulf islands are an interconnected archipelago of living, working communities in the Salish Sea. Like a necklace jeweled together by unique destinations, the islands are a special place in every season. From wild coasts and beaches, pastoral farmlands, spectacular bluffs, and quaint villages to cool and shady forests, glacially striated and sandstone pocked rock formations, these islands provide priceless experiences for those who live there and for those who visit.

Trail systems on the islands are sustainable in design, respectful of adjacent neighbours, and provide recreation and alternative transportation opportunities for different types of users. Regional Trails connect island communities and facilitate access to key destinations. They provide primary routes to which other trails connect, creating a broader trail system on each island.

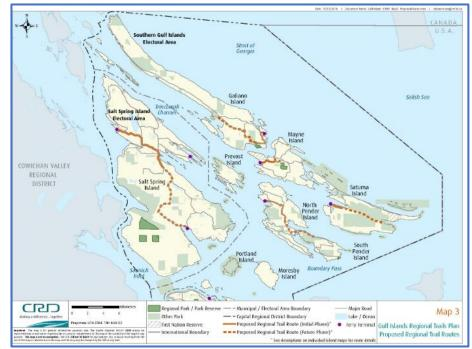
Trails are used as part of the daily routine of local people and attract visitors to experience naturally and culturally significant destinations on the islands. An array of visitor services and amenities are available on or along the trails to serve cyclists and backpackers, families, and individuals, and young and old alike.





As a part of this role, in 2018, the CRD approved the Gulf Islands Trails Regional Plan.

The Capital Regional District ("CRD") Regional Trails Plan for the Gulf Islands identifies a conceptual multi-modal spine trail on each of Galiano, Mayne, North and South Pender, Salt Spring, and Saturna Islands. "Each of the trail routes proposed in this plan will connect a main transportation hub, such as a ferry terminal, with key destinations on island; for example, a commercial hub or a regional, provincial or



national park" (5), and in total the five new regional trails will cover approximately 50kms and help to facilitate transportation and tourism goals in the SGI. This Plan builds on previous studies and policy planning work the CRD has completed in the SGI (Regional Trails Management Plan (2016) and The Regional Parks Strategic Plan 2012-2021).

The SGI Electoral Area does not have a local service established that can build on the regional spine trail. Without a formally established local transportation service, the CRD cannot fund or acquire tenure for active transportation connections that are locally desired beyond the broad, region wide objectives of the CRD Regional Trails Plan. As a result, it cannot apply for government grants on behalf of the SGI for local community priorities, nor use tax funding collected for other purposes, to fund the development of the proposed regional network. This is a gap since there is funding capacity for local recreational trails through the Parks and Recreation Commission on each island, but those trails do not necessarily meet transportation needs of linking destinations. Likewise, the CRD Regional Trails function can access other funding levels but





prioritization and funding for those trails is based on an assessment of the entire CRD and therefore the time horizon for building out all the individual SGI segments may be long and not at the priority level desired by island residents.

This lack of a transportation function for the SGI and potential solutions are being explored as part of the of larger Transportation Integration Plan. As mentioned previously, this Active Transportation Plan will link with the larger plan and provide a framework for regional and local trail development if a transportation function is approved. The CRD is committed to supporting the residents of the SGI in achieving their Active Transportation goals and this plan is a step in that direction by providing a framework for improvement and suggested priority order for trail network development as funding or organizational capacity becomes available.

3.2 Existing Conditions (and maps)

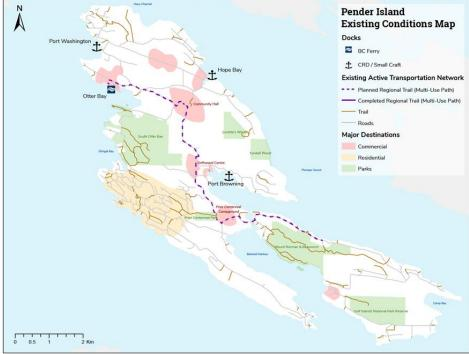
The trails on the SGI are a mix of local and regional trails as well as some larger "Trans-Canada" trails that are part of trails running across Canada (The Great Trail and the Salish Marine Trail). The existing trails are generally located within public lands, are maintained and managed by a variety of different trail organizations and are predominantly rural in nature. These trails are used primarily for hiking and walking and occasionally cycling as well. They tend to be more recreational in purpose and less oriented around fulfilling transportation connections. Most trails do not allow the use of bikes or electric bikes, and they start at trail heads that are not easily accessed from the ferry terminals or village centres of each island, except by vehicles.

There are few roadside trails or transportation trails on the islands. As a result, access to major destinations on the islands is via the roadway network. This is true of all four islands and is illustrated in the maps below. This also forces people walking or biking to share space with faster moving automobiles. Roads are hilly and curvy, speeds are high (between 50 and 80 km/h on main roads) and where they exist, shoulders, are very narrow. Roads are further constrained by drainage ditches and potholes. All this makes for a challenging environment for Active Transportation modes on all the islands.





3.2.1 North Pender Island map



3.2.2 Galiano Island map







3.2.3 Saturna Island map



3.2.4 Mayne Island map







3.3 Issues and Opportunities

Specific issues and opportunities for SGI's active transportation network are identified in the following section.

MAPPING

There is no single source of information about all the trails on the Southern Gulf Islands. Fragmented information is available from each of the trail organizations. This makes it difficult for users—including both residents and visitors—to get holistic trail information on the islands.

From a planning perspective as well, the lack of comprehensive information regarding the trails can be challenging. It is harder to determine gaps in the network and how policies and future plans align across each island or the region due to the multiple sources and lack of consolidation. Some individual island residents and trail volunteers may have substantial knowledge about the trail network's evolution and future plans, but this information may not be in place or format easily shared with others.

Trail infrastructure, for pedestrians and cyclists, is an important component of the visitor experience and residents' on-island transportation network. Providing trail information – locations, connections, trail etiquette – to both residents and visitors is an important component of any trails program.

A comprehensive approach to mapping existing trails and connectivity gaps that spans all the islands would provide a strong foundation on which to build a consistent program for trail development and policy planning.

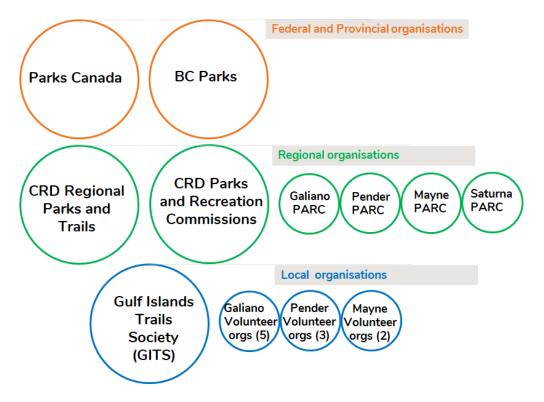
MULTIPLE ORGANIZATIONS

There are several groups on the islands working on local trail network improvements and extensions. The initiatives these groups undertake are important for visitors and residents alike and directly address community active transportation and tourism goals.





It is important that their efforts are aligned and are connected to BC Parks, Parks Canada and relevant CRD Regional and Local parks initiatives. Currently, however, coordination efforts between those organizations are limited. Each of the organizations has different mandates and priorities resulting in less-coordinated planning for the trails network on the islands.



As is illustrated above, in addition to the Provincial and Federal parks organization, the CRD has a regional parks service with some parks on the islands, as well as has local parks managed by Parks and Recreation Commissions (PARC) on each island. Local trail society organizations are focused on their specific islands and their mandates are generally focused on developing recreational trails. The more recently developed Gulf Islands Trail Society has evolved to try to provide a framework for coordinating between the local groups and provide shared access to resources, such as insurance.

Local trail infrastructure, connections, and network development are ongoing projects throughout the islands involving local trails, stewardship, and community groups.





Increased coordination amongst these groups can help secure additional funding for the planning, development, and upkeep of local trails, thereby building some resilience among the local trail organizations. This coordination could be as simple as a forum held once or twice per year involving the various governmental and local trail organizations to share information on upcoming priorities and projects.

EXISTING ROAD NETWORK

The road network on the islands falls under the jurisdiction of the Ministry of Transportation and Infrastructure (MoTI). These roads were built decades back and MoTI is responsible for their ongoing maintenance, which is undertaken through contract to a road maintenance provider whose region spans not just the larger collection of gulf islands but also southern Vancouver Island.

The current road network on the islands presents a major challenge to improved Active Transportation opportunities on the SGI. Some of the key issues heard during stakeholder outreach as well during public engagement are summarized below:

- Lack of wide shoulders, forcing people walking, biking and driving to share the road despite a large speed differential between user groups.
- In discussions with MoTI, it was noted that the current MoTI road standards were not associated with the road network on the islands, given that the network was built at a time when none existed.
- Hesitation on the part of MoTI to assign speed limits to the roads, given that they do not adhere to their current classification standards where a certain road category is assigned a certain speed.
- The roads are twisty, narrow and hilly due to the topography of the islands and have lots of blind corners, highlighting the safety issues mentioned previously.
- The island road networks fall lower on the list of priorities for maintenance, repair and replacement, due to the highways categorization system and the relatively lower population and lower vehicle volumes on the SGI compared with other places in B.C.
- When funding is available for maintenance, the issue of communicating with multiple jurisdictions, and aligning with their priorities also becomes challenging.





- Retrofitting the existing roadways to make them safer for pedestrians and cyclists, such as by widening the shoulders, also has unique challenges. Existing roads were not built in the middle of the Right of Ways, but instead may wander from side to side within them, meaning that property acquisition may be required to widen the space or the whole roadway must be shifted. The hilly nature of the islands and winter rainfall patterns also mean that water management through culverts, ditches, and the slope/nature of the roadway itself are key considerations that typically require more engineering. Water management and the higher existing speeds of the roadways also mean that roadside trails may require engineering and infrastructure treatments that appear over built or out of place in the rural and natural setting of the SGI. This can be challenging for both the advancement of projects and for building trust in the community.
- Where there is the possibility of constructing pathways as a (non-roadside) connection to and from major destinations on the islands, through Parks lands (Parks Canada or BC Parks) there is hesitation on the part of these organizations to disturb the ecological and cultural environment of these lands by building a transportation trail through them.
- When there is consensus to move forward in the above context—which is predicated on involvement and agreement with Indigenous communities— building on sensitive lands must also consider archeological assessments and ongoing archeological monitoring.
- In some other cases when a connection can be made across parks but trails must also cross intervening private lands between them, there can be reluctance among land owners to allow public use of their private property.
- If easements on private lands are possible, landowners may be hesitant to allow the trail segments on their properties to be published in maps, thereby making available information about the trail network discontinuous. Landowners are also concerned about liability brought on by formalizing access with an easement.





SAFETY

A direct outcome of the challenges presented by the road network on the islands is a pervasive perception of lack of safety on the roads. This sentiment is present across all four islands as well as all modes. Cyclists and pedestrians alike feel unsafe using the roads and motorists are concerned about accidents if the existing narrow Right-of Way is shared with other modes.

Vehicle speeds provide valuable context for active transportation planning. Speeds are a major factor in creating a pedestrian and bike friendly environment. Even though vehicle speed does not always cause crashes, it



Source: City of Edmonton

usually determines the severity of the outcomes of a crash. A small difference in speed can mean the difference between life and death, especially for pedestrians, motorcyclists, and cyclists as illustrated in the graphic.

FUNDING CHALLENGES

One of the other major challenges in the development of trails on the islands is funding. This includes the availability of grant funds to apply for as well as the ability to apply for it, when available.

While several different grant programs are available for improving Active Transportation infrastructure through different levels of government, local, provincial, and federal, most of these funds are distributed through a local government agency. In the case of unincorporated areas like the SGI Electoral Area, this would be through their regional district, in this case the CRD.

However, unlike municipalities which have more flexibility in shifting their budget and service priorities, regional districts must formally define services that they will be providing and funding, which is done through the creation of service establishment bylaws that are approved by the electorate that will be paying for and receiving the services.





The two existing service areas within the CRD which touch on walking and cycling have mandates that don't enable them to fill the specific function of local active transportation. CRD Regional Parks has a mandate to connect the entire region and so local SGI priorities are ranked and funded within the context of larger regional needs. Without establishing a transportation function for the SGI such as what was created for the Salt Spring Island Electoral Area, the CRD is unable to administer provincial and federal funding and implement active transportation programs. Without service authority, the CRD can also not direct grant funds to the different trail organizations on the islands, leaving the local organizations with the option of applying for competitive grants or seeking donations for the work their organizations do.

Issues with competitive grant funds that the volunteer organizations can apply for are:

- There is not enough funding available through these grants.
- Grants are not just limited in number but also in value, so a large infrastructure project is not possible with a single grant in most cases.
- There is high competition for these funds, not only between the organizations on the islands but also from other islands and rural areas seeking grant funding.

Furthermore, in many cases, volunteer organizations are not eligible to apply for grant funds unless they partner with a local government, and the local government would own any resulting infrastructure/stock. As SGI does not have a transportation service, the CRD cannot partner on these applications.

These are some of the issues that have been brought forward as part of discussions with the CRD, stakeholders, the Transportation Advisory Group for Active Transportation and public engagement through this project and the larger SGI Transportation Integration Plan project.

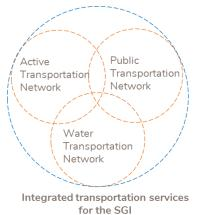
Among the opportunities, the single largest one is the potential for an integrated transportation network on the SGI. The Climate Emergency is motivating all levels of government to incentivise and fund planning and infrastructure projects supporting Active Transportation. An integrated transportation network positions the SGI to take advantage of these funding opportunities.





INTEGRATED TRANSPORTATION NETWORK

When thinking of the Active Transportation needs of the SGI as a region, the lack of integrated transportation is also a challenge. The waters between the islands, and distances between locations on some of the islands themselves, means that walking and cycling would ideally also be augmented by or at least offer coordination with landbased public transportation, as well as water transportation via BC Ferries and other passenger ferry services.



Building from past studies and community feedback, the CRD is undertaking a project to create an integrated transportation network on the SGI.

As discussed in the Funding section, above, as a Regional District, the CRD can facilitate outcomes on behalf of the community such as administrative coordination and access to funding from other levels of government for not only Active Transportation but the coordination between supporting modes that can make it more feasible.

Also, unlike non-profit societies, CRD can hold Licences of Occupation in the Provincial Road Right of Way that are needed for roadside trails. A transportation function would enable the CRD to provide this additional support to the Southern Gulf Islands. However, defining a scope for this service, the extent of involvement for the CRD in this function, and the funding needed to support are all steps that need to be completed before a service can be established. The Southern Gulf Islands Transportation Integration Plan is being completed simultaneously with this plan and is outlining outcomes from public engagement, associated costs of implementation and possible models for governing and funding a transportation service and an integrated network.

If the community supports a referendum to create this transportation function, then funds for Active Transportation could be allocated through it and other supporting modes could also be better coordinated and made more sustainable.





Making a difference...together



AVAILABLE FEDERAL FUNDING GRANTS FOR RURAL AREAS TO DEVELOP ACTIVE TRANSPORTATION NETWORKS

While a list of all possible funding sources has been provided in the later chapters of this report, it is important to highlight the commitment of all levels of government in supporting the development of Active Transportation infrastructure and networks especially in rural communities.

Being able to take advantage of all this funding is contingent on the CRD being able to establish a transportation function on the SGI, as has been previously mentioned.

TECHNOLOGICAL ADVANCES IN MOBILITY

Several innovations in the field of mobility are making it easier to adopt an active lifestyle. Electrification and e-bikes are one such advancement.

E-bikes are electric bicycles with an electric motor and functioning pedals that is limited to a top speed of 32 km/h without pedalling. The pedal assistance provided by an electric bike makes larger bicycles capable of carrying cargo and/or multiple passengers more appealing, making it ideal for school drop-offs and grocery runs on the SGI. Given the road network and associated grade differences, e-bikes could be ideally suited for the SGI context. Likewise, given the relatively older population of residents on the Southern Gulf Islands, e-bikes can make travel by bicycle more feasible across a broader range of ages and abilities.

Planning for charging areas at strategic locations on the islands as well as along the trail networks would support the use of e-bikes on the SGI. Currently, none of the recreation trails allow e-bikes, however, the transportation trails could be planned to accommodate them.



SERVICES

What do YOU think our transportation needs are? 6

HHHH

1 1 11, 11

Section 4 – Community Engagement and Mapping

and Key Destinations Map

HIH





4.0 COMMUNITY ENGAGEMENT AND MAPPING

Mapping is a key task of the Active Transportation Plan. As a result, this task was completed in two stages.

- The first stage was to compile and consolidate all of the trail information for the SGI. This included collecting documentation available through the various local trail organizations, CRD, BC Parks and Parks Canada, digitizing this analog trail information, and then recreating it all together in single GIS map formats.
- The second stage was to get feedback from stakeholders and the public and corroborate the information already digitized in the first step as well as address any gaps in this information.

While the engagement was primarily focused on mapping, a section also sought feedback on Active Transportation (and other modes). This section of the report summarises public feedback with respect to Active Transportation and mapping.

4.1 Public Engagement

The public engagement was conducted in tandem with that for the larger Transportation Integration Plan for the SGI which involved three rounds of public engagement. This report is focused on the outcomes of the Targeted Outreach and Round 1 public engagement as described below since they most critically informed the Active Transportation needs and potential priorities for the SGI. A second round of public engagement was also conducted which focussed on gathering public feedback regarding the potential creation of a CRD transportation function and the service establishment bylaw and referendum that would be required for it. Results of the larger Transportation Integration Plan engagement that relate to all modes of travel, as well as the results of the second round of public engagement can be found on the <u>CRD website</u>.





Outreach and engagement conducted with a specific Active Transportation focus included:

- **Targeted Outreach** that took place in Spring 2021 and involved virtual workshops with the Transit Advisory Groups (TAG), stakeholder outreach, and information provided to the community via the CRD website, posters, and a media release. This information was used in developing the maps and information that were then presented in the Round 1 public engagement.
- Round 1 engagement took place in late summer and early fall 2021. It included in-person community mapping as well as an online component that invited the public to provide feedback using the CRD's digital engagement platform, which included interactive mapping, quick polls, a survey, and an ideas forum. A mailout Frequent Asked Questions (FAQ) about the project was sent to every SGI mailbox to encourage people to fill out the survey.

The following focusses on the results of Round 1 engagement since it incorporated the feedback from the Targeted Outreach phase and most directly informed the priorities of the Active Transportation Plan. The full What We Heard report from Round 1 engagement is provided in Appendix B.

4.2 What We Did

Community mapping events were held at tables that were part of farmers markets and other community events during late August and early September. These involved staffed tables that presented the draft consolidated maps compiled from the existing CRD and trail society information and gathered public feedback on gaps and opportunities for better connecting each island's key destinations on foot, by bike, and with strollers and wheelchairs.





Round 1 online public engagement took
place from October 13 to November 14,
2021. It used a variety of engagement tools
available via the <u>CRD Get Involved website</u>,
including:

- An **Interactive Map** to gather suggestions for infrastructure improvements
- Quick Polls and a Survey to gather feedback on the system
- The **Ideas** tool to gather additional ideas
- Photos and background resources including past plans and studies



The survey and other online engagement tools were promoted using social media, posters, mail-out advertisements, and local advertising/paid media.

Related comments made via Facebook and email during the engagement period have also been reviewed and summarized here by the project team.

4.3 Interactive Mapping

The information gathered from the in-person community mapping events was used to add to and refine the maps that were then used for the larger round of on-line community mapping.

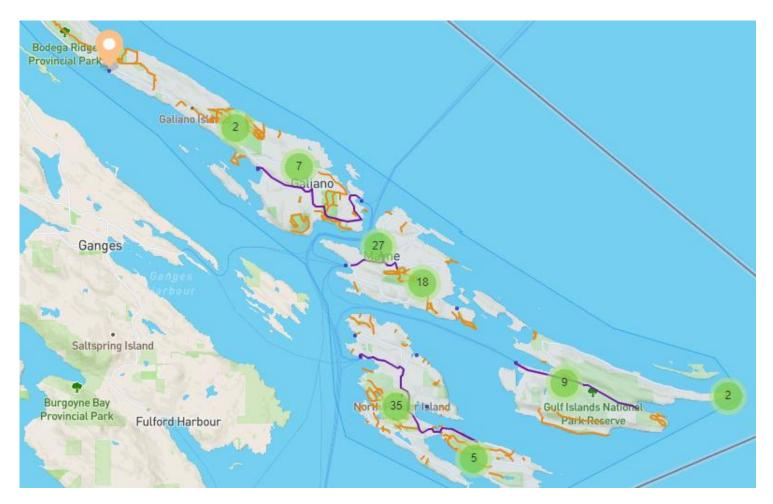
The Interactive Map on the engagement site gave people the opportunity to pinpoint locations across the Southern Gulf Islands where they frequently travel, as well as where they would like to see infrastructure improvements. They could also provide comments about why they think change is needed. A total of **106 pins** were added to the map. Among other topics, Active Transportation specific topics that participants could select from the following pin types:





- Key community destination to serve by an Active Transportation route
- Walking / rolling improvement (e.g., sidewalks, crosswalks, accessibility)
- Walking connection (e.g., trails, pathways)
- Cycling connections (e.g., bike lanes, shared paths)
- Road safety or vehicle speed concern / suggestion
- Bike parking / bike racks

Specific pin locations are not shown at this level as the map is zoomed out to show all the islands.







Based on the pins that were dropped, top ten pins related to connections and concerns are shown below.

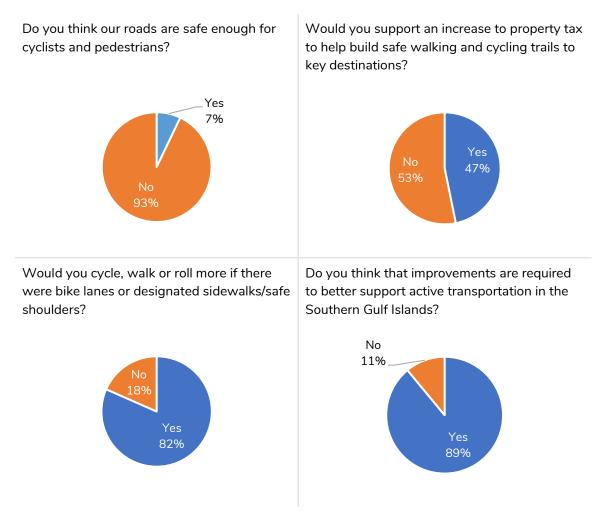
1.	Magic Lake Active Transportation Connections	North Pender
2.	Bedwell Harbour Road Walking/Rolling Improvements	North Pender
3.	Driftwood Centre Active Transportation Connections	North Pender
4.	Otter Bay Active Transportation Connection	North Pender
5.	Sturdies Bay Trail Extensions	Galiano
6 .	Sturdies Bay Trail Safety	Galiano
7.	Mackinnon Road Active and Public Transportation Connections	North Pender
8.	Brooks Point Active Transportation Extension	South Pender
9.	Thieves Bay Active Transportation Connection	North Pender
10.	General Safety Concerns	All





4.4 Survey Responses Specific to AT

Community members were able to indicate their support for various potential transportation improvements using the Quick Polls and Survey tools on the CRD engagement site. Questions specific to active transportation are shown below.



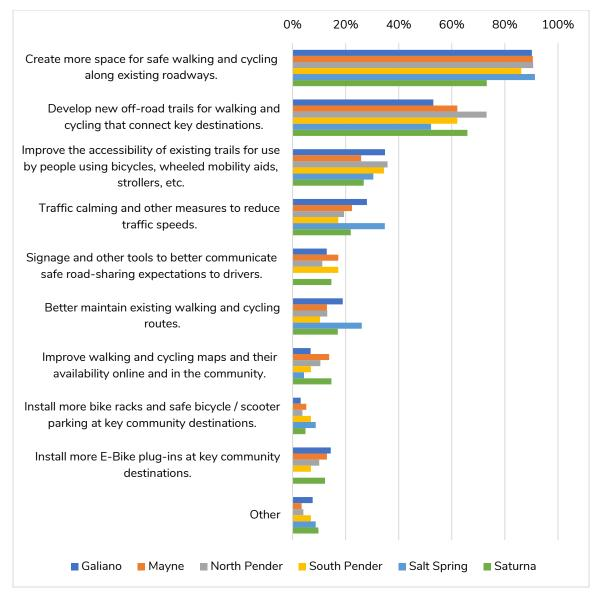
Based on the responses received, there is support for active transportation improvements on the islands, with a majority of respondents indicating that safety is an issue and that they would consider biking/walking more if there were safe pathways to do so.





This safety concern is also reflected in the prioritization of Active Transportation Improvements (shown below), with the top three being:

- 1. Creating more space for safe walking and cycling
- 2. Developing new off-road trails for walking and cycling that also connect key destinations
- 3. Improving the accessibility of existing trails for multiple users and modes







4.5 Ideas Tool

Visitors to the engagement site were able to submit their ideas for improving active, public, and water transportation. **91 contributions** were made in total across all three modes. The Active Transportation comments were largely focused on implementing bike lanes, including safe bike routes to school. There was also a suggestion to provide incentives for landowners to allow public pathways on their properties.

4.6 Mapping

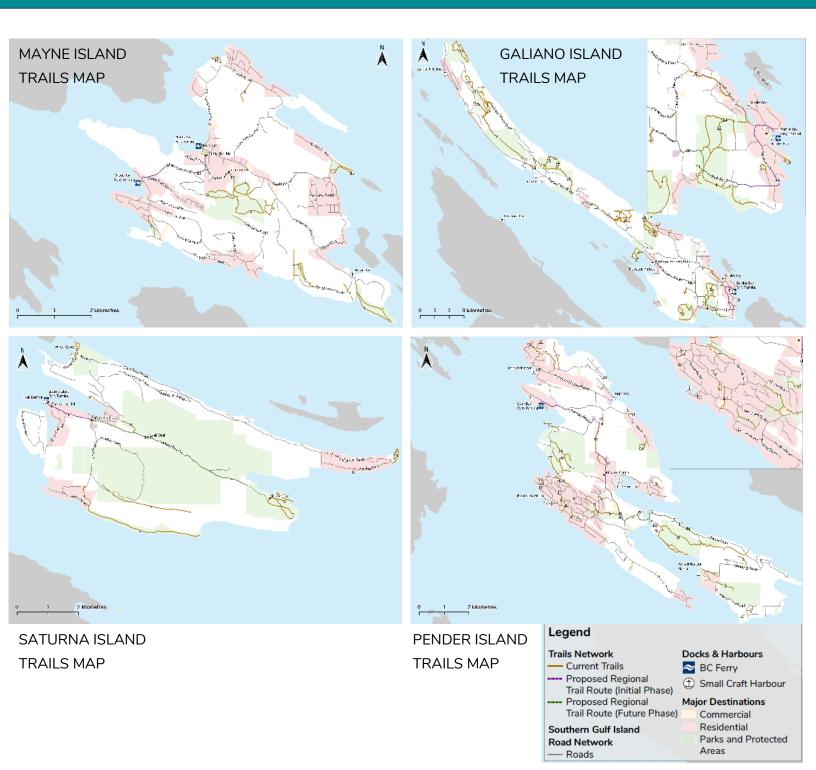
A key deliverable of this project was the development of trail maps for each of the islands. As part of the engagement described above and the community mapping exercises on each of the islands, the following trail maps have been developed. The work started using available existing materials in the form of maps, brochures or any kind of published material about trail locations as well as through feedback received from the community.

These maps record all the existing trails on the islands, including beach access trails and the planned regional trails. Major roads and parks on the islands are included for context to enable easy orientation. The maps also identify major commercial and residential areas and major transportation access points such ferry terminals and harbours. It is to be noted here that available GIS information regarding residential zoned areas is not very detailed and thus a comparison with Google maps was also done to ensure that existing (and more recent) residential and commercial developments are shown. I It is possible that some residential areas that are newer are not captured on these maps, however, the trails are all reflected on the maps.

It is anticipated that the information contained in the map layers as well as the map database will support transportation planning work on the islands as well as coordination across multiple organizations and functions (trail and planning organizations, tourism and economic development groups on the islands, etc.). **Appendix A** has larger versions of these maps with updated lists of the trails on each island.











5.0 ACTIVE TRANSPORTATION GAP ANALYSIS

In addition to using feedback from engagement to inform issues, opportunities and priorities for Active Transportation, the project team conducted a gap analysis and a connectivity assessment.

5.1 Gap Analysis

The gap analysis on the existing trail network was conducted using Strava information available for the islands. This was a very high-level analysis conducted for all four islands.

Generally speaking, the results of the analysis indicate that strongest desire lines for people walking, jogging, and biking are on the roadway network. In addition, there are desire lines on trails through parks and First Nations lands on each of the islands. Some of these desire lines are on informal trails with no designation. What is Strava?

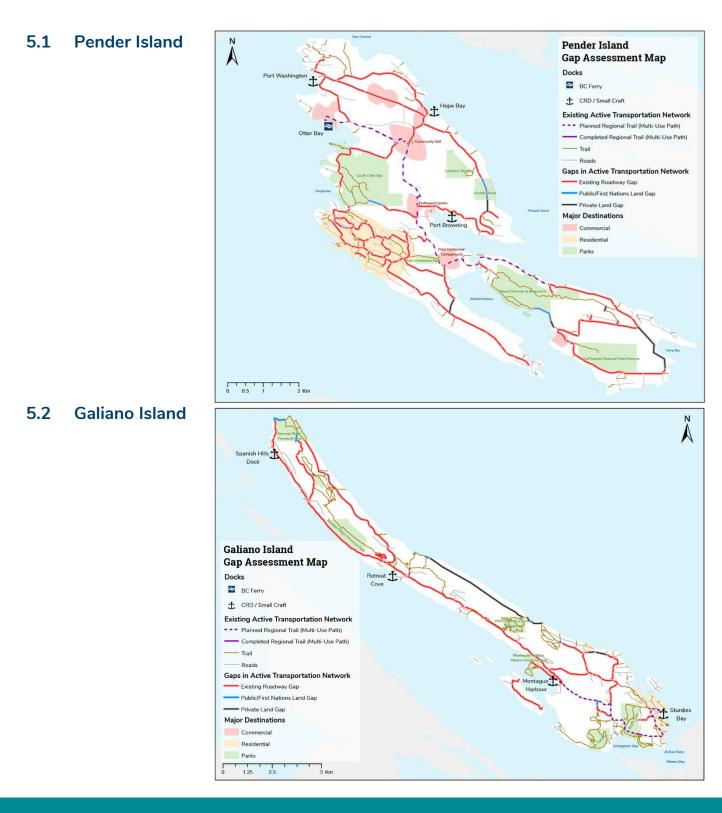
Strava is a mobile app tracking human exercise with GPS data and mostly used for cycling and running. This information is useful for understanding travel mode utilization, which corridors are preferred and perceived as safer or more convenient for users, and overall desire lines.

The maps below, one for each island, identify where people are using Active modes most on the islands. These represent both,

walking and cycling activity and are not weighted towards one or the other mode. This information is provided as an initial assessment only. Further analysis by mode, time of day and frequency of use, condition of corridor etc., will need to be conducted to support future planning for Active Transportation corridors, this was not part of the scope of this Plan. The maps identify corridors that are adjacent to the roadway but also identify where there is activity on First Nations land or private property (the legend shows the different designations). A review of the maps indicates largely north-south travel patterns on Galiano Island, but for the other three islands, there is much more cross island travel in all directions. Some of the gaps also coincide with the connectivity desires discussed in Section 7 of this Plan.











5.3 Saturna Island

•

.



5.4 Mayne Island





Section 6 – Best Practices in Rural Active Transportation





6.0 BEST PRACTICES IN RURAL ACTIVE TRANSPORTATION

The project team reviewed the BC Active Transportation guide and Federal Highway Administration publications for small towns and rural networks to develop a compilation of best practices applicable to Active Transportation facilities in rural areas. The following design guidance is just a short summary of the information collected over the course of this project. This information is provided with the hope that some or all of it can be used as a resource by local trail organizations or by the CRD and MoTI while developing transportation trails on the islands.

6.1 Active Transportation Design Guidelines

Shared Use Path - A shared use path provides a travel area separate from motorized traffic for bicyclists, pedestrians, skaters, wheelchair users, joggers, and other users. Shared use paths can provide a low-stress experience for a variety of users using the network for transportation or recreation. It is typically separated from the roadway.

- The geometric design of shared use paths should support the speed and volume of expected user types.
- 3.0 m width is recommended
- A 0.6 m shoulder is recommended on each side of the path, kept clear of vertical elements or obstructions.
- Mixed condition (when modes are mixing) default in many rural and suburban areas and are acceptable when vehicle speeds and volumes are low. Generally recommended when motor vehicle speeds of 30km/hr
- Dedicated facility Shoulder 2.4m min
- Physical separation 1.8m min sidewalk
- Pavement marking separation 1.8m min shoulder
- Off-street pathway MUP 3.0m





Off-Street Footpaths

Where a roadway is not wide enough to have a shared use path, one inexpensive option is to install a Footpath. Footpaths are unpaved pathways that are inaccessible for certain user groups, including bikes, skateboarders and in-line skaters. They may also be more difficult to navigate for people using mobility devices. Unpaved pathways are typically not maintained during the winter.

- Footpaths should be formed using firm materials that offer adequate stability.
- Crushed aggregate and stabilized earth are two materials that may be considered. Additionally, in some circumstances, wood chip trails may be appropriate, although these are appropriate mostly for people walking and jogging.



- Proper subsoil preparation when constructing an unpaved pathway can help reduce the future maintenance needs.
- When a footpath crosses a paved roadway, it is recommended that the trail approach be paved for 4 meters from the edge of road on either side. Paving this segment of the pathway helps to prevent loose trail surface materials from accumulating on the roadway.

Accessible Shoulders

Accessible shoulders provide sufficient space adjacent to a roadway for single file bicycle traffic and allows for safe bicycle passing movements.

• The absolute minimum shoulder width is 1.2 meters based on the horizontal operating envelope of a person cycling.





- Accessible shoulders are not a desired facility if posted speeds are greater than 50 km/h.
- Accessible shoulders on roadways posted above 50 km/h, increase the minimum shoulder width to 2.5m
- Accessible shoulders should be free of obstructions.
- Accessible shoulders are delineated by a solid white longitudinal line along the side of the travelled lane. The width of this stripe should be 200mm or 8 inches to and be retroflective to increase its visibility. Raised pavement markings should be avoided.
- Accessible shoulders can be further enhanced by placing bicycle and pedestrian stencils and warning signage periodically.

Advisory Lanes

Advisory lanes are a relatively new facility type in British Columbia but is one that can make use of narrower roads to give people cycling, and walking, dedicated space to operate while people driving share a single vehicle travel lane that accommodates bidirectional traffic. The signage and pavement markings that accompany this facility type allow people driving to pass each other and enter the advisory bike lane when it is safe to do so, yielding to people walking or biking within the advisory lane. Advisory lanes are applicable where the line of sight is clear, the roadway is relatively straight, flat, and traffic volumes are between 2,500 and 5,000 vehicles per day with posted speeds of 40 km/h.

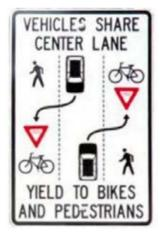
Since there may be few places on SGI where this is feasible this treatment could be used on select straightaways in combination with the accessible shoulders.





Other info from BC AT Guide on Advisory Lanes:

- Requires little right-of-way and can be used on narrow roads that cannot accommodate a dedicated bicycle lane, opening the possibility for adding bicycle facilities to more roads
- People cycling have a dedicated (but not exclusive) area where they have priority
- Increases predictability of bicycle positioning on the road.
- Can serve as an interim solution until fully dedicated bicycle facilities are built.

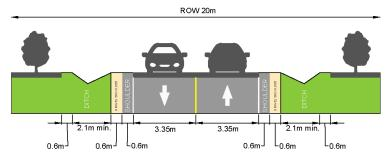


- Optional to color the advisory bike lanes so that they contrast better
- Option to call these Advisory Shoulders if sidewalks or footpaths do not exist

6.2 Potential Roadway Cross-Sections

Some initial concepts for retrofitting the existing SGI road network were developed to address the strong desire to provide more space for people walking and biking along roadways across SGI. The following cross-sections are designed to work within the constraints of SGI's current road network. Each corridor will require further analysis during the design phase; however, these cross-sections should serve as a starting point for any roadway design.

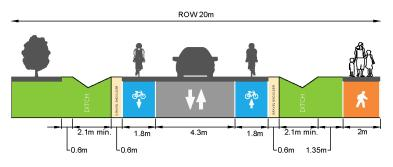
6.2.1 Main Rural Road



Existing Main Rural Road

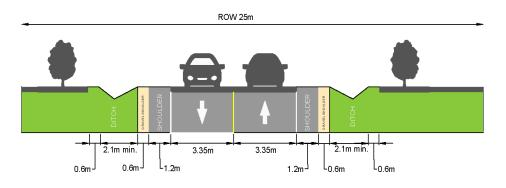




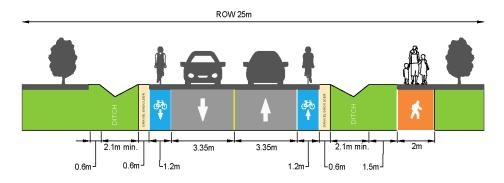


Proposed Advisory Lanes with Off-Street Footpath

6.2.2 Major Rural Road



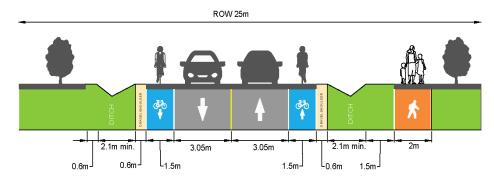
Existing Major Rural Road



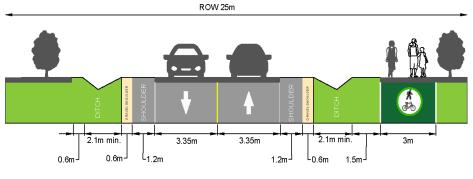
Proposed Accessible Shoulder & Footpath





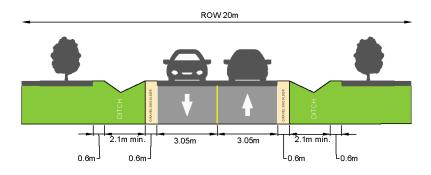


Proposed Narrowed Travel Lanes & Accessible Shoulder & Footpath



Proposed Multi-Use Pathway

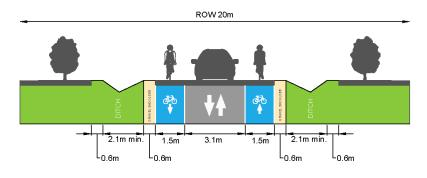




Existing Minor Rural Road

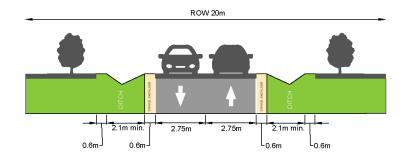




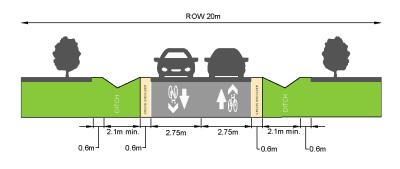




6.2.4 Residential / Local Road



Existing Residential / Local Rural Road









6.2 Road Standards

The SGI Road network is not in compliance with current road standards defined by the MoTI. These roads were constructed at a time when these standards did not exist. Road standards defined by the Islands Trust are described below, these minimum dimensions could be applicable in planning work for SGI roadside transportation trails.

Islands Trust Nomenclature	R/W Width	Design Speed	Cleared Width	Driving Lanes	Constructed (Top) Width	Surfaced Shoulder Standard	Gravel Shoulder	Cycle Lanes
Residential		*.						
Rural/Local	20m(66')	50km/hr	13.9m(45.6')	5.5m(18.0')	6.7m(22')	not required	0.6m	No lanes
Minor Rural	20m(66')	50km/hr	14.5m(47.6')	6.1m(20')	7.3m(24')	not required	0.6m	2 lanes *
Main Rural	20m(66')	60 km/hr	15.6m(51.1')	6.7m(22') 7.3m(24') crest/curve	9.1m(29.8') or 9.7m crest/curve	0.6m/lane	0.6m	2 lanes **
Major Rural	25m/80'	80km/hr	18.1m(59.4')	6.7m(22') 7.3m(24') crest/curve	10.3m(34.8') or 10.9m crest/curve	1.2m/lane (3.9')	0.6m	2 lanes

ISLAND ROAD STANDARDS

Source: MoTI : Road Standards, Classification and MoTI Consultative Process in the Islands Trust Area 1992



Section 7 – Active Transportation Priorities





7.0 ACTIVE TRANSPORTATION PRIORITIES

Based on feedback from engagement, the gap analysis, and issues and opportunities review, four themes of priorities emerged to guide Active Transportation related improvements on the SGI in the near term. These five themes broadly align with the Active Transportation objectives identified in the policy documents of the islands discussed in Section 4 of this report and include:

- 1. Coordination
- 2. Funding
- 3. Safety and Accessibility
- 4. Improved Connectivity
- 5. Convenience and Comfort

The five themes are described in detail on the following pages and include a series of strategies and recommended actions on which to follow through.

7.1 Coordination



Defined as "cooperative effort resulting in an effective relationship and outcomes," coordination is important in several areas related to transportation on the SGI in general but is especially significant for the development of the Active Transportation network on the islands. Several suggested priorities are presented under this theme.





Coordination with a CRD Integrated Transportation Function

A key barrier to improving transportation in the Southern Gulf Islands is the lack of sustainable and predictable funding for the local transportation organizations who help make it happen.

Establishing a formal Regional District transportation function in the SGI could help fund and support community transportation organizations and initiatives in the Southern Gulf Islands, similar to what already exists for the Salt Spring Island Electoral Area.

Without establishing a formal SGI transportation function, the CRD <u>does not</u> have the authority to provide sustainable transportation funding to local operators in the SGI or secure grants from other sources to support local transportation projects, and nor can it use funding from other budget areas to do so.

Similar to Salt Spring, a transportation function would be guided by a Southern Gulf Islands Transportation Commission made up of island representatives to more directly guide local priorities. The transportation function would focus on means of travel other than the private vehicle, including walking, cycling, public transportation, car sharing, Car Stops, and inter-island connection via passenger-only water taxis, where feasible.

If approved by SGI residents, such a transportation function could potentially:

- Fund grants to local trail societies to help them more easily plan for and build walking and cycling routes connecting key community destinations.
- **Provide stable funding to island community bus societies** to help them continue operations, provide service across more times of the year, and be able to financially support a larger share of their drivers.
- Create the coordinating tools that support multiple types of travel, such as a website showing travel options across the SGI, as well as online trip booking software to support on-demand community bus services and available private water taxi trips.





- Provide the CRD sponsorship and staff support needed to access even more funding for projects in the SGI through provincial and federal programs, such as funding for walking and cycling routes and to offset the cost of transit vans.
- Provide other CRD support as needed to help local organizations make transportation happen, such as developing partnerships, holding the Licences of Occupation required to develop roadside trails, maintaining insurance, and leasing or owning land and vehicles if required and a local organization is not able to do so.

Establishing a formal Regional District transportation service for the Southern Gulf Islands Electoral Area would require CRD Board approval of a service establishment bylaw and bringing it forward for referendum, which could be timed to take place as part of the October 2022 municipal elections.

The larger Southern Gulf Islands Transportation Integration Plan provides more context and background on the possibility of establishing a formal CRD transportation function for the SGI. Such a function would enhance the ability to pursue the other coordination priorities listed here. However, the other priorities shown here have also been designed in such a way that they could be considered without such a function in place but will need to be community-driven and supported by volunteers from the community.

Coordination with the MoTI

All the policy plans of the islands underscore the importance of working with MoTI to address safety concerns related to the road network. Salt Spring Island has succeeded in signing an agreement with MoTI that outlines what types of infrastructure can be built in their ROW and to what standards they should be built. This agreement is the result of several years of discussions and coordination between local groups, MoTI and the Salt Spring Island Transportation Commission.

For the SGI, coordination with MoTI and its contracted maintenance provider could follow a few different trajectories, all leading to a single goal, that of improved safety on the islands and coordinated road improvement efforts.





Ideally this coordination would be led by a CRD SGI Transportation Service on behalf of all the islands (see box on previous two pages). In the absence of a service currently, **GITS** could potentially take on this coordination role specific to Active Transportation issues, if MoTI were agreeable to this as well. Some of the ways of improving and maintaining sustained coordination and communication are to:

- Conduct quarterly coordination meetings to discuss new projects (road network and trail improvement) to determine ways of working together.
- Develop an annual action plan for local trail organizations and MoTI based on discussions at these quarterly meetings.
- Developing an agreement that clearly outlines roles and responsibilities of each organization, allowed uses in MoTI ROW, restrictions associated with this and standards to adhere to while building in or adjacent to MoTI ROW.
- If a transportation service is formed, it would be important to clarify the role of the service in coordinating with MoTI on behalf of the local trail organizations.

These initial activities will go a long way in not only improving the relationship between MoTI and the local trail organizations, but also in increasing the sense of safety in the community.

Updated Mapping

An important element of coordination is information sharing and working towards common goals from a shared base. Mapping is one such element. One of the main deliverables from this project has been to produce a set of maps that identifies all the trails on the islands irrespective of jurisdiction or organization responsible. This consolidated set of maps creates a foundation that can be updated and maintained going forward.

These updated maps can be used to:

- Update trail network information for residents and visitors alike.
- Promote use of non-vehicular modes of travel for visitors.
- Improve wayfinding on all four islands.





• Create a database of all existing trails and the organization responsible for them, keep maintenance records, and track when inspections due, etc. This database can then be shared between organizations and updated on an annual basis.

Annual Trail Network Coordination Event

As mentioned previously there are multiple organizations working on issues related to the development of trails and pathways within the SGI, each with differing mandates, jurisdictions, and priorities. While it can be harder to align timelines across multiple governmental and non-governmental organizations, the project team heard from many of the groups interviewed for this project that they tend to focus trail construction and maintenance activity in the spring of every year, using slower times in the fall to prepare and plan for this busy spring season of construction, and maintenance.

Organizing an annual forum or workshop in the fall to bring these organizations together would enable them to discuss upcoming projects with the objective of defining common goals, maximizing coordination, and sharing resources and information where possible. Potentially a second meeting just prior to the spring construction season could also be beneficial.

Ideally such a meeting would involve not only CRD SGI Electoral Area and Regional Trails staff, Parks and Recreation Commission representation and the various local trail societies, but also Parks Canada and BC Parks staff and potentially also local Ministry of Transportation and Infrastructure and their maintenance provider staff. While roles and partnerships to conduct such a meeting would need to be defined, suggested involvement could including the **CRD** helping to convene an annual meeting potentially in partnership with the **Gulf Islands Trails Society (GITS)** which could also be the organizing body for this event, given its regional scope across all islands.

While there may be differences in priorities between the groups, continuing to build the communication channels between the various organizations can lead to small coordination gains initially, and perhaps even economies of scale if, for instance, coordination enables the bulk purchase or barging of construction materials needed for the upcoming season.





Topic areas that could be the focus of the forum(s) include:

- Sharing resources and expertise when it comes to building and maintaining trails on the islands
- Sharing priorities for the upcoming construction season and determining if support and coordination is needed in any areas
- Exploring the possibility of bulk ordering materials for the upcoming construction season
- Identifying and addressing gaps in the trail network
- Creating updated, comprehensive and coordinated trail information site/database for the islands, using the updated trail maps from this Plan.

7.2 Funding



There are several grant funding opportunities available currently that can be used for some of the priorities discussed in this document. An overview of Active Transportation funding opportunities at the time of this Plan's writing. Grant programs are continually changing but in general funding available for pedestrian and cycling infrastructure has

been increasing over the last decade at the provincial and federal levels, as have programs with a focus on smaller or more rural communities. In most cases some matching funding is required but this varies with each program.

CARIP

The Climate Action Revenue Incentive Program (CARIP) is a conditional grant program that provides funding to local governments that have signed the B.C. Climate Action Charter equal to 100 percent of the carbon taxes they pay directly to support local government operations. The program encourages investment in climate action. The CARIP allows municipalities to spend monies on a variety of programs / infrastructure including active transportation. In order to apply for this fund, the CRD's SGI Electoral Area would require a transportation function as the CRD would need to be the sponsoring local government. At the time of writing this report, there was some flux in the availability of this funding source and confirmation of an upcoming round of funding would be required.





B.C. Active Transportation Infrastructure Grant Program

The B.C. Active Transportation Infrastructure Grants Program¹ offers two grant options for Indigenous governments and local governments, including municipalities, regional districts, and Islands Trust. Specifically, the Active Transportation Infrastructure Grant allows eligible governments to apply for a maximum of two grants if they satisfy the following criteria:

- Previously funded active transportation projects (formerly BikeBC) awarded before 2020/2021 are complete by the time of the application submission.
- Project is part of an active transportation network plan or equivalent.
- Project can begin construction once provincial funding has been announced.
- Projects will be completed by March 2023 (projects under \$1 million) or by March 2024 (projects over \$1 million).
- Projects are open to the public.

Based on the criteria above, the Southern Gulf Islands could apply to the grant program either via the CRD (if a Transportation Function was initiated) or via the Islands Trust to receive funds to help towards implementing some of the priority connections noted here. The province cost-shares to a maximum of \$500,000 per project and the local government applicant would be eligible for 60% of the provincial funding.

ICBC

ICBC provides funding for road improvements including pedestrian and cycling infrastructure to help to reduce crashes, improve safety, and reduce claims costs to ICBC. Funding is available through the following programs:

- ICBC's Road Improvement Program.
- Speed Watch Program (through the Community Policing Centres).
- Speed and Intersection Safety Program.
- Counter Attack Program.
- Operation Red Nose Program.
- Road Sense Speaker Program for Schools.





National Active Transportation Fund

The Active Transportation Fund (ATF)² is a national, merit-based contribution program intended to support projects that improve active transportation infrastructure across Canada. Announced in March 2021, the Fund will make available \$400 million over five years to help build new and expanded networks of pathways, bike lanes, trails and pedestrian bridges, as well as support Active Transportation planning and stakeholder engagement activities.

Contributions are available for capital projects that build new or enhance existing active transportation infrastructure, or which provide ancillary features and facilities that promote active transportation or enhance user safety and security. The maximum program contribution rate from Canada is 60% for municipal projects. In order to apply for this fund, the CRD's SGI Electoral Area would require a transportation function as the CRD would need to be the sponsoring local government as well as the remaining 40% funding.

Green Municipal Funds

The Green Municipal Fund (GMF) is a program administered by the Federation of Canadian Municipalities intended to help Canadian communities expand their sustainability initiatives. Since 2000, the GMF has deployed \$900M in financing to 1,250+ sustainability initiatives and a further \$1 billion has been committed to the fund through the Federal 2019 budget.

The specific GMF initiative that is relevant to the SGI is the "Capital Project Transportation Networks Commuting Options," which is a combined loan and grant funding program for capital projects that reduce pollution by improving transportation systems and networks. This program covers a number of topics including bike paths, walking and cycling networks that promote accessibility and safety, and evaluation of active transportation infrastructure, among others. In order to apply for this fund, the CRD's SGI Electoral Area would require a transportation function as the CRD would need to be the sponsoring local government.

² More information about the Active Transportation Fund is available online at: <u>https://www.infrastructure.gc.ca/trans/active-actif-eng.html</u>





7.2 Safety and Accessibility



As mentioned in the Engagement section of this report, road safety is a major concern on all the Gulf Islands. While the first step to addressing safety concerns is increased coordination with MoTI, some additional actions that can be taken to improve the the sense of safety on the islands are:

- Safety Initiatives. Other jurisdictions have found it helpful to undertake a safety audit of major roadways. If there is improved capacity around Active Transportation coordination on the islands and identified roles for it, it may be useful to conduct such a program for the SGI. Under such a program, a safety audit would be completed for all major roadways on the island.
- Education and awareness programs around speed reduction limitations and challenges and identifying and implementing some basic traffic calming measures especially near the village centres, ferry terminals, school yards etc.
- Agreement on the coordination possible about roadside trails, identification of locations where such trails are safe, from an MoTI perspective and useful for connectivity from a local perspective.

Example Initiative: Road Safety Audit

A Safety Audit should clearly classify island roads based on usage levels and safety issues: speed, visibility, conflict, pavement condition etc. Creating a scoring system which enables the roads to be scored as "least safe" to "most safe" will help develop a priority ranking of the road network and the resulting mitigation measures. Once a prioritized list of roadways is developed and there is consensus among the different organizations and the public, it is important to use this list to guide next steps, apply for grant funding and report out on successful completion of small and big projects. This keeps the community informed of progress and maintains community involvement in the process.

- Finalize design standards or typologies for sharing current roads with cyclists and pedestrians, that are applicable to the rural context of the SGI. Some initial concepts were developed by the WATT team for the SGI in Section 6. These are some ideas that address road sharing within the constraints of the road network on the SGI today, namely:
 - o Lack of specific standards for the road widths and speeds
 - Limited funding
 - Narrow Rights of Way
 - o Narrow shoulders





7.3 Improved Connectivity



While the focus of most of the trail organizations on the SGI is the development of recreational trails on the islands for the enjoyment of residents as well as visitors, developing transportation trails to improve the connectivity on islands is important from a number of perspectives:

- Improving health, to enable an active lifestyle
- Increasing mode share of transportation by means other than by private automobile by better accommodating travel using alternate modes
- Improving independence of traditionally more dependent populations like youth and older seniors, allowing them to walk or cycle to schools, grocery stores, community centres, ferry terminals, without depending on others for their transportation needs

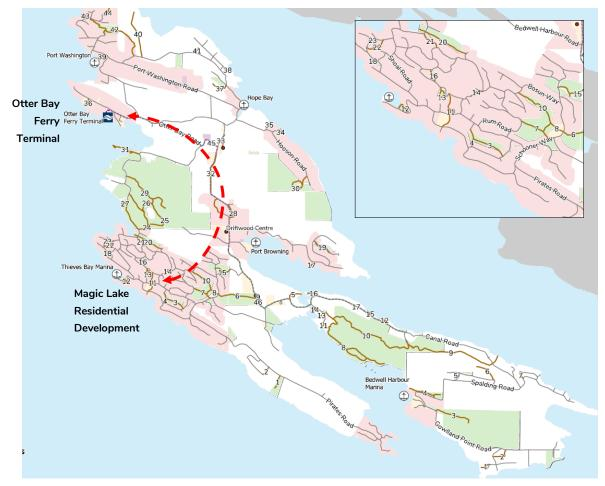
On almost all the Gulf Islands, the major origins and destinations are well connected by the road network but using alternate modes to access these destinations can be challenging and, in some cases, impossible. In most of the cases, linkages for walking and cycling do not exist and if they do, there are gaps that make these connections challenging to use.

Some examples of current key connectivity gaps and potential priorities for improvement are described on the following pages.





North Pender Island



On Pender Island, the Magic Lake area (shown in pink and labeled) is the most populated residential area. There is currently no transportation trail connecting Magic Lake to the BC Ferries terminal at Otter Bay or the core shopping area at Driftwood Centre which is enroute to Otter Bay. If a direct active transportation connection existed, this would enable people to bike to the ferry terminal and walk on to the ferry. This would save them money, encourage them to be active by biking to the ferry terminal and help alleviate the congestion at the ferry terminal and free up parking adjacent to the terminal. Other potential desired alternate connections are discussed below.





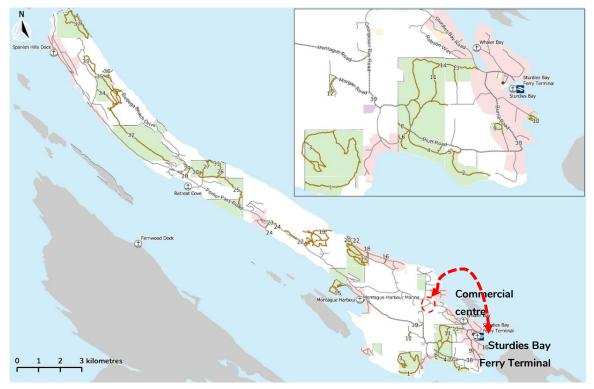
N Pender Island – Potential Active Transportation Connection Priorities

Priority	Local/ Regional	Connection from	Connection to	Routing	Next steps/Comment	Status
1	Regional	Otter Bay Ferry terminal	Community Centre	Via Otter Bay Rd	Assess costs and feasibility of an alternate travel corridor	Planned
2	Local	Magic Lake Community	Ferry Terminal	Via South Otter Bay Rd (roadside) or Lively peak trail to Bedwell Harbour trail to connect to regional trail at Driftwood Centre	Assess costs and feasibility of an alternate travel corridor	Concept
3	Local	Community Hall	Driftwood Community Center	Complete existing community trail (incomplete due to private properties)	Assess costs and feasibility of completing trail	Concept
4	Local	Magic Lake Community	Medicine Bay	Internal trail (actual routing to be decided)	Develop feasible options	Concept





Galiano Island



On Galiano Island, the Sturdies Bay Trail does connect the Sturdies Bay Ferry Terminal to the Commercial Hub of the island (groceries, pub etc.) and the ferry terminal but it is a narrow trail through the forest with bumpy tree roots and steep sections that are not suitable for bicycles or people using other wheeled devices (strollers, wheelchairs, buggies, etc.)

If a more accessible direct connection existed, this would enable people to more easily walk or bike to the commercial hub from neighbouring residential development, as well encourage visitors to arrive at the ferry terminal using non-vehicular modes. Other potential desired alternate connections are discussed below.





Galiano Island – Potential Active Transportation Connection Priorities

Priority	Local/ Regional	Connection from	Connection to	Routing	Next steps/Comment	Status
1	Local	Sturdies Bay Ferry Terminal	Commercial hub (few local stores/pub/restaura nts) at the intersection of Porlier Pass Drive and Sturdies Bay Road	Ferry terminal to intersection of Sturdies Bay Rd and Porlier Pass Drive (this is specifically the addition of a bike trail to the existing trail and any connection needed to existing trail) Trail also passes Galiano Community School, Daycare, Library, and Fitness Centre	Assessment to determine best approach to building the bike trail (addition to existing or a whole new trail).	Concept
2	Local	Commercial complex (few local stores/ pub/restaurants)	Community Housing (seniors and affordable)	Commercial complex to Housing complex (this could be an addition to trail above or a separate connection between Housing and Commercial complex)	Assessment on whether this would be a continuation of trail above or done separately.	Concept
3	Regional	Sturdies Bay Ferry Terminal	Montague Harbour	Via Burril Rd/Bluff Rd/Georgeson Rd/Montague Harbour Rd	Planned already, CRD to determine next steps.	Planned
4	Local	Georgiaview Road	Porlier Pass Rd/Sturdies Bay Trail	Via Georgiaview Rd (Roadside trail or internal trail (possibly parkland)	Connecting dense residential in the Sticks Allison neighbourhood to Commercial at the intersection of Porlier Pass Road/Sturdies Bay Rd.	Concept
5	Local	Sticks Allison neighbourhood	Commercial destinations at the north end of the Island, will form another north- south connection on the island	East Side Haul Road	Runs almost parallel to Porlier Pass Drive, could be a non-motorised (except for emergency vehicles) AT facility for both recreation and transportation use.	Concept
6	Local	Commercial hub or community housing	Montague Harbour/Montague Campground	Georgeson Road to Montague Harbour Road to campground	This would be an additional connection to the campground, but via the commercial areas of Galiano Island. Next step feasibility study.	Concept





Saturna Island



On Saturna Island, there is currently no transportation trail connecting Lyall Harbour to the Commercial Hub of the island (groceries, pub etc.)

A regional multi-use transportation trail is planned to address this gap in connectivity. Other potential desired alternate connections are discussed below.

Saturna Island – Potential Active Transportation Connection Priorities

Priority	Local/ Regional	Connection from	Connection to	Routing	Next steps/Comment	Status
1	Regional	Lyall Harbour	Narvaez Bay Campground	Via E Point Rd/Narvaez Bay Rd	Assess costs and feasibility of an alternate travel corridor	Planned
2	Local	General Store	Valley	Via E Point Rd/Money	Assess costs and feasibility of an alternate travel corridor	Concept
3	Local	General Store	E Point Rd (top of Missing Link)	Via E Point Rd/Bonny Bank Rd or Internal trail	Assess costs and feasibility of an alternate travel corridor	Concept





Mayne Island



On Mayne Island, if a transportation trail could connect the residential on the southwest side of the island to the Village Bay Ferry Terminal, this would allow alternate access to the terminal. There is currently an existing road connection between the two (Village Bay Road).

Based on a connectivity analysis and the feedback received during engagement, these are some of the top priorities for transportation trail connections on each of the islands. Other potential alternate connections are discussed below.

Mayne Island – Potential Active Transportation Connection Priorities

Priorit y	Local/ Regiona I	Connection from	Connection to	Routing	Next steps/Comment	Status
1	Regional	Miner's Bay	Village Bay	Village Bay Road	Assess costs and feasibility of an alternate travel corridor	Planned
2	Local	Miner's Bay	Bennett Bay	Fernhill Rd (existing infrastructure is wide and allows sharing with pedestrian and bicyclists) requires safety mitigation measures (traffic calming, signage) that make the existing path safe	Assess traffic calming measures needed in this corridor	Concept





3	Local	Miner's Bay	Bennett Bay	An alternative (less busy) option is to connect the two via Wilkes Road/Bell Bay Road/Campbell Bay Road	Assess costs and feasibility of an alternate travel corridor	Concept
4	Local	Mariner's Way (Dinner Bay)	Ferry Terminal	Via Dalton Dr to Mariner's Way (roadside trail) or Internal trail through parkland/private property easements (if possible)	Assess costs and feasibility of an alternate travel corridor	Concept
5	Local	Bennett Bay Rd	Mayne Island School	Via Deacon Rd/Bell Bay/Wilkes Rd	Assess costs and feasibility of an alternate travel corridor	Concept

Implementing these connections will enable children to walk or bike to school, seniors from the seniors housing to safely walk to get groceries.

It is to be noted here that while these connections have been identified based on public engagement feedback as well existing gaps in connectivity, no analysis has been conducted regarding existing grade, available land, jurisdiction and ownership etc. to determine the feasibility of establishing these connections. It is anticipated that when this work moves forward, determining the feasibility of making these connections would be the first step in that process.







7.4 Convenience and Comfort



To increase the viability and desirability of walking and biking trips to happen on SGI, additional improvements that target not only residents but tourists and visitors to the islands.

• Bike Parking Install more short- and long-term bike parking at key community and regional destinations like campgrounds. Encourage all developments to install both types of parking and to require outlets so that someone can securely lock/park their e-bike at the same time as they charge it.



- Wayfinding and Signage Develop a wayfinding program and install signage to help guide visitors to community and regional destinations (example Salt spring Island)
- Integration with Transit and Ferry Terminals – People traversing the island need to have seamless connectivity between where they are going and transit service such as the Ferries and buses. The CRD should prioritize efforts to ensure that the previously planned Regional Trails are constructed.








• **Rest Areas with E-bike Charging** – People traversing an island need places to rest, snack and recharge. With the rise in popularity of e-bikes, people cycling

across each of the islands will get range anxiety. To reduce this anxiety and to encourage more people to bike, CRD should develop a Rest Area Strategy on the Southern Gulf Islands to identify the number and location of each. Amenities of rest areas should, at a minimum include, shade/cover from the sun and rain, drinking water, benches, toilets, local and regional information, and several electrical outlets for e-bike and phone charging. A simple rest area along the Lochside Trail is pictured.



• Information Sharing. A single point of information like a transportation website that has maps, major connection points, available modes of transportation, ways of connecting to the ferry, ferry timings etc. would go a long way in supporting residents and tourists adopt a more active lifestyle. In the event a transportation function is approved for the SGI, this website could also provide information about other modes, connections to these other modes like public transit.





8.0 NEXT STEPS

The SGI EA is unique: the rural nature of the communities, its low population and density, spread out development, lower-than-average income make addressing transportation challenging but there are opportunities for small and big changes. This Plan has identified some of these opportunities related to Active Transportation on all four Gulf Islands. It puts forward some potential solutions for consideration with and without an integrated transportation network on the SGI EA. The prioritization section (section 7) provides insight into a few different approaches to improve connectivity and safety on the islands.

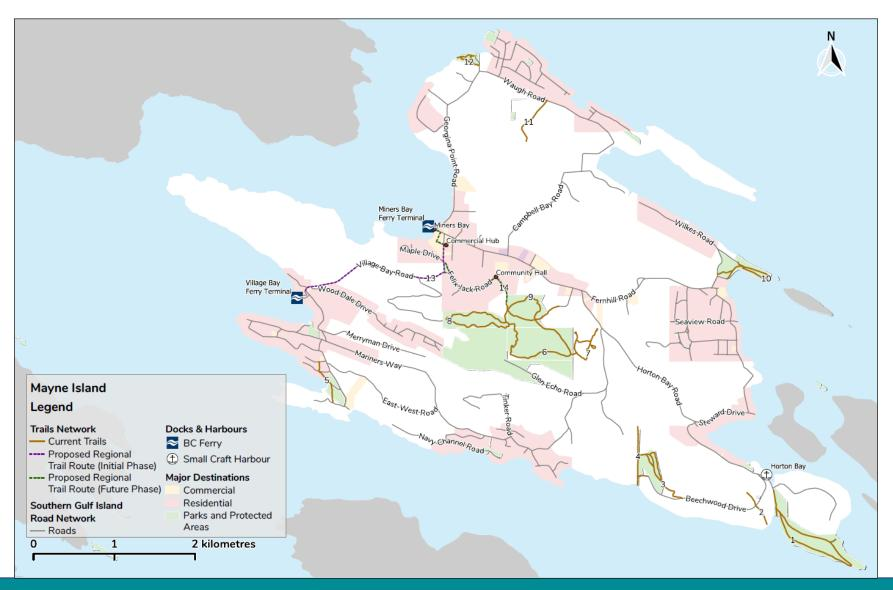
Next steps would include seeking community feedback as well as comment from organizations like MoTI, local trail organizations and the Islands Trust in future planning and implementation work on the islands.





APPENDIX A: TRAIL MAPS

MAYNE ISLAND TRAILS MAP





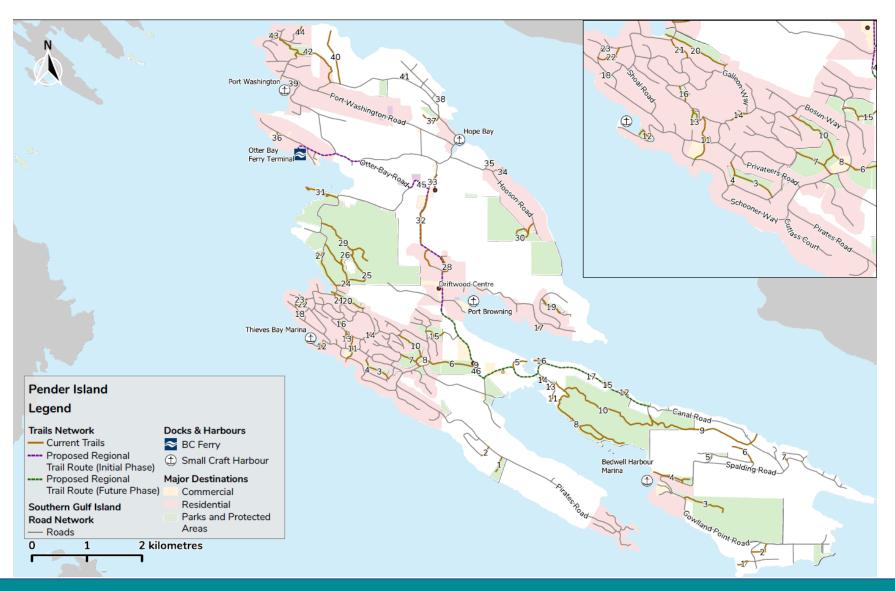


Trail Numbe <mark>tT</mark>	Name	Status 🗸	Туре 🔽	Managed By
1	St. John Point	Current	Hiking Trail	CRD Regional Parks
2	Kadonaga Bay	Current	Hiking Trail	MIPRC
3	Henderson Community Park	Current	Hiking Trail	MIPRC
4	Punch's Alley	Current	Hiking Trail	Private Land *TBD
5	Ed Williams Memorial Trail	Current	Hiking Trail	MIPRC
6	Halliday Ridge Lookout Trail	Current	Hiking Trail	CRD Regional Parks
7	Glenwood Hiking Trail	Current	Hiking Trail	Private
8	Mt. Parke Loop Trail	Current	Hiking Trail	MIPRC
9	Lowland Nature Trail	Current	Hiking Trail	CRD Regional Parks
10	Campbell Point	Current	Hiking Trail	Federal
10	Neil Road Seaview	Current	Shore Access	MIPRC
11	Chu-An Park	Current	Hiking Trail	MIPRC
12	Edith Point Trail	Current	Shore Access	MIPRC
12	Fred & Bette Cotton Community Park	Current	Hiking Trail	MIPRC
		Proposed Regional Trail	Proposed Regional Trail Route	
13	Mayne Island Regional Trail	Route (Initial Phase) Proposed Regional Trail	(Initial Phase) Proposed Regional Trail Route	CRD Regional Parks
14	Mayne Island Regional Trail	Route (Future Phase)	(Future Phase)	CRD Regional Parks





PENDER ISLAND(S) TRAILS MAP







Trail Numbe ⊒	Name	Island	Status	Туре	Managed By
	Oaks Bluff Park Trail	North Pender	Current	Hiking Trail	PIPRC
2		North Pender	Current	Hiking Trail	PIPRC
	Capstan Lane Park/Rope Road Lane	North Pender	Current	Hiking Trail	PIPRC
4	Capstan Lane Park	North Pender	Current	Hiking Trail	PIPRC
5	Mumford Road Viewpoint	North Pender	Current	Hiking Trail	PIPRC
6	Heart Trail & Ketch/Prior Park	North Pender	Current	Hiking Trail	Multi: Federal & Community
6	Plumper Way Viewpoint	North Pender	Current	Shore Access	PIPRC
7	Disk Golf Trail	North Pender	Current	Hiking Trail	PIPRC
7	Peter Cove Ocean Access	North Pender	Current	Shore Access	PIPRC
8	Starvation Bay Ocean Access	North Pender	Current	Shore Access	PIPRC
8	Heart Trail & Ketch/Prior Park	North Pender	Current	Hiking Trail	PIPRC
9	Bedwell Drive Ocean Access	North Pender	Current	Shore Access	PIPRC
9	Shoot Trail	North Pender	Current	Hiking Trail	Moving Around Pender
10	Bosun Way Trail	North Pender	Current	Hiking Trail	PIPRC
11	Schooner / Privateers Trail	North Pender	Current	Hiking Trail	PIPRC
12	Thieves Bay Park Trail	North Pender	Current	Hiking Trail	PIPRC
	J.M. Abbot Park Trails/Buck Lake Trail	North Pender	Current	Hiking Trail	PIPRC
	Compass Crescent/Starboard Crescent Trail/Tiller Crescent			5	
14	Trail	North Pender	Current	Hiking Trail	PIPRC
15	Lively Peak Park	North Pender	Current	Hiking Trail	PIPRC
16	Sandy Sievert Park	North Pender	Current	Hiking Trail	PIPRC





Trail Numb∉ , ∓	Name	Island IT	Status	Туре 🗸	Managed By
17	Skeeles Road Trail	North Pender	Current	Hiking Trail	PIPRC
18	Schooner At Reef Park	North Pender	Current	Hiking Trail	PIPRC
19	Gardom Pond Trail	North Pender	Current	Hiking Trail	PIPRC
	Masthead Crescent/Shingle Bay				
20	Park Trail	North Pender	Current	Hiking Trail	PIPRC
21	Yardarm/Shingle Bay Trail	North Pender	Current	Hiking Trail	PIPRC
21	Wallace Road Ocean Access	North Pender	Current	Shore Access	PIPRC
22	Boat Nook	North Pender	Current	Shore Access	PIPRC
22	Ursula Poepel Park	North Pender	Current	Hiking Trail	PIPRC
23	Schooner Way/Chart Drive Trail	North Pender	Current	Hiking Trail	PIPRC
24	Roe Lake Trails	North Pender	Current	Hiking Trail	Federal
25	Roe Lake Loop	North Pender	Current	Hiking Trail	Federal
26	Roe Lake Loop	North Pender	Current	Hiking Trail	Federal
27	Shingle Bay Trail	North Pender	Current	Hiking Trail	PIPRC
28	Einers Bypasses	North Pender	Current	Hiking Trail	Moving Around Pender
29	Roe Lake Loop	North Pender	Current	Hiking Trail	Federal
30	Mt. Menzies Trail	North Pender	Current	Hiking Trail	Federal
31	Roe Islet Trail	North Pender	Current	Hiking Trail	Federal
32	Valley Home Farm Trail	North Pender	Current	Hiking Trail	Moving Around Pender
33	Monty's Trail	North Pender	Current	Hiking Trail	Moving Around Pender
34	Harpoon Road/Panda Bay Ocean Access	North Pender	Current	Shore Access	PIPRC
34	Lock Road Trail	North Pender	Current	Hiking Trail	PIPRC
35	Magic Lake Picnic Site Park	North Pender	Current	Boat Trail	PIPRC
35	Wilson Road Viewpoint	North Pender	Current	Hiking Trail	PIPRC
36	Shorecliff Viewpoint	North Pender	Current	Hiking Trail	PIPRC
	Mt. Elizabeth	North Pender	Current	Hiking Trail	PIPRC
38	Bricky Bay Trail	North Pender	Current	Hiking Trail	PIPRC
	Percival Cove Ocean Access	North Pender	Current	Hiking Trail	PIPRC
40	Found Road Trail	North Pender	Current	Hiking Trail	PIPRC
40	Irene Bay Ocean Access	North Pender	Current	Shore Access	PIPRC



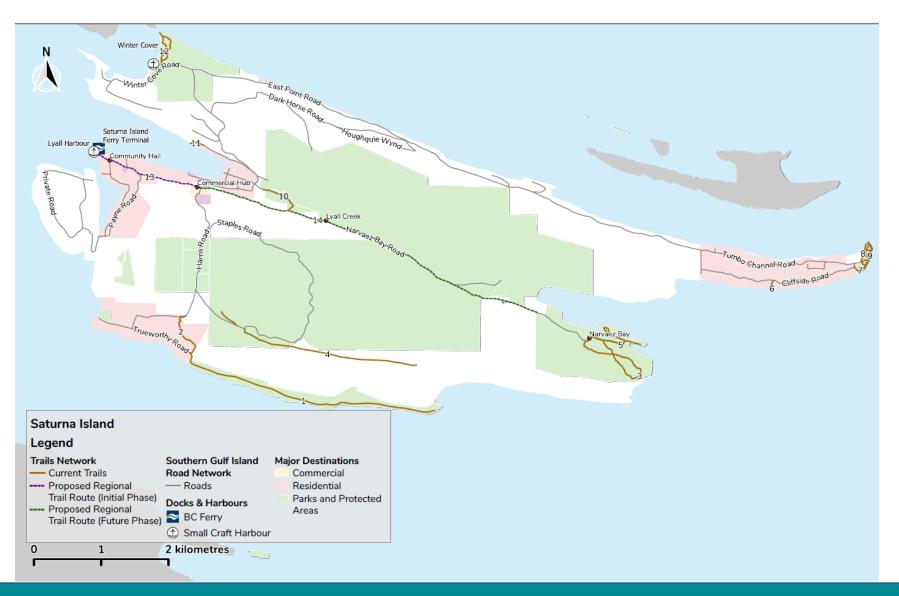


Trail Numb∉ , ∓	Name	Island IT	Status	Туре 🗸	Managed By
	Southlands Drive/Tilly Road				
1	Viewpoint	South Pender	Current	Hiking Trail	PIPRC
1	Drummond Bay Ocean Access	South Pender	Current	Shore Access	PIPRC
2	Craddock Drive Ocean Access	South Pender	Current	Shore Access	PIPRC
	Craddock Drive Gowlland Point				
2	Road Trail	South Pender	Current	Hiking Trail	PIPRC
3	Greenburn Lake Trail	South Pender	Current	Hiking Trail	Federal
4	Enchanted Forest Trail	South Pender	Current	Hiking Trail	PIPRC
4	Gowlland Point Ocean Access	South Pender	Current	Shore Access	PIPRC
5	Lilias Spalding Heritage Park	South Pender	Current	Hiking Trail	PIPRC
6	Castle Road Trail	South Pender	Current	Hiking Trail	PIPRC
	Conery Crescent Trail/Viewpoint Beaumont Marine Trails	South Pender South Pender	Current	Hiking Trail Hiking Trail	PIPRC Federal
_	William Walker Trail	South Pender	Current	Hiking Trail	Multi: Federal & Other
-	MT. Norman Trails		Current	Hiking Trail	Federal
	Bidgood Road Ocean Access	South Pender	Current	Shore Access	PIPRC
	Ainslie Point Park	South Pender	Current	Hiking Trail	PIPRC
	Ellena Road Trail Loop	South Pender	Current	Hiking Trail	PIPRC
	Fawn Creek Park	South Pender	Current	Hiking Trail	PIPRC
	Bridge Park Viewpoint	South Pender	Current	Hiking Trail	PIPRC
	Boundary Pass Drive Ocean				
14	Access	South Pender	Current	Shore Access	PIPRC
15	Canal Road Ocean Access	South Pender	Current	Shore Access	PIPRC
15	Saturna View Loop Trail	South Pender	Current	Hiking Trail	PIPRC
	Mortimer Spit Trail	South Pender	Current	Hiking Trail	PIPRC
	Ancia Road Ocean Access	South Pender	Current	Shore Access	PIPRC
			Proposed Regional Trail	Proposed Regional Trail Route	
17	South Pender Regional Trail	South Pender	Route (Future Phase)	(Future Phase)	CRD Regional Parks





SATURNA ISLAND TRAILS MAP





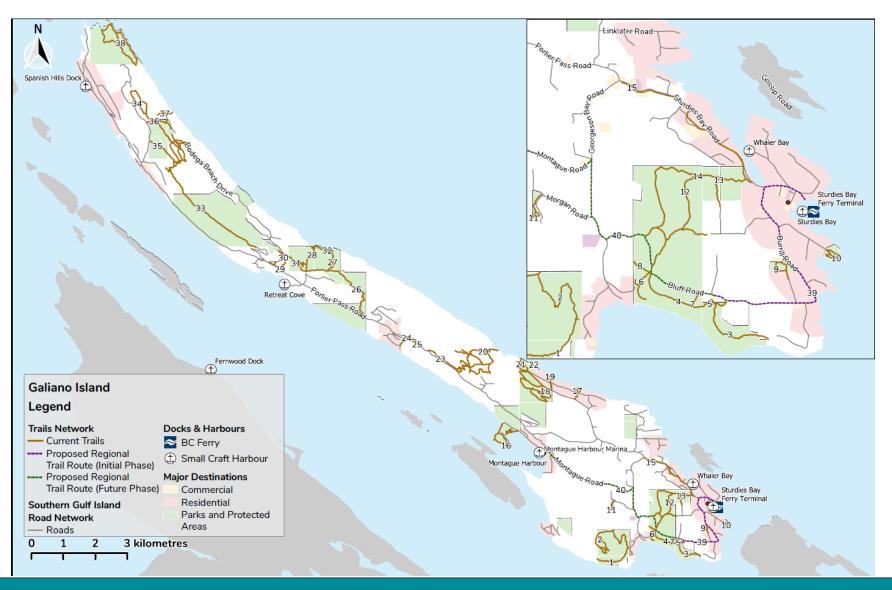


Trail Numbe <mark></mark> ⊋t	Name	Status 🗸	Туре 🗸	Managed By 🔽
1	Taylor Bay Trail	Current	Hiking Trail	Federal
2	Quarry Trail	Current	Hiking Trail	SIPRC
3	Monarch Head	Current	Hiking Trail	Federal
4	Brown Ridge Trail	Current	Hiking Trail	Multi: Federal & Other
5	Narvaez Bay	Current	Hiking Trail	Federal
6	Boundary Pass Lookout	Current	Hiking Trail	SIPRC
7	Eastpoint Community Park	Current	Hiking Trail	CRD Regional Parks
8	Eastpoint Community Park	Current	Hiking Trail	SIPRC
9	Eastpoint Community Park	Current	Hiking Trail	Federal Parks
10	Lyall Creek Trail	Current	Hiking Trail	Federal
11	Bonnybank Trail	Current	Hiking Trail	SIPRC
	Boat Pass Trail/Winter Cove			
12	Trail	Current	Hiking Trail	Federal
		Proposed Regional Trail	Proposed Regional Trail Route	
13	Saturna Island Regional Trail	Route (Initial Phase)	(Initial Phase)	CRD Regional Parks
		Proposed Regional Trail	Proposed Regional Trail Route	
14	Saturna Island Regional Trail	Route (Future Phase)	(Future Phase)	CRD Regional Parks





GALIANO ISLAND TRAILS MAP







Trail Numb∉t∎	Name	Status	Туре	Managed By
1	Collinson Point Trail	Current	Hiking Trail	Provincial
2	Mount Galiano	Current	Hiking Trail	Galiano Club
3	Ridge Trail	Current	Hiking Trail	CRD Regional Parks
4	Georgeson Bay Trails 2nd Leg	Current	Hiking Trail	Galiano Club
5	CRD Link Trail	Current	Hiking Trail	CRD Regional Parks
6	Japanses Charcoal Kiln Trail	Current	Hiking Trail	Galiano Club
7	Moss Trail	Current	Hiking Trail	Galiano Club
8	Georgeson Bay Trails 1st Leg	Current	Hiking Trail	Galiano Club
9	Esther Gillespie Walking Trail	Current	Hiking Trail	Lions Club
10	Bellhouse Provincial Park Trails	Current	Hiking Trail	Provincial
11	Lord Community Park	Current	Hiking Trail	GIPRC
12	Bluffs Park Trails	Current	Hiking Trail	Galiano Club
13	Bluffs Park Trails	Current	Hiking Trail	Provincial
14	Bluffs Park Trails	Current	Hiking Trail	Galiano Club
15	Sturdies Bay Trail	Current	Hiking Trail	GIPRC
16	Gray Peninsula Loop Trail	Current	Hiking Trail	Provincial
17	Tricia Way	Current	Hiking Trail	GIPRC
18	Community Forest Trail	Current	Hiking Trail	Galiano Club
19	Sticks Community Park (Community Forest Trail)	Current	Hiking Trail	GIPRC
20	Tapovan Peace Park Trails	Current	Hiking Trail	Private
21	Stick's West Community Park Trail	Current	Hiking Trail	GIPRC





Trail Numb∉t ⊺	Name	Status	Туре	Managed By
22	Community Forest Trail (GC)	Current	Hiking Trail	GIPRC
23	Tapovan North Ravine Trail	New GTS Trails	Hiking Trail	Galiano Trails Society
24	Deer Trail	New GTS Trails	Hiking Trail	Galiano Trails Society
25	Ravine Trail	New GTS Trails	Hiking Trail	Galiano Trails Society
26	Vanilla Leaf Land Trail	Current	Hiking Trail	Galiano Conservancy Association & Islands Trust Conservancy
27	Pebble Beach Reserve Loop- Pebble Beach Trail	Current	Hiking Trail	Crown
28	Pebble Beach Reserve Loop- Cable Bay Trail	Current	Hiking Trail	Galiano Conservancy
29	Red-Legged Frog Trail	Current	Hiking Trail	Private
30	Bell Trail	Current	Hiking Trail	GIPRC
31	Laughlin Lake to Melissa Road	Current	Hiking Trail	Galiano Conservancy
32	Pebble Beach Reserve Loop- Shoreline Trail	Current	Hiking Trail	Galiano Conservancy
33	Bodega Ridge Trail	Current	Hiking Trail	Provincial
34	North Galiano Trails	Current	Hiking Trail	CDFLUO - Private
35	North Galiano Trails	Current	Hiking Trail	Provincial
36	North Galiano Trails	Current	Hiking Trail	Provincial & Ecological Reserve
37	Silú Park	Current	Hiking Trail	GIPRC
38	Dionisio Park Trails	Current	Hiking Trail	Provincial
39	Galiano Island Regional Trail	Proposed Regional Trail Route (Initial Phase)	Proposed Regional Trail Route (Initial Phase)	CRD Regional Parks
40	Galiano Island Regional Trail	Proposed Regional Trail Route (Future Phase)	Proposed Regional Trail Route (Future Phase)	CRD Regional Parks









APPENDIX B: WHAT WE HEARD REPORT - ROUND 1



SOUTHERN GULF ISLANDS TRANSPORTATION INTEGRATION PLAN Round 1 Engagement – What We Heard Report

Prepared For: Capital Regional District (CRD) Date: December 17, 2021 Our File No: 3007.B01 WATT VICTORIA 302 – 740 Hillside Ave Victoria, BC V8T 1Z4 250-388-9877

WATTCONSULTINGGROUP.COM



TABLE OF CONTENTS

1.0	PROJ	ECT O\	VERVIEW	3					
	1.1	Objec	tives	4					
2.0	WHA	TWE	WE DID						
3.0	WНО	WEH	EARD FROM	7					
	3.1	Age		7					
	3.2	Geogr	aphic Representation	8					
4.0	WHA		HEARD	12					
	4.1	Intera	ctive Map	12					
	4.2	Quick	Polls	14					
	4.3	Online	e Survey	16					
		4.3.1	Satisfaction with Current Transportation	16					
		4.3.2	Transportation Planning Priorities						
		4.3.3	Active Transportation Improvement Priorities	20					
		4.3.4	Public Transportation Improvement Priorities	22					
		4.3.5	Water-Based Transportation Improvement Priorities						
		4.3.6	Other Ideas and Comments						
	4.4	Ideas	Tool	32					
	4.5	Additi	ional Comments	33					
5.0	KEY 1	AKEA	WAYS	6					
6.0	NEXT	STEPS	5	33					

APPENDICES

Appendix A – Online Survey	Questions	34
----------------------------	-----------	----



FIGURES

Figure 1. Survey Respondent Ages	7
Figure 2. Survey Respondent Connection with Islands	8
Figure 3. Survey Respondent Time Spent in Southern Gulf Islands Community	9
Figure 4. Survey Respondent Primary Island	9
Figure 5. Survey Respondent Other Destinations	10
Figure 6. Survey Respondent Transportation Modes Before and During COVID-19	11
Figure 7. Pin Distribution on Interactive Map	. 13
Figure 8. Quick Polls Results	14
Figure 9. Satisfaction with Current Transportation Services and Infrastructure	. 16
Figure 10. Satisfaction with Ability to Coordinate Travel	17
Figure 11. Ranking of Transportation Planning Priorities	18
Figure 12. Support for Active Transportation Improvements	20
Figure 13. Active Transportation Priorities by Island	21
Figure 14. Support for Public Transportation Improvements	22
Figure 15. Public Transportation Priorities by Island	23
Figure 16. Importance of Public Transportation Supports - Galiano Island	24
Figure 17. Importance of Public Transportation Supports - Mayne Island	25
Figure 18. Importance of Public Transportation Supports - North Pender Island	26
Figure 19. Importance of Public Transportation Supports - South Pender Island	27
Figure 20. Importance of Public Transportation Supports - Salt Spring Island	28
Figure 21. Importance of Public Transportation Supports - Saturna Island	29
Figure 22. Support for Increased Water-Based Transportation	30
Figure 23. Importance of Water-Based Amenities or Service Features	31



1.0 PROJECT OVERVIEW

The Capital Regional District is developing a Southern Gulf Islands (SGI) Transportation Integration Plan. Building on past studies and community feedback,



the purpose of the project is to create a blueprint for the future to move from ideas to action when it comes to transportation on and between the largest Southern Gulf Islands: Galiano, Mayne, Saturna, and North and South Pender Islands, with possible links to Sidney and Salt Spring Island.

The objective of this project is to understand the demand in the SGI and propose future improvements to walking and cycling networks integrated with proposals for public transit and passenger ferry services to complement other travel. The CRD is undertaking this project in response to resident requests for regional coordination of public transit and transportation alternatives. As a Regional District, the CRD can facilitate outcomes on behalf of the community such as administrative coordination and access to funding from other levels of government. Also, unlike non-profit societies, CRD can hold Licences of Occupation in the Provincial Road Right of Way that are needed for road side trails, meaning that the CRD could support the local volunteer organizations with improvements on the SGI that are currently not possible.

Two of the three planned rounds of public engagement have been undertaken for this project:

- Targeted Outreach took place in Spring 2021 and involved virtual workshops with the Transit Advisory Groups (TAG), stakeholder outreach, and information provided to the community via the CRD website, posters, and a media release.
- Round 1 engagement took place in Fall 2021 and invited the public to provide feedback using the CRD's digital engagement platform which included interactive mapping, quick polls, a survey, and an ideas forum. A mailout FAQ was sent to every SGI mailbox to encourage people to fill out the survey.
- Round 2 engagement is scheduled to begin in January 2022.



1.1 Objectives of the SGI Transportation Integration Plan

The main project deliverables for the SGI Transportation Integration Plan include:

- Developing and costing out transportation service options that are practical, feasible and right-sized to meet the needs for each community and interisland connection.
- Undertaking community mapping and engagement to capture existing and proposed trails envisioned by stakeholder organizations and community members, determining community needs and future priorities, and refining recommendations.
- Outlining the action steps and recommendations for how a CRD transportation service could be structured to enable the creation, phasing and integration of land-based public transportation, inter-island water passenger service, and supporting active transportation improvements on each of the Southern Gulf Islands (Galiano, North and South Pender, Mayne and Saturna).







 Understanding the CRD's role in supporting identified community needs and integrated transportation going forward.



2.0 WHAT WE DID

The second round of engagement took place from **October 13 to November 14, 2021**. It used a variety of engagement tools available via the <u>CRD Get Involved website</u>, including:

- An Interactive Map to gather suggestions for infrastructure improvements
- Quick Polls and a Survey to gather feedback on the system
- The Ideas tool to gather additional ideas
- Photos and background resources including past plans and studies

The survey and other online engagement tools were promoted using social media, posters, mail-out advertisements, and local advertising/paid media.



Related comments made via Facebook and email during the engagement period have also been reviewed and summarized here by the project team.

Southern Gulf Islands Transportation Integration Plan

Let's talk about improving transportation options on the Southern Gulf Islands.

Get Involved





3.0 KEY TAKEAWAYS

The list below outlines the key takeaways from the Round 1 Engagement activities:

- The most common destinations (other than respondents' primary islands) are the Saanich Peninsula area, other areas within the Capital Regional District / Greater Victoria region, and Metro Vancouver / Lower Mainland region.
- Currently, the most common transportation modes are BC Ferries and private vehicle as a driver, followed by walking and private vehicle as a passenger.
- There is general dissatisfaction with active, public, and water transportation across the islands, as well as the ability to coordinate and connect travel.
- Improving infrastructure and connections for walking and cycling is a high priority, with safety being a main concern.
- There is a need for better public transportation, especially for seniors and people who are unable to walk or cycle. Car stops, ridesharing, and taxi service are preferable to traditional bus service.
- Water transportation services should connect with other modes and need to be affordable. They should also align with school schedules and allow for day trips.



4.0 WHO WE HEARD FROM

The online survey included several demographic questions to allow the project team to better understand who participated. The following results are specific to the online survey only and do not reflect the demographics of the participants who used the other tools.

4.1 Age

As shown in **Figure 1**, over half of respondents were between the age of 55-74 years. **The largest age groups were 65-74 years (29%), 55-64 years (26%), and 45-54 years (16%).** Youth representation was low, with the fewest responses coming from the 18-24 and Under 18 age categories at 1% and 3%, respectively.

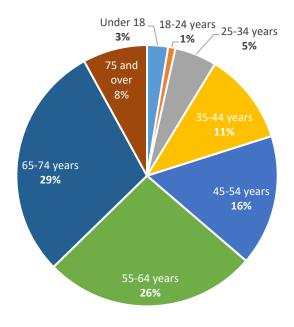


Figure 1. Survey Respondent Ages



4.2 Geographic Representation

Respondents were asked the following question: "What is your connection with the Southern Gulf Islands? Please select all that apply." **Figure 2** shows their responses. Most participants (80%) live on an island.

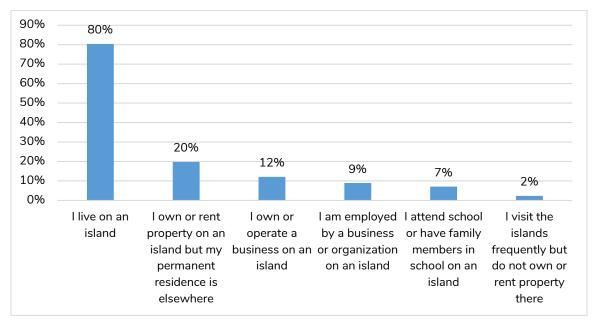


Figure 2. Survey Respondent Connection with Islands

Respondents who indicated that they live on an island were also asked how long they have lived in the Southern Gulf Islands community. Figure 3 shows their responses. 70% of participants have lived in the community for at least six years, with the majority (57%) being residents for 10+ years. 16% of respondents have lived in the community for two years or less.

Additionally, respondents were asked: "Within the Southern Gulf Islands area, on which island do you spend most of your time?". As shown in **Figure 4**, North Pender Island had the most responses (43%), followed by Galiano Island (21%), Mayne Island (18%), and Saturna Island (9%). Salt Spring Island and South Pender Island had the fewest responses at 4% and 5%, respectively. Comparing participation against the population of each island, participation ranges from 18% to 14% of island population, indicating a fairly equitable involvement across islands.



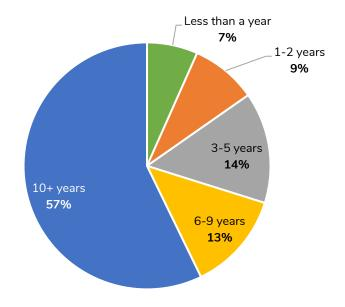


Figure 3. Survey Respondent Time Spent in Southern Gulf Islands Community

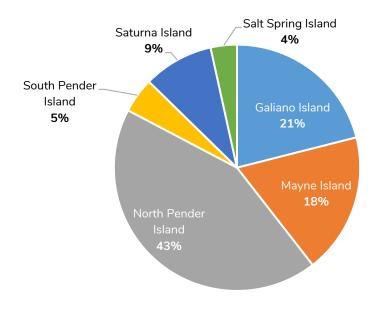


Figure 4. Survey Respondent Primary Island



Next, respondents were asked to select up to three other locations where they commonly travel (besides the primary island they chose in the previous question). This could be for purposes such as work, school, recreation or to access services, or their place of residence if they are a part-time resident or visitor to the Southern Gulf Islands. As shown in Figure 5, the most common other destinations are the Saanich Peninsula area (61%), other areas within the Capital Regional District / Greater Victoria region (51%), and Metro Vancouver / Lower Mainland region (37%). The results also suggest that travel between the islands is lower, except for North Pender Island and Salt Spring Island which were selected by 24% and 19% of respondents, respectively.

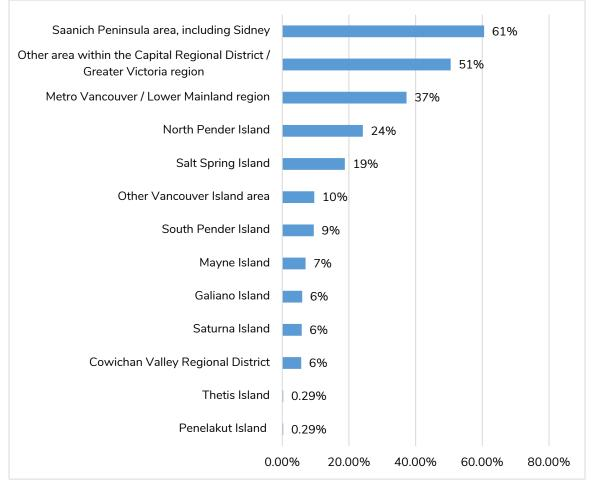


Figure 5. Survey Respondent Other Destinations

These results are consistent with those seen in the BC Ferries survey from 2016.



Respondents were also asked to indicate their main modes of transportation on and between the Southern Gulf Islands before and during the COVID-19 pandemic. They were able to select up to five modes and their responses are shown in **Figure 6**. **BC Ferries and private vehicle as a driver were the most common choices, followed by walking and private vehicle as a passenger.** The modes that saw the biggest decrease from before COVID-19 to during COVID-19 were community bus (-6%), car stop / hitchhiking (-6%), BC Ferries (-4%), and taxi (-3%).

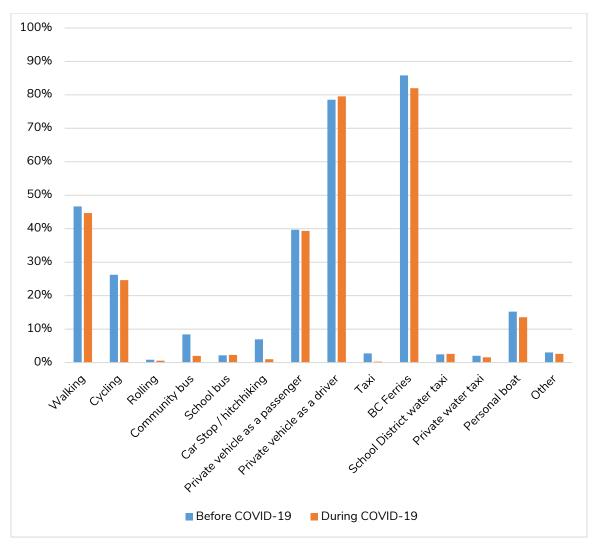


Figure 6. Survey Respondent Transportation Modes Before and During COVID-19



5.0 WHAT WE HEARD

5.1 Interactive Map

The Interactive Map on the engagement site gave people the opportunity to pinpoint locations across the Southern Gulf Islands where they frequently travel, as well as where they would like to see infrastructure improvements. They could also provide comments about why they think change is needed. A total of **106 pins** were added to the map. Participants could select from the following pin types:

- Key community destination to serve by public transit
- Key community destination to serve by an Active Transportation route
- Dock / water transportation improvement
- Inter-island connection
- Walking / rolling improvement (e.g., sidewalks, crosswalks, accessibility)
- Walking connection (e.g., trails, pathways)
- Cycling connections (e.g., bike lanes, shared paths)
- Road safety or vehicle speed concern / suggestion
- Bike parking / bike racks
- Public transportation stop improvement (bench, shelter)
- Other on-street amenities (e.g., lighting, bench, garbage)
- Directional or wayfinding signage on-street or on trails

Figure 7 shows how many pins were distributed throughout the islands. Specific pin locations are not shown at this level as the map is zoomed out to show all the islands.



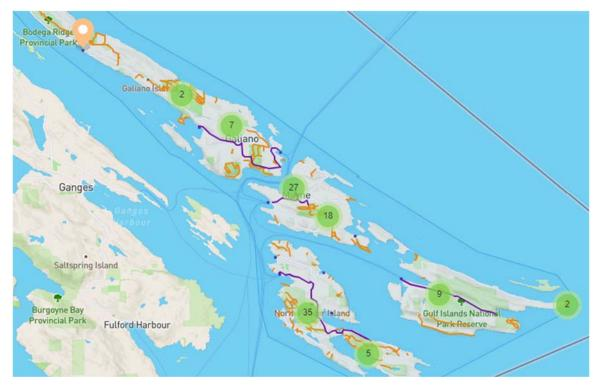


Figure 7. Pin Distribution on Interactive Map

From the comments provided, the following emerged as the top 10 community desires:

1.	Magic Lake Active Transportation Connections	North Pender
2.	Bedwell Harbour Road Walking/Rolling Improvements	North Pender
3.	Driftwood Centre Active Transportation Connections	North Pender
4.	Otter Bay Active Transportation Connection	North Pender
5.	Sturdies Bay Trail Extensions	Galiano
6 .	Sturdies Bay Trail Safety	Galiano
7.	Mackinnon Road Active and Public Transportation Connections	North Pender
8.	Brooks Point Active Transportation Extension	South Pender
9.	Thieves Bay Active Transportation Connection	North Pender
10.	General Safety Concerns	All



5.2 Quick Polls

Community members were able to participate in a series of polls to indicate their support for various potential transportation improvements. They were also asked whether they would use different types of services and infrastructure including water taxis, community buses/public transit, bike lanes, and designated sidewalks/safe shoulders. There was an average of about **120 contributions** to each poll. Responses to these polls are shown in **Figure 8**.

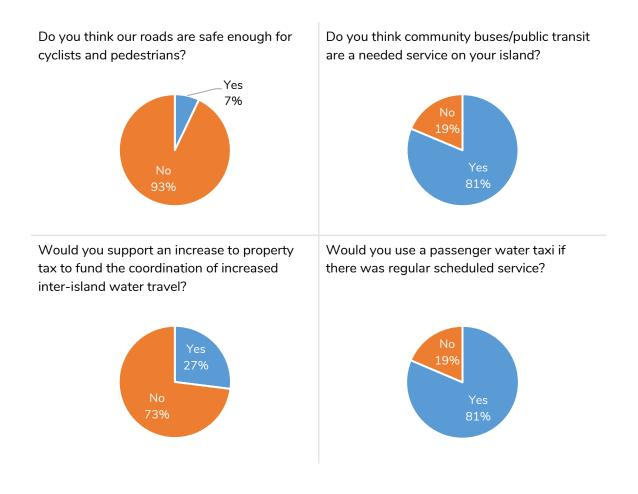
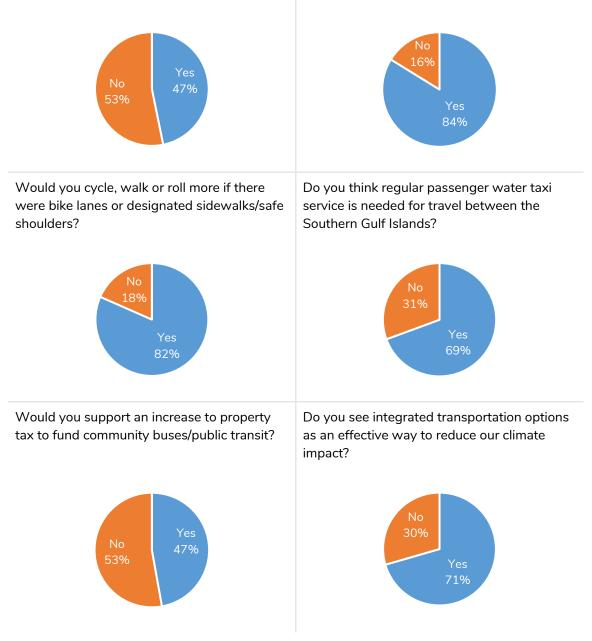


Figure 8. Quick Polls Results



Would you support an increase to property tax to help build safe walking and cycling trails to key destinations? Would you use a community bus/public transit for some of your travel?







5.3 Online Survey

The online survey received a total of **695 responses**. Respondents were asked about the following topics:

- Satisfaction with current transportation services and infrastructure
- Satisfaction with ability to coordinate travel
- Transportation planning priorities
- Priorities for improving active, public, and water-based transportation

See **Appendix A** for the full set of survey questions.

5.3.1 Satisfaction with Current Transportation

Respondents were asked: "Thinking of the Southern Gulf Island where you spend the most time, how satisfied / unsatisfied are you with the current transportation services and infrastructure available on your island?". As shown in Figure 9, most respondents (about 50-60%) are unsatisfied or very unsatisfied with each mode of transportation, while about 10-25% are satisfied or very satisfied. Respondents are the least satisfied with public transportation services and infrastructure.

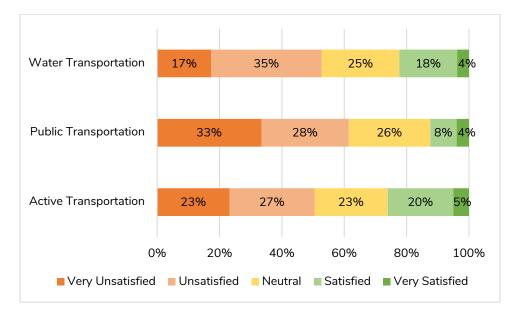


Figure 9. Satisfaction with Current Transportation Services and Infrastructure



Respondents were also asked: "Thinking of the Southern Gulf Islands area as a whole, how satisfied / unsatisfied are you with the ability to coordinate travel?". Their responses are shown in **Figure 10**. Between 50-70% of respondents are unsatisfied or very unsatisfied with the ability to coordinate travel and connect between islands, while only 12% were satisfied or very satisfied.

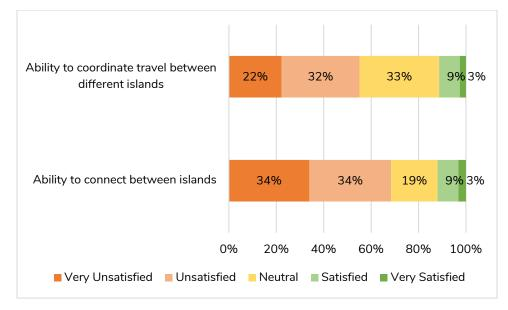


Figure 10. Satisfaction with Ability to Coordinate Travel



5.3.2 Transportation Planning Priorities

Respondents were asked: "Thinking across all forms of transportation beyond private vehicles, what are the top transportation planning priorities that you think should be considered for the Southern Gulf Islands? Rank in order of priority. (Most prioritized need first)." The order of priority for each option is shown in **Figure 11**.

Rank	Transportation Planning Priority
Priority #1	Improve public transportation options available on each island, such as community bus, shuttles, taxis or Car Stop programs to complement transit.
Priority #2	Improve pedestrian trails and walking routes connecting community destinations.
Priority #3	Improve water transportation between islands, such as small passenger ferry services to complement BC Ferries.
Priority #4	Improve cycling routes between community destinations.
Priority #5	Better coordinate transportation services and schedules between islands.
Priority #6	Improve signage and information to communicate transportation options.

Figure 11. Ranking of Transportation Planning Priorities

As illustrated in the table above, the highest priority was given to improving public transportation options on the SGI including a range of options on how to provide this service, including shuttles, taxis, Car Stops and ride share options. The lowest priority was "Improve signage and information to communicate transportation options".



Respondents were also able to provide comments on any other transportation planning priorities that they think should be considered for the Southern Gulf Islands. The following themes arose:

- Roads are currently narrow, windy, and have cars travelling at high speeds, making them unsafe for walking / rolling and cycling. This was especially noted by respondents from the Pender Islands and Galiano Island. Better active transportation infrastructure is required, including trails that connect neighbourhoods and key destinations.
- Better connectivity is required between Galiano
 Island and Salt Spring Island for people
 attending Gulf Islands Secondary School. Better
 / more frequent water transportation between the
 Southern Gulf Islands in general is also desired.
- Ferries schedules need to better align with bus connections at Swartz Bay and Tsawwassen ferry terminals. The need for a better ferry connection between Saturna Island and the mainland was also expressed.
- There is a desire for more environmentally friendly transportation options, including electric bike and car charging infrastructure.
- There is support for taxi and / or car share service.

"I would bicycle all over the island with my family if there were safe trails to do so."

"As a senior losing my mobility public transportation is important to me to be able to remain in my home in a place I love."

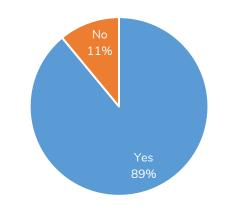
"I would like more pedestrian options for inter island travel between gulf islands so my teens can stay for after school event and still be able to get home."

Many people expressed that they are car-dependent because no other options exist but indicated that they would use active or public transportation if better infrastructure and services were available. However, there were also concerns about making the islands too urban and causing them to lose their rural character.



5.3.3 Active Transportation Improvement Priorities

When asked whether improvements are required to better support active transportation in the Southern Gulf Islands, 89% of respondents said "Yes" and 11% of respondents said "No". See **Figure 12**.



Do you think that improvements are required to better support active transportation in the Southern Gulf Islands?

Figure 12. Support for Active Transportation Improvements

Respondents were also asked to choose up to three priorities for improving active transportation on their island and their responses are summarized in Figure 13. Across the islands, creating more space and connections for walking and cycling was seen as the top priority. Installing more bike racks / bike and scooter parking, including charging stations for electric bikes, was seen as the lowest priority.



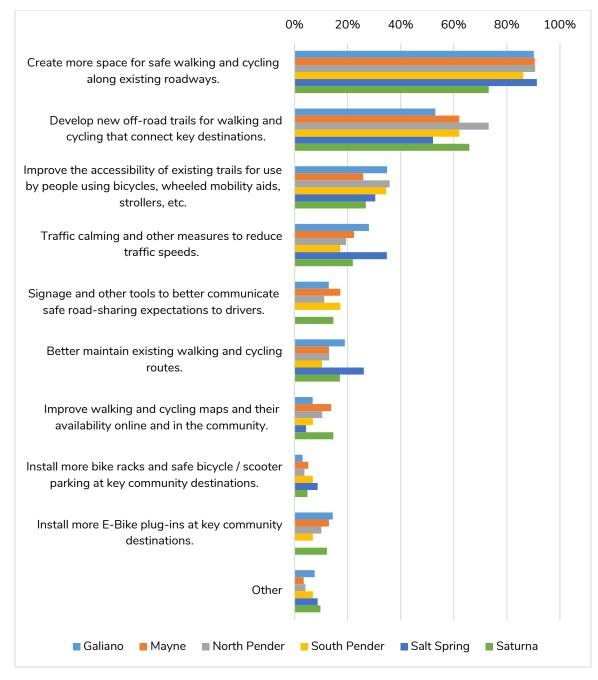
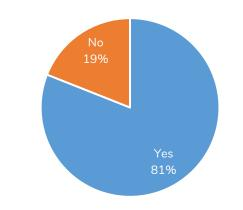


Figure 13. Active Transportation Priorities by Island



5.3.4 Public Transportation Improvement Priorities

When asked whether improvements are required to better support public transportation in the Southern Gulf Islands, 81% of respondents said "Yes" and 19% of respondents said "No". See **Figure 14**.



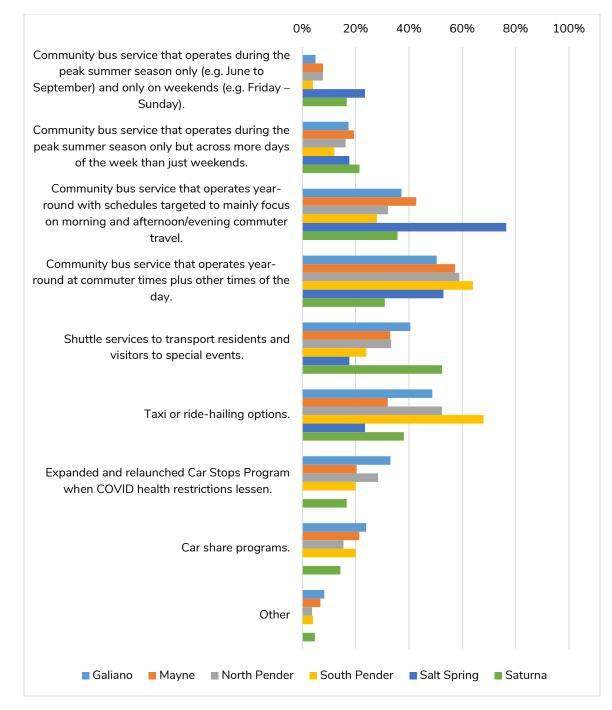
Do you think that improvements are required to better support public transportation in the Southern Gulf Islands?

Figure 14. Support for Public Transportation Improvements

Respondents were also asked to choose up to three top priorities for improving public transportation options on their island and their responses are summarized in **Figure 15**. Responses varied across the islands, but overall there was **higher support for community bus service operating year-round, especially from respondents who primarily spend time on Salt Spring Island,** and lower support for community bus service operating the summer season only. There was also significantly higher support from Saturna Island respondents for a special event shuttle service, as well as higher support from South Pender, North Pender, and Galiano Island respondents for taxi or ride-hailing options.

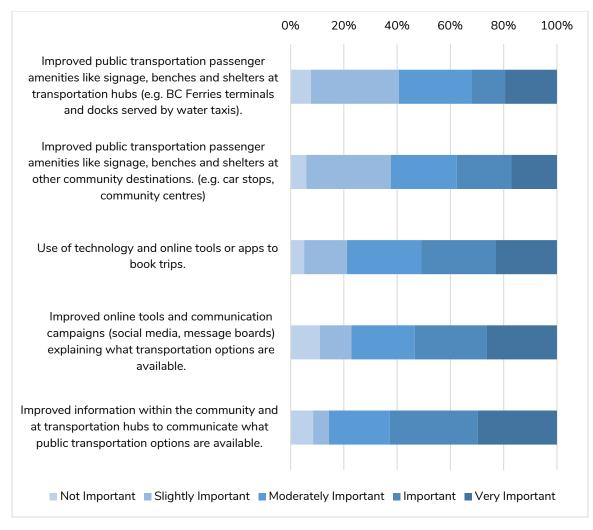
Additionally, respondents were asked to indicate how important they think different public transportation supports are and were given the opportunity to provide additional comments. Responses from each island are shown in on the following pages.







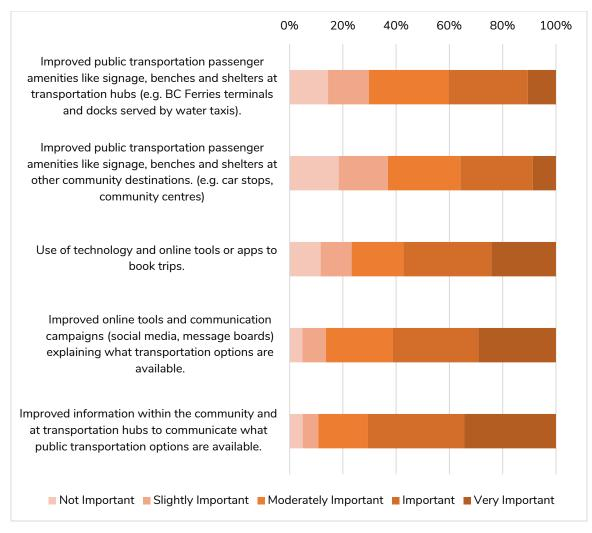






Many of the comments were relating to the fact that Galiano Island does not currently have a public transit service; however, there is a desire for one. Respondents have indicated that due to the island's long and narrow shape and fewer residents at the north end, a car stop program may be a better option but a circular bus route at the south end could still be useful. Developing consistent and reliable schedules was also important to respondents.







Respondents from Mayne Island were supportive of a community bus service, as well as a taxi or ride share option. In particular, the comments indicated that public transportation services and supports need to be accessible for seniors and people who do not drive, and that printed schedules are important for those without internet or who have difficulties navigating the internet.



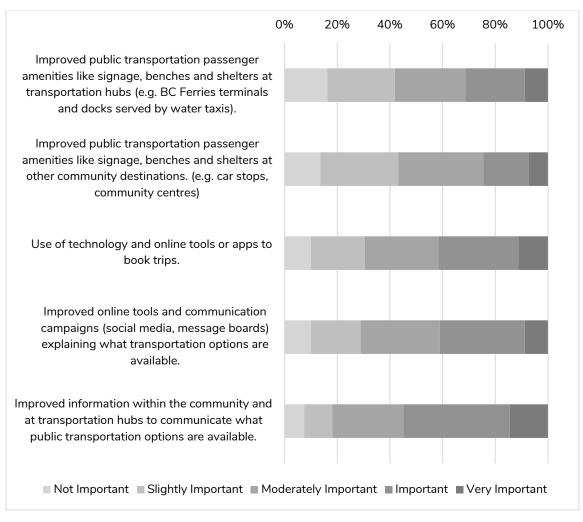
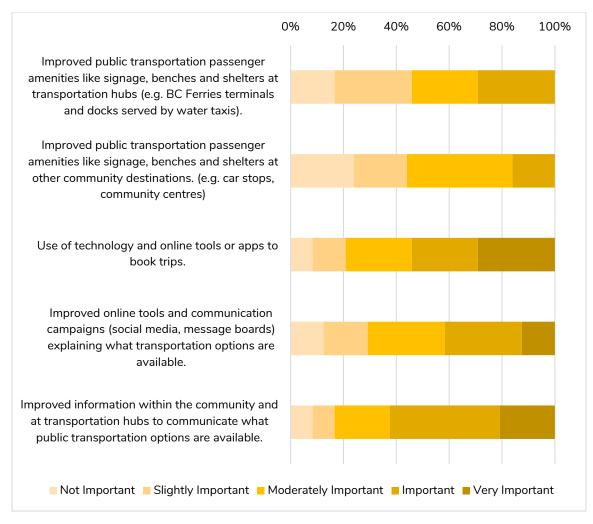


Figure 18. Importance of Public Transportation Supports - North Pender Island

Many of the comments from North Pender Island noted the lack of current public transportation on the island. Respondents indicated that flexible public transportation options such as car stops or passenger-directed bus service would work well as opposed to fixed-route bus service. Taxi and ridesharing services were also requested. Respondents also expressed the need to coordinate public transportation with ferry schedules, as well as to connect key locations such as Magic Lake and Driftwood Centre. Additionally, integrating bicycle infrastructure such as racks on buses and at bus stops is desired.

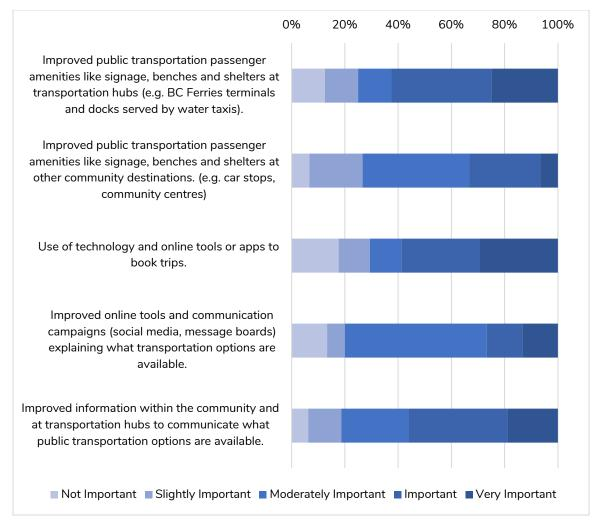






There were limited comments about public transportation supports from respondents who selected South Pender Island as their primary island. Generally, people have indicated that a regular schedule is important, as well as reliable and user-friendly online tools and other information sources.







Comments from respondents who chose Salt Spring Island as their primary island were also limited. Respondents indicated a need for upgraded, accessible public transportation infrastructure.



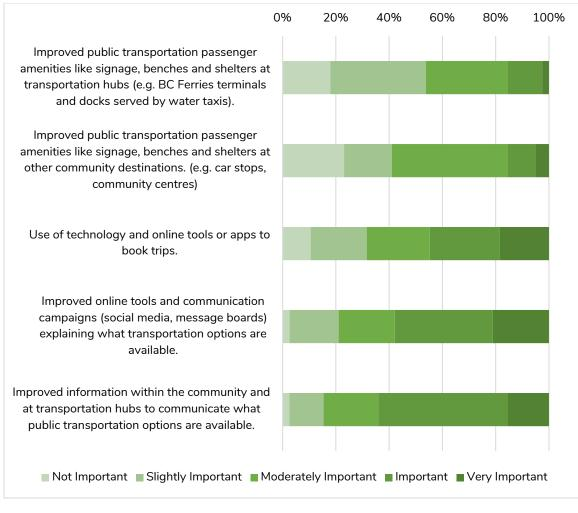


Figure 21. Importance of Public Transportation Supports - Saturna Island

Comments from Saturna Island respondents were primarily focused on a greater need for improved water transportation. However, the need for ride-hailing or community buses was also expressed, as well as bike racks on buses.



5.3.5 Water-Based Transportation Improvement Priorities

When asked whether improvements are required to better support public transportation in the Southern Gulf Islands, 77% of respondents said "Yes" and 23% of respondents said "No". See **Figure 22**.

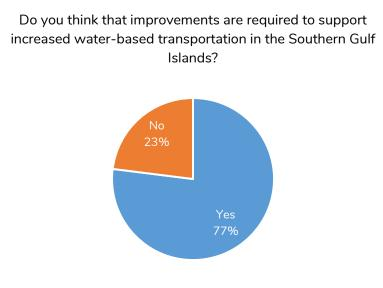
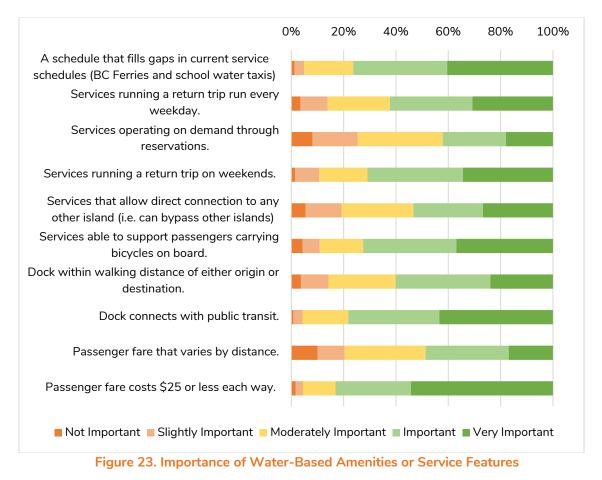


Figure 22. Support for Increased Water-Based Transportation

Respondents were also asked to indicate how important they think different amenities or service features are when considering whether to support a water-based transportation service. Their responses are summarized in **Figure 23**.





Respondents were also asked whether there are any other water-based transportation amenities or service features that they think are important. The following themes arose from the comments:

- The need to allow for multi-modal connections when taking water transportation (e.g., connecting with bike routes or public transportation services).
- Services need to be aligned with school schedules and should also allow for day trips (i.e., people can travel to an island in the morning and return in the evening).
- \$25 was seen as too high for passenger fare, especially when considering families. Suggestions for fare payment included frequent traveler cards and a rate that integrates with public transportation fares.
- Vessels need to be accessible for wheelchairs, walkers, and strollers, and should accommodate bikes. There were also requests to make them pet friendly.



5.3.6 Other Ideas and Comments

The survey also asked respondents if they have any other ideas or comments on how the CRD could improve transportation options within the Southern Gulf Islands. Many of the previous themes were echoed here, including the need to make roads safer for pedestrians and cyclists as one of the top priorities. Other ideas included:

- Assistance with trip planning to make for more seamless journeys
- Using low-emission or emission-free vessels for water transportation
- Offering an electric bike share program

There were also several comments that were not in favour of paying additional taxes for transportation improvements, as well as some expressing that there are no issues and the islands should be left as is.

5.4 Ideas Tool

Visitors to the engagement site were able to submit their ideas for improving active, public, and water transportation. **91 contributions** were made in total and are summarized below.

Active Transportation

Comments were largely focused on implementing bike lanes, including safe bike routes to school. There was also a suggestion to provide incentives for landowners to allow public pathways on their properties.

Public Transportation

Ideas included electric buses, car sharing, and integration with ferry service. There were also several ideas relating to active transportation. Using public transportation as a way to prevent impaired driving was mentioned in a few of the comments.

Water Transportation

Comments included an ask for travel between the islands at a reasonable cost, as well as providing kids with a way to get home after extra-curricular activities on Salt Spring Island. Ideas for water taxi routes were also provided.



5.5 Additional Comments

Community members also submitted feedback via Facebook and email. These included the following topics:

- Unsafe roads for pedestrians and cyclists
- Vehicle speeds
- Support for a water taxi service
- Road maintenance concerns
- Rationale for increased taxes
- Accessible transportation options for seniors
- Desire to keep rural nature of islands

6.0 NEXT STEPS

The next steps in developing the Transportation Integration Plan are:

- Develop/cost out options and make recommendations
- Community consultation on draft options / costing
- Deliver final report to the CRD Board; seek direction on implementation



APPENDIX A – ONLINE SURVEY QUESTIONS

Get Involved CRD

Community Survey

We want to hear from you!

Complete this survey to help us better understand your transportation experiences, needs, and priorities on and between the Southern Gulf Islands, with a focus on **active transportation** (such as walking, cycling, and rolling), **public transportation** (community buses, taxis, and shuttles), and **water transportation** (passenger ferries and water taxis).

Your feedback will be used to build from and confirm what has been heard so far from past community projects and stakeholders, as well as to determine support for funding community transportation in the Southern Gulf Islands Electoral Area. The intention is to bring options back to the community later this fall for your feedback.

The survey should take approximately **10-15 minutes to complete**. All responses will be kept confidential and anonymous. Please do not provide your name, address or any other personal information that directly or indirectly identifies yourself and/or others. The survey will be open until November 14, 2021 at 11:55 pm.

Thank you for your time and participation! Let's get started.

Your Existing Travel Patterns

Please help us understand how you get around the Southern Gulf Islands right now.

What is your connection with the Southern Gulf Islands? Please select all that apply.

(Choose all that apply)

- I live on an island
- I own or rent property on an island but my permanent residence is elsewhere
- I own or operate a business on an island
- I am employed by a business or organization on an island
- I attend school or have family members in school on an island
- I visit the islands frequently but do not own or rent property there

Get Involved CRD

Answer this question only if you have chosen I live on an island for What is your connection with the Southern Gulf Islands? Please select all that apply.

How long have you lived in the Southern Gulf Islands community?

(Choose any one option)

Less than a year

- 1-2 years
- 3-5 years
- 6-9 years
- 10+ years

Within the Southern Gulf Islands area, on which island do you spend most of your time?

(Choose any one option)

Galiano Island
Mayne Island
South Pender Island
Saturna Island
Piers Island
Salt Spring Island
Penelakut Island
Thetis Island

Besides the primary island you chose in the question above, where else do you commonly travel? This could be for purposes such as work, school, recreation or to access services, or your place of residence if you are a part-time resident or visitor to the Southern Gulf Islands. (Choose up to 3)

(Choose any 3 options)

- Galiano Island
 Mayne Island
 North Pender Island
 South Pender Island
 Saturna Island
 Piers Island
 Salt Spring Island
 Penelakut Island
 Thetis Island
 Saanich Peninsula area, including Sidney
 Other area within the Capital Bagiaged Dia
- Other area within the Capital Regional District / Greater Victoria region
- Cowichan Valley Regional District
- Other Vancouver Island area
- Metro Vancouver / Lower Mainland region

When thinking of your transportation on and between the Southern Gulf Islands **before** the COVID-19 pandemic, what were your main ways of getting around? (Select up to five)

(Choose any 5 options)

Walking

Get Involved CRD

Cycling
Rolling (e.g., using a wheelchair, other mobility aid, skateboard, scooter)
Community bus
School bus
Car Stop / hitchhiking
Private vehicle as a passenger (i.e. as a shared ride with family or friend)
Private vehicle as a driver
🗌 Taxi
BC Ferries
School District water taxi
Private water taxi
Personal boat

Other (please specify)

When thinking of your transportation on and between the Southern Gulf Islands **during** the COVID-19 pandemic, what have been your main ways of getting around? (Select up to five)

(Choose any 5 options)

Walking
Cycling
Rolling (e.g., using a wheelchair, other mobility aid, skateboard, scooter)
Community bus
School bus
Car Stop / hitchhiking
Private vehicle as a passenger (i.e. as a shared ride with family or friend)
Private vehicle as a driver
Taxi
BC Ferries
School District water taxi
Private water taxi
Personal boat

Other (please specify)

Satisfaction with Existing Transportation Options

The Southern Gulf Islands Transportation Integration Plan is primarily focusing on forms of transportation other than private vehicles and BC Ferries services. These other forms include **active transportation** (such as walking, cycling, and rolling), **public transportation** (community buses, taxis, and shuttles), and **water transportation** (passenger ferries and water taxis).

Thinking of the Southern Gulf Island where you spend the most time, how satisfied / unsatisfied are you with the current transportation services and infrastructure available **on your island**?

Questions	Very unsatisfied	Unsatisfied	Neutral	Satisfied	Very satisfied
Active transportation					
Public transportation					
Water transportation					

Get Involved CRD

Thinking of the Southern Gulf Islands area as a whole, how satisfied / unsatisfied are you with the ability to coordinate travel?

Questions	Very unsatisfied	Unsatisfied	Neutral	Satisfied	Very satisfied
Ability to connect between islands					
Ability to coordinate travel between different types of transportation					

Priorities for Improving Transportation Options

Please tell us what priorities you support to improve transportation options by **active transportation** (such as walking, cycling, and rolling), **public transportation** (community buses, taxis, and shuttles), and **water transportation** (passenger ferries and water taxis) on the Southern Gulf Islands.

Priorities Across All Modes of Travel - Thinking across all forms of transportation beyond private vehicles, what are the top transportation planning priorities that you think should be considered for the Southern Gulf Islands? Rank in order of priority. (Most prioritized need first)

(Rank each option)

Improve pedestrian trails and walking routes connecting community destinations.

_____ Improve cycling routes between community destinations.

_____ Improve public transportation options available on each island, such as community bus, shuttles, taxis or Car Stop programs to

complement transit.

_____ Improve water transportation between islands, such as small passenger ferry services to complement BC Ferries.

_____ Better coordinate transportation services and schedules between islands.

_____ Improve signage and information to communicate transportation options.

Are there any other transportation planning priorities that you think should be considered for the Southern Gulf Islands?

Get Involved CRD

Active Transportation Priorities

What It Is: Any type of transportation that is human-powered. Most commonly referring to walking and cycling, it can also mean rolling using a wheelchair, scooter, skateboard, or inline skates.

Current State: Each of the Southern Gulf Islands has a diverse set of existing trails and road options that have been developed over time by many different organizations, including local trail societies, Parks and Recreation Commissions, BC Parks, Parks Canada, the BC Ministry of Transportation and Infrastructure (MoTI) and the CRD. However, some of the challenges that have been heard so far from stakeholders in this project include:

- Trails that do exist often have a recreational focus, and may not work as well for transportation purposes to connect key community destinations.
- Trail societies are an effective means to develop trails locally but often do not have access to secure funding sources, including those that are earmarked for governments
- Existing trails that do support transportation may not allow bicycles or support accessibility.
- There is often little space on road shoulders for pedestrians and cyclists. Developing pedestrian and cycling trails on or adjacent to road shoulders can be a more complex task as it requires coordinating with other agencies like MoTI, acquiring a License of Occupation to hold the trail, and undertaking a more technical engineering process to ensure drainage, maintenance and safety requirements are met.

Do you think that improvements are required to better support active transportation in the Southern Gulf Islands?

(Choose any one option)

Yes

No No

Answer this question only if you have chosen Yes for Do you think that improvements are required to better support active transportation in the Southern Gulf Islands?

What do you think are the top three priorities to improve active transportation on your island? (choose up to 3)

(Choose any 3 options)

- Create more space for safe walking and cycling along existing roadways.
- Develop new off-road trails for walking and cycling that connect key destinations.
- Improve the accessibility of existing trails for use by people using bicycles, wheeled mobility aids, strollers, etc.
- Traffic calming and other measures to reduce traffic speeds.
- Signage and other tools to better communicate safe road-sharing expectations to drivers.
- Better maintain existing walking and cycling routes.
- Improve walking and cycling maps and their availability online and in the community.
- Install more bike racks and safe bicycle / scooter parking at key community destinations.
- Install more e-bike plug ins at key community destinations.
- Other (please specify)

Get Involved CRD

Public Transportation Priorities

What It Is: Public transportation can take many forms in smaller and more rural communities and usually looks very different from the large buses seen operating transit in more urban communities.

Services appropriate for the Southern Gulf Islands typically use smaller vehicles, may be operated by non-profits and volunteers, and may also operate on demand rather than following a specific route and bus schedule.

Some types of services include:

- · Community bus services connecting key destinations and neighbourhoods, either using a schedule or on demand
- Shuttle services, such as for larger groups travelling together or special events
- Taxi services and other forms like ride-hailing where transportation is provided by a driver in a private vehicle for payment.
- Car Stop programs (and other volunteer driver programs) where Car Stop signs are in key spots where people who need rides wait for willing drivers.

Current State: Prior to COVID-19, the four largest Southern Gulf Islands each had community bus and shuttle services operating, as well as Car Stop Programs on most islands and volunteer coordination between the islands for major events like Tour des Iles.

Due to financial insecurity, at this time only Mayne has a community bus and Saturna has an on-demand shuttle program still operating. There is currently no taxi service on any of the islands and COVID health considerations also impacted the use of Car Stop programs. Some islands have school bus service, but non-students are not allowed to ride.

Do you think that improvements are required to better support public transportation in the Southern Gulf Islands?

(Choose any one option)

Yes

Answer this question only if you have chosen Yes for Do you think that improvements are required to better support public transportation in the Southern Gulf Islands?

What are your top three priorities to improve public transportation options on your island? (choose up to 3)

(Choose any 3 options)

Community bus service that operates during the peak summer season only (e.g. June to September) and only on weekends (e.g. Friday – Sunday).

- Community bus service that operates during the peak summer season only but across more days of the week than just weekends.
- Community bus service that operates year-round with schedules targeted to mainly focus on morning and afternoon/evening commuter travel.
- Community bus service that operates year-round at commuter times plus other times of the day.
- Shuttle services to transport residents and visitors to special events.
- Taxi or ride-hailing options.
- Expanded and relaunched Car Stops Program when COVID health restrictions lessen.
- Car share programs.
- Other (please specify)

Answer this question only if you have chosen Yes for Do you think that improvements are required to better support public transportation in the Southern Gulf Islands?

Please indicate how important you think the following public transportation supports are for your island. (on a scale of 1 to 5 where 1 is

Get Involved CRD

not important and 5 is very important)

2 -3 -1 - Not Slightly 5 - Very 4 -Moderately Questions important Important Important Important Important Improved public transportation passenger amenities like signage, benches and shelters at transportation hubs (e.g. BC Ferries terminals and docks served by water taxis). Improved public transportation passenger amenities like signage, benches and shelters at other community destinations. (e.g. car stops, community centres) Use of technology and online tools or apps to book trips. Improved online tools and communication campaigns (social media, message boards) explaining what transportation options are available. Improved information within the community and at transportation hubs to communicate what public transportation options are available.

Answer this question only if you have chosen Yes for Do you think that improvements are required to better support public transportation in the Southern Gulf Islands?

Are there any other public transit supports that you think are important for your island?

Get Involved CRD

Water-Based Transportation Priorities

What It Is: Water-based transportation is intended to complement existing BC Ferries service. Helping to connect the individual Southern Gulf Islands as a region, water transportation serves smaller docks that may include those operated by the CRD Southern Gulf Islands Harbour Commission or private marinas. These services typically operate using water taxis or passenger ferries that may operate using routes and schedules or on demand.

Current State: There are currently a number of existing private water taxi operators within the Southern Gulf Islands and surrounding region, and School District 64 also contracts out water-based school transportation services between the islands. Events like Tour des les have showcased how coordinated water transportation between islands can potentially work. Most recently, the Southern Gulf Islands Tourism Partnership operated the AquaLink Pilot Project on weekends in early fall 2021 that connected Galiano, Mayne, Saturna, North Pender and Salt Spring.

Some of the considerations around water transportation include its cost, regulatory requirements and operating conditions:

- Smaller boats have fewer regulatory requirements and can be a viable option in fair weather and for year-round operation in more protected routes (such as between Galiano and Mayne).
- Larger vessels are required for year-round operation that can serve more open routes such as connection to Salt Spring Island and remain reliable during more severe weather. However, these boats also cost approximately more to operate than smaller boats due to certification and regulatory requirements.

Do you think that improvements are required to support increased water-based transportation in the Southern Gulf Islands?

(Choose any one option)

Yes
No

Answer this question only if you have chosen Yes for Do you think that improvements are required to support increased water-based transportation in the Southern Gulf Islands?

Please indicate how important the following amenities or service features are for you when considering whether to support a water-based transportation service. (on a scale of 1 to 5 where 1 is not important and 5 is very important)

Questions	1 - Not important	2 - Slightly important	3 - Moderately important	4 - Important	5 - Very important
A schedule that fills gaps in current service schedules (BC Ferries and school water taxis)					
Services running a return trip run every weekday.					
Services operating on demand through reservations.					
Services running a return trip on weekends.					
Services that allow direct connection to any other island (i.e. can bypass other islands)					
Services able to support passengers carrying bicycles on board.					
Dock within walking distance of either origin or destination.					
Dock connects with public transit.					
Passenger fare that varies by distance.					
Passenger fare costs \$25 or less each way.					

Get Involved CRD

Answer this question only if you have chosen Yes for Do you think that improvements are required to support increased water-based transportation in the Southern Gulf Islands?

Are there any other amenities or service features that you think are important when considering a water-based transportation service?

Get Involved CRD

Other Thoughts on Transportation Needs and Priorities

Do you have any other ideas or comments on how best we could improve transportation options within the Southern Gulf Islands?

Get Involved CRD

About You

To help us better understand responses, please tell us more about yourself.

Which age category do you belong to?

(Choose any one option)

Under 18
18-24
25-34
35-44
45-54
55-64
65-74
75 and over