

JUAN DE FUCA ELECTORAL AREA PARKS AND RECREATION ADVISORY COMMISSION

Notice of Meeting on Tuesday, April 23, 2024, at 3 pm

Juan de Fuca Local Area Services Building, #3 – 7450 Butler Road, Otter Point, BC

AGENDA

- 1. Territorial Acknowledgement
- 2. Approval of Agenda
- 3. Adoption of Meeting Minutes of March 26, 2024
- 4. Chair's Report
- 5. Director's Report
- 6. Commissioner Reports
- 7. Delegation Juan de Fuca Community Planning
 - a) Zoning Amendment Application RZ000282 Parcel A (DD 104752I) of District Lot 745, Renfrew District; Parcel B (DD52657I) of District Lot 745, Renfrew District; District Lot 175, Renfrew District; and Strata Lot 13 of Section 76 and District Lot 745, Renfrew District, Strata Plan VIS4766 together with an interest in the common property in proportion to the unit entitlement of the Strata Lot as shown on Form 1 (10700 Block of West Coast Road)
 - b) Zoning and Official Community Plan Amendment Application RZ000284 Section 4, Renfrew District, Except Those Parts in Plans 427R, 23879, VIP68644, VIP79213, VIP80549, VIP82411, EPP69011 and EPP117093 (12036 West Coast Road)
- 8. Staff Report
 - a) Staff News
- 9. New Business
 a) Review of Bylaw No. 3623, Recreation Services and Facilities Fees and Charges
- 10. Next Meeting: May 28, 2024
- 11. Adjournment



Minutes of a Meeting of the Juan de Fuca Electoral Area Parks and Recreation Advisory Commission Held Tuesday, March 26, 2024, at the Juan de Fuca Local Area Services Building, 3 – 7450 Butler Road, Otter Point, BC

PRESENT: S. Jorna (Chair), V. Braunschweig, T. Guenard, C. Lacroix, S. McAndrews, S. McKay, P. Sloan, Director A. Wickheim
 Staff: D. Closson, Manager, Juan de Fuca Community Parks and Recreation; W. Miller, Recorder
 PUBLIC: 1

The meeting was called to order at 3:00 pm.

1. Territorial Acknowledgement

The Chair provided a Territorial Acknowledgement.

2. Approval of the Agenda

MOVED by Commissioner Braunschweig, **SECONDED** by Commissioner McAndrews that the agenda be approved, as amended, to add Capital Plan Amendment – Active Transportation Network Plan under New Business.

3. Adoption of Minutes from the Meeting of February 27, 2024

MOVED by Director Wickheim, **SECONDED** by Commissioner Braunschweig that the minutes from the meeting of February 27, 2024, be adopted.

4. Chair's Report

The Chair reported that he will be presenting on behalf of the Juan de Fuca Community Trails Society.

5. Director's Report

The Director reported that he met with Ravi Parmar, MLA, Langford-Juan de Fuca, and Dan Coulter, Minister of State for Infrastructure and Transit, on March 25, 2024, as part of the BC Active Transportation Infrastructure Grants Program public announcement. Active transportation and accessibility opportunities were discussed including proposed accessibility improvements at Fishboat Bay Park and bike facilities at the 17 Mile park and ride.

6. Commissioner Reports

East Sooke – Seagirt Ponds

- the archaeological assessment of the park appears to be in progress as members from the Seagirt Ponds Preservation Society happened upon representatives from T'Sou-ke Nation, as well as the archaeological contractor
- a volunteer work party will be scheduled to address Daphne removal

Don Closson confirmed that staff would arrange for biomass removal.

East Sooke – Copper Mine

- it was reported that an inquiry was received from a member of the public questioning if a park permit grants exclusive use of the park
- it was reported that a comment was received from another member of the public regarding park users using the parking at the community hall, which can be an issue when there is an event at the hall

Don Closson reported that a park permit does not imply or allow exclusive use of a park; however, portions of a park can be portioned off for a private event or function, such as a picnic shelter.

Commission discussion ensued regarding opportunities to improve parking at Copper Mine Park including removing brush and laying gravel on the road right-of-way to promote forward parking along Copper Mine Road.

Don Closson stated that he was not aware of any parking issues and that he is available to discuss the matter further with the member of the public.

Shirley – Sheringham Point Trail

- three large trees have fallen and small tree cutting work requires clean up

Don Closson reported that staff will address the trail this spring.

<u>Shirley – Priest Cabin</u>

- support was forwarded for installation of signage to mark the junction to the Matterhorn

Don Closson reported that staff are still working on the full sign package.

7. Delegation - Juan de Fuca Community Planning

 a) Subdivision Application SU000711 & SU000756 - That Part of Section 17, Otter District, Lying East of Otter Point Road, Except Parcel C (DD 43782I) and Except Parts in Plans 3054 and 17721

Don Closson spoke to the staff memo provided by Community Planning regarding a referral received from the Ministry of Transportation and Infrastructure for a 6-lot conventional subdivision application (SU000711) and a subsequent 4-lot bare land strata subdivision application (SU000756) at 3542 Otter Point Road. The Commission considered the rezoning application submitted to permit subdivision at its meeting of July 20, 2019. At that meeting, the Commission recommended support of the rezoning if a trail connecting Wieland Road is provided at the time of subdivision.

The landowner proposes to meet section 510 of the *Local Government Act* by constructing a trail that connects through Wieland Road, on a portion of land that will become a part of the public right-of-way.

It was confirmed that the agent for the application was present.

Don Closson responded to questions from the Commission advising that the CRD would:

- allow for trail crossing by the applicant for industrial purposes
- be responsible for trail construction within the Watercourses and Wetlands Areas Development Permit Area

- be responsible for landscaping except that larger cleared areas will be allowed to regenerate naturally

The agent stated that the industrially zoned lots are designated an Industrial Development Permit Area and, as such, a degree of screening will be required.

MOVED by Commissioner Braunschweig, **SECONDED** by Commissioner McKay that the Juan de Fuca Electoral Area Parks and Recreation Advisory Commission recommends to the Juan de Fuca Land Use Committee that a trail be constructed to JdF Community Parks and Recreation standards for the proposed 6-lot subdivision (SU000711) and 4 lot bare land strata subdivision (SU000756) of That Part of Section 17, Otter District, Lying East of Otter Point Road, Except Parcel C (DD 43782I) and Except Parts in Plans 3054 and 17721, as outlined in the proposal submitted by the landowner, dated March 14, 2024.

CARRIED

The Vice Chair assumed the position of Chair.

8. Presentation

a) Juan de Fuca Community Trails Society – Boneyard Recreation and Wilderness Reserve

Sid Jorna spoke on behalf of the Juan de Fuca Community Trails Society (JDFCTS) regarding an initiative to establish a recreation and wilderness reserve, connecting Butler Main to Sooke River and DeMamiel Creek to Leech River.

Maps and photos were highlighted.

Sid Jorna advised that the proposed Boneyard Recreation and Wilderness Reserve would provide habitat protection and exceptional outdoor recreation opportunities. It was further advised that the initiative has been presented to the Victoria Natural History Society and that the JDFCTS will be presenting next to The Land Conservancy of BC.

The Chair returned to presiding the meeting.

9. Staff Reports

a) Staff News

Don Closson provided an overview of the report. Additional information points were provided on the following items:

Priest Cabin

- photo of installed signage highlighted
- CRD Real Estate has contacted the owner of Lot 26 to initiate renewal of the maintenance access agreement over the lot

Kemp Lake Fishing Dock – Chubb Road Location

- the Water License approval document has been signed by the CRD and is now with the Province for final approval
- a garbage bin will be placed at the Manatu Road access and the Chubb Road access

Butler Road Park Improvements

- photos of the information sign and picnic table install highlighted

William Simmons

- photos of sign updates highlighted

The Park – Port Renfrew

- the contractor for the archaeological work has been hired
- archaeological work at The Park will be done before commencing work at Lot 64
- the work will be done in concert with the Pacheedaht First Nation

Fishboat Bay

Staff to arrange a site visit in April to review proposed improvements.

Admiral's Forest

Don Closson confirmed that staff will respond to the report of needed bridge repairs.

Wieland Road Trail Project

- trail work within the Watercourses and Wetlands Areas Development Permit Area will commence after the work related to the subdivision application is complete
- there is opportunity to connect Wieland Road Trail to other road rights-of-way not currently held under a Licence of Occupation

Recreation Program (Karate – East Sooke)

- funding support will be provided to replace the fall mat for the program offered at the East Sooke Community Hall
- the mat will remain the property of the CRD

Port Renfrew Community Hall

- Community Work Fund (CWF) support is being sought to complete a condition assessment
- minor repairs will be completed in the interim

Parking Lot Grading

- photos of the work completed at William Simmons highlighted

Commission discussion ensued regarding opportunity to increase wildlife awareness/precautions in community parks.

10. New Business

a) Animals in Community Parks

Commission comment was forwarded regarding the increase of dogs in the community since COVID-19 and reports of negative dog encounters impacting the enjoyment of community parks.

Don Closson read aloud the regulations for animals in community parks as prescribed by the Community Parks Regulations, Bylaw No. 3795. It was confirmed that Bylaw No. 3795 does not require dogs to be leashed and that park regulations are generally established through a management plan at the time of park establishment.

Staff reported that the Animal Regulation and Impounding Bylaw, Bylaw No. 1465, addresses dangerous animals and that reports of dangerous animals can be reported to CRD Bylaw Enforcement. Staff further reported that a kennel licence is required for keeping more than 4 dogs and that a property's zoning must permit kennel use.

Commission discussion ensued regarding opportunity to decrease negative dog encounters in community parks. Commission comment was forwarded noting that CRD Regional Parks has implemented Dog Management Policy Framework.

b) Capital Plan Amendment – Active Transportation Network Plan

Don Closson advised that the Commission supported making application to the British Columbia Active Transportation Infrastructure Grants Program to support the creation of an Active Transportation Network Plan (ATNP) for the Juan de Fuca Electoral Area at its meeting of September 26, 2023. The application for the ATNP has been approved. To support the project moving forward, a motion is required from the Commission to amend the Capital Plan for 2024.

MOVED by Director Wickheim, **SECONDED** by Commissioner McAndrews that the Juan de Fuca Electoral Area Parks and Recreation Advisory Commission recommends that the Capital Plan for 2024 be amended to reflect the addition of the Active Transportation Network Plan.

CARRIED

11. Next Meeting

April 23, 2024

12. Adjournment

The meeting adjourned at 5:03 pm.

Sid Jorna, Chair

Wendy Miller, Recorder



REPORT TO THE JUAN DE FUCA LAND USE COMMITTEE MEETING OF TUESDAY, MARCH 19, 2024

<u>SUBJECT</u> Zoning Bylaw Amendment Application for the subject properties between Shirley and Jordan River described as:

- Parcel A (DD 104752I) of District Lot 745, Renfrew District; PID: 009-594-159
- Parcel B (DD52657I) of District Lot 745, Renfrew District; PID: 009-594-183
- District Lot 175, Renfrew District; PID: 023-414-308
- Strata Lot 13 of Section 76 and District Lot 745, Renfrew District, Strata Plan VIS4766 together with an interest in the common property in proportion to the unit entitlement of the Strata Lot as shown on Form 1; PID: 024-486-914

ISSUE SUMMARY

The landowner has applied to rezone the subject property from the Forestry (AF) and Resource Land (RL) zones to a new Wilderness Campground (WC) zone.

BACKGROUND

The subject properties are located north of West Coast Road between Shirley and Jordan River (Appendix A) and zoned Forestry (AF) and Resource Land (RL) in the Juan de Fuca Land Use Bylaw, 1992, Bylaw No. 2040. The lands are designated Coastal Upland (CU) in the Shirley-Jordan River Official Community Plan (OCP), Bylaw No. 4001. Lands adjacent to the subject property are zoned AF to the east; AF, Intensive Commercial Recreation (CR-3), and Rural A to the west; RL to the north; and AF on the south side of West Coast Road.

The subject property is comprised of four parcels accessed from both Cedar Coast Drive and West Coast Road. The total estimated land area is 170.8 ha and extends roughly 1.7 km from West Coast Road to the most northern property line. The subject property is partially within the Shirley Fire Protection local service area and portions of the land are designated as Steep Slope, Sensitive Ecosystem, and Riparian development permit areas.

The landowner has submitted an application to amend Bylaw No. 2040 by removing the lands from the AF and RL zones (Appendix B) and adding them to a new Wilderness Campground (WC) zone (Appendix C) for the purpose of establishing a commercial wilderness campground with a total of 20 campsites over the 170.8 ha area (Appendix D).

The application was previously considered by the Juan de Fuca Land Use Committee (LUC) at the May 16, 2023, meeting (Appendix E). At that time, the LUC passed a motion that the application not proceed for referral until the applicant had provided additional information including an environmental report, a report on surface and ground water impacts if the proposed campground use should be serviced by a well or nearby creek, and clarification regarding access and site servicing.

The applicant has now submitted an environmental report (Appendix F), as well as access and servicing route plans (Appendix G), which identify that existing roads will be improved for accessibility. The landowner has also clarified that the proposed campground use will be serviced by commercial water delivery and waste-sewerage removal companies, rather than utilizing local land and resources. Furthermore, the landowner has applied for an extension of the fire protection local service area (Bylaw No. 4574) to include one of the subject properties.

Based on the information provided by the applicant, staff have prepared Bylaw No. 4550 for consideration (Appendix H).

ALTERNATIVES

Alternative 1

That staff be directed to refer proposed Bylaw No. Bylaw No. 4550, "Juan de Fuca Land Use Bylaw, 1992, Amendment No. 160, 2023" to the Shirley-Jordan River Advisory Planning Commission, appropriate CRD departments, First Nations and the following external agencies for comment: Pacheedaht First Nation **T'Sou-ke First Nation** BC Hydro **BC** Parks **District of Sooke** Island Health Ministry of Forests - Archaeology Branch Ministry of Forests - Water Protection Section Ministry of Land, Water and Resource Stewardship Ministry of Transportation & Infrastructure RCMP Sooke School District #62 Alternative 2

That proposed Bylaw No. 4550 not proceed.

IMPLICATIONS

Legislative Implications

The Advisory Planning Commissions (APCs) were established to make recommendations to the LUC on land use planning matters referred to them related to Part 14 of the *Local Government Act (LGA)*. Staff recommend referring proposed Bylaw No. 4550 to the Shirley-Jordan River APC.

Should the proposal proceed, a public hearing pursuant to Part 14, Division 3 of the *LGA* will be required subsequent to the amendment passing second reading by the CRD Board. Property owners within 500 m of the subject property will be sent notice of the proposed bylaw amendment and a public hearing will be advertised in the local paper and on the CRD website.

Regional Growth Strategy Implications

Section 445 of the *LGA* requires that all bylaws adopted by a regional district board after the board has adopted a regional growth strategy (RGS) be consistent with the RGS. In accordance with CRD policy, where a zoning bylaw amendment that applies to land within the Shirley-Jordan River OCP area is consistent with the OCP, it does not proceed to the CRD Board for a determination of consistency with the RGS. Staff are of the opinion that the proposed amendment is consistent with the policies of the Shirley-Jordan River OCP.

First Nations Implications

First Nations communities continue to live in lands that encompass the subject property for more than 10,000 years prior to contact with European nations. The CRD pursues enhancement of reciprocal engagement and procedures with First Nation communities towards advancing reconciliation, including but not limited, to the application referral process. The subject property is located within the traditional territory of the Pacheedaht and T'Sou-ke First Nations and each nation will be invited to participate in the land use review process to better inform consideration of the proposal.

Land Use Implications

The landowner has submitted an application to establish a commercial wilderness campground with a total of 20 campsites over four parcels with a total area of 170.8 ha (1 campsite per 8.5 ha).

The Shirley-Jordan River OCP designates the subject property as Coastal Upland (CU), which

consists primarily of parcels enrolled in the Private Managed Forest Lands (PMFL) program and supports the continued use of those land for forestry activities. If lands have been removed from the PMFL program, then uses such as low-impact recreation and low-impact tourism are supported. Community parks, single-family residential, and agriculture are also supported in this land use designation.

Three of the four subject parcels are zoned AF, which specifies a minimum parcel size of 4 ha. The fourth parcel is zoned RL, which has a minimum parcel size of 120 ha. The AF and RL zones allow for similar uses, with the exception of *resource extraction* and *agriculture*, which are specifically consigned to the RL zone. Staff are of the opinion that the proposed development and the permitted uses listed in the proposed WC zone of Bylaw No. 4550 may be considered in alignment with the Coastal Uplands Land Use designation and Shirley-Jordan River OCP policies; however, the OCP does not define low-impact tourism. The impact from the proposed development can be determined through the referral process and consideration of broader OCP policies and objectives.

The southernmost subject property is Lot 13 of strata VIS4766 (Fishboat Bay), which is zoned AF and was created under the parcel area averaging provisions of the *Bare Land Strata Regulation* of the *Strata Property Act*. The parcel is the subject of covenant EN21276, which is registered in favour of Capital Regional District. The covenant prohibits subdivision and the construction or placement of structures including fencing. Staff are of the opinion that should the zoning amendment be supported, the covenant would require an amendment to allow the camping use in the areas indicated on the applicant's site plan. Restrictions on subdivision specified within the covenant should remain in order to maintain the lot averaging of the strata.

The environmental report provides an inventory of natural hazards, sensitive ecosystems, riparian areas, steep slopes, local wildlife, ecology, and the land areas that were impacted by prior forestry activities. The report emphasized that the proposed level of development is very low and that potential environmental impacts are not anticipated. For future development, the implementation of Fire Smart practices is recommended, such as a 1.5 m non-combustible buffer for buildings and structures and a ~30 m non-combustible or managed vegetation area around each campsite. While the WC zone proposed in Bylaw No. 4550 stipulates a separation distance for campsites, buildings, and structures, additional zoning regulations can be considered during the referral process. Furthermore, should proposed Bylaw No. 4550 proceed, future works involving land clearing and building construction would be regulated through the development and building permit processes.

Should proposed Bylaw No. 4550 proceed, the new WC zone would permit one camping space per 8.5 ha with a minimum 20 m separation distance between each site, as well as continued silviculture, residential, and home-based business uses. The minimum proposed parcel size of 8 ha has been calculated to reflect the average parcel size of the total area of the lands and the minimum lot size specified by the existing AF and RL zones. Staff recommend referral to the Shirley-Jordan River APC, CRD departments, First Nations and external agencies.

CONCLUSION

The purpose of Bylaw No. 4550 is to amend Bylaw No. 2040 by removing the subject property from the Forestry (AF) and Resource Land (RL) zones and adding them to a new Wilderness Campground (WC) zone. In order to permit the proposed campsite use on Strata Lot 13, Plan VIS4766, an amendment to covenant EN21276 should be completed prior to bylaw adoption. Staff have prepared proposed Bylaw No. 4550 and recommend referral to the Shirley-Jordan River APC, First Nations, CRD departments and external agencies for comment. All comments received will be brought back to the Land Use Committee. At that time, the Committee may consider a recommendation for first and second readings.

RECOMMENDATION

That staff be directed to refer proposed Bylaw No. Bylaw No. 4550, "Juan de Fuca Land Use Bylaw, 1992, Amendment No. 160, 2023" to the Shirley-Jordan River Advisory Planning Commission, appropriate CRD departments, First Nations and the following external agencies and for comment: Pacheedaht First Nation T'Sou-ke First Nation BC Hydro BC Parks District of Sooke Island Health Ministry of Forests - Archaeology Branch Ministry of Forests - Water Protection Section Ministry of Forests - Water and Resource Stewardship Ministry of Transportation & Infrastructure RCMP

Sooke School District #62

Submitted by:	lain Lawrence, RPP, MCIP, Senior Manager, Juan de Fuca Local Area Services
Concurrence:	Kevin Lorette, P.Eng, MBA, General Manager, Planning & Protective Services

ATTACHMENTS

Appendix A: Location, Zoning, and DPA Map

- Appendix B: Current Forestry (AF) and Resource Land (RL) Zones
- Appendix C: Proposed Wilderness Campground Zone WC
- Appendix D: Concept Plan and Emergency Evacuation Plan
- Appendix E: LUC Meeting Minutes, May 16, 2023
- Appendix F: Environmental Review, prepared by Steve Toth, ASct, R.P. Bio., December 20, 2023
- Appendix G: Visitor Access and Servicing Route Plans
- Appendix H: Proposed Bylaw No. 4550



Appendix A: Location, Zoning, and DPA Map

Appendix B: Current Forestry (AF) and Resource Land (RL) Zones

Schedule "A" of Capital Regional District Bylaw No. 2040 Juan de Fuca Land Use Bylaw

3.0 FORESTRY ZONE - AF

3.01 Permitted Uses

3.03

3.04

3.05

3.06

3.07

Height

Lot Coverage

Yard Requirements

Buildings

Maximum Size of for Residential

In addition to the uses permitted by Section 4.15 of Part 1 of this Bylaw, the following uses and no others shall be permitted in the Forestry AF Zone:

- (a) Silviculture except within 300m of a highway;
- (b) Offices, mechanical shops, fuel storage, and storage buildings accessory to mining or silviculture;
- (c) One-family dwelling;
 (d) Home Based Business Categories One, Two and Three; Bylaw 3705
 (e) Two Boarders or lodgers;
 (f) Secondary Suite pursuant to Part 1, Subsection 4.19; Bylaw 3849
 (g) Detached Accessory Suite pursuant to Part 1, Subsection 4.20. Bylaw 3849
- 3.02 <u>Minimum Parcel Size for Subdivision</u> The minimum lot size is 4ha; <u>Purposes</u>
 - Density One one-family dwelling per lot is permitted.

One secondary suite or one detached accessory suite per lot is permitted. Bylaw 3849

Maximum height shall be 11m.

50

Maximum lot coverage shall be 10 percent.

Provided applicants having either met the Sewerage System Regulation (e.g., a filing) or acceptance by VIHA via referral. Bylaw 3705

- On lots of less than 1ha in area, residential buildings and structures shall not exceed a Floor Area Ratio of 0.45 or a Total Floor Area of 418m², whichever is less;
- On lots of 1ha or more in size, residential buildings and structures shall not exceed a Floor Area Ratio of 0.45.

For all structures, the front, side, rear and flanking yards shall be a minimum of 15m. Bylaw 3849

Schedule "A" of Capital Regional District Bylaw No. 2040 Juan de Fuca Land Use Bylaw

1A.0 RESOURCE LAND ZONE - RL

1A.01 Permitted Uses

In addition to the uses permitted by Part 2, Schedule A of this bylaw, the following uses and no others shall be permitted in the Resource Land RL Zone:

Principal Uses:

- (a) Residential:
- (b) Resource Extraction; (c) Agriculture.

Accessory Uses:

- (d) Home Based Business Categories One, Two and Three;
- (e) Secondary suite or detached accessory suite; and
- (f) Buildings or structures accessory to the above uses pursuant to Part 1, Subsection 4.01.

Local government land use regulations may not be applicable to private managed forest lands pursuant to Part 3, Section 21 of the Private Managed Forest Land Act.

1A.02 Minimum Parcel Size for Subdivision Purposes

- (a) The minimum parcel size for subdivision purposes is 120 ha;
- (b) For Section 946(4) of the Local Government Act purposes, the minimum parcel size of the remainder parcel is 120 ha where lands have been removed from Private Managed Forest Land status.

1A.03 Density Provisions

- (a) One single-family dwelling;
- (b) One secondary suite or one detached accessory suite.

1A.04 Height

Maximum height of principal buildings shall be 9 m.

1A.05 Maximum Size of Buildings

(a) Provided that percolation and septic field requirements are met pursuant to the Sewerage System Regulation, principal buildings and structures shall not exceed a Total Floor Area of 418 m².

1A.06 Yard Requirements

- (a) Front yards shall be a minimum of 7.5 m;
- (b) Interior and exterior side yards shall be a minimum of 15 m;
- (c) Rear yards shall be a minimum of 15 m.
- 1A.07 Yard Requirements for Agriculture and Agricultural Buildings Adjacent to Non-Farm Parcels

Notwithstanding the above, setbacks for agricultural uses and agricultural buildings are as follows:

- (a) 30 m of a front parcel line;
- (b) 15 m of a side parcel line; and
- (c) 15 m of a rear parcel line.

CRD Bylaw No. 2040

Consolidated for Convenience November 2021

Bylaw 3759

Bylaw 4413

Appendix C: Proposed Wilderness Campground Zone – WC

22A.0 WILDERNESS CAMPGROUND ZONE - WC

22A.01 Permitted Uses

In addition to the uses permitted by Section 4.15 of Part 1 of this Bylaw, the following uses and no others shall be permitted in the Wilderness Campground (WC) zone:

Principle uses:

- (a) One-family dwelling;
- (b) Camp ground;
- (c) Silviculture.

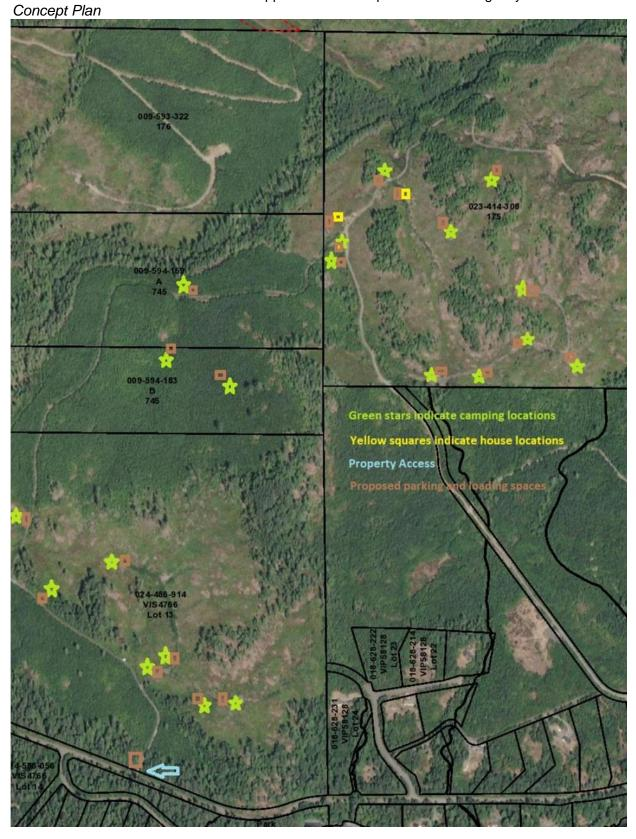
Accessory uses:

- (d) Home Based Business Categories One, Two and Three;
- (e) Secondary Suite pursuant to Part 1, Subsection 4.19;
- (f) Detached Accessory Suite pursuant to Part 1, Subsection 4.20.
- 22A.02 <u>Minimum Lot Size for Subdivision</u> <u>Purposes</u>
- 22A.03 Number of Residential Units
- 22A.04 Height
- 22A.05 Lot Coverage
- 22A.06 Density

22A.07 Setback Requirements

22A.08 Separation Space

- (a)The minimum lot size for subdivision purposes is no less than 8 ha.
- (a) One dwelling unit per lot is permitted.
- (a)Maximum height shall be 11 m.
- (a) Maximum lot coverage shall be 10 percent.
- (a)One camping space per 8.5 ha;
- (b) Individual camping spaces shall be a maximum of 400 m².
- (a) All campsites, buildings, and structures, must be setback a minimum of 15m from every parcel line and watercourses.
- (a) All campsites, buildings, and structures must be separated by a minimum of 20m measured from the outside surface of the nearest exterior wall of a building or structure; and the outermost edge of an area cleared of trees and other vegetation for a campsite, or other outdoor uses.



Appendix D: Concept Plan and Emergency Evacuation Plan

Emergency Evacuation Plan

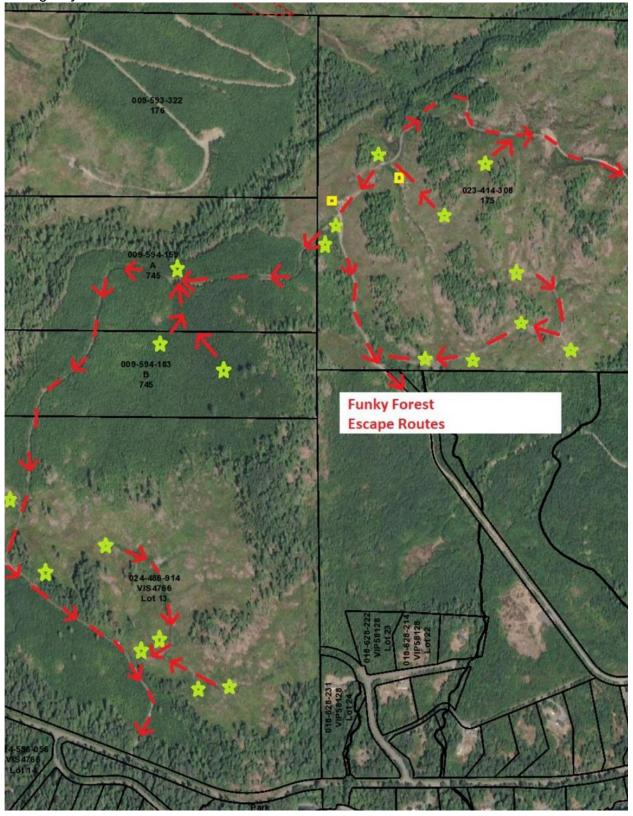


Image of proposed campsite platforms



Appendix E: May 16, 2023, LUC Meeting Minutes

7. Zoning Amendment Application

a) RZ000282 – Parcel A (DD 104752I) of District Lot 745, Renfrew District; Parcel B (DD52657I) of District Lot 745, Renfrew District; District Lot 175, Renfrew District; and Strata Lot 13 of Section 76 and District Lot 745, Renfrew District, Strata Plan VIS4766 together with an interest in the common property in proportion to the unit entitlement of the Strata Lot as shown on Form 1 (10700 Block of West Coast Road) Darren Lucas spoke to the staff report for the application to rezone the subject property from the Forestry (AF) and Resource Land (RL) zones to a new Wilderness Campground (WC) zone.

The subject property map, concept plans and proposed Bylaw No. 4550 were highlighted.

Attention was directed to the four submissions received and circulated in the supplementary agenda.

Staff confirmed that the applicant was present.

Applicant comments included:

- campsites are fully intended to be walk-in with road access provided for clients with mobility restrictions and for campsite servicing related to water delivery and portable toilet servicing
- proposed campsites would be gravel with steel fire rings sited away from vegetation
- a water license application is in progress and pre-application comment was sought from the past and present fire chiefs of the Shirley Volunteer Fire Department

The Chair opened the floor to comments from the public regarding the proposal.

Public attendee comments included:

- specific concern regarding rezoning of Strata Lot 13, Strata Plan VIS4766 and modification of Covenant EN21276 to permit campground use on that lot
- concern regarding the proposal's impact on designated Steep Slope, Sensitive Ecosystem, and Riparian Development Permit Areas, as well as unmapped creeks
- support for the applicant hosting a public information meeting in the in the community before the proposal moves any further forward
- support for requesting more information and submission of professional assessments for consideration of by the LUC and prior to the proposal being referred to external agencies and to the Shirley – Jordan River APC

PPSS-35010459-3095

Juan de Fuca Land Use Committee Meeting Minutes May 16, 2023

LUC discussion ensued regarding requiring Qualified Professional reports for consideration by the LUC prior to referring the proposal to agencies and to the Shirley – Jordan River APC.

MOVED by Dale Risvold, **SECONDED** by Anna Russell that zoning amendment application RZ000282 not proceed until the applicant provides more information including an environmental report, a water report and clarity regarding on-site service routes intended for water delivery, portable toilet servicing and for guests with mobility issues.

CARRIED

3

8. Adjournment

The meeting adjourned at 8:36 pm.

Chair

Appendix F: Environmental Review, prepared by Steve Toth, ASct, R. P. Bio., December 20, 2023

Environmental Review of PID # 024-486-914, 009-594-183, 009-594-159 & 023-414-308, Shirley, B.C.



Prepared for: Funky Forest Inc. 10700 W Coast Rd, Shirley, BC V9Z 1G8 Prepared by: S.P. Toth, AScT, R.P.Bio. **Toth and Associates Environmental Services** 6821 Harwood Drive Lantzville, B.C. VOR 2H0

December 20, 2023



Toth and Associates Environmental Services

6821 Harwood Drive, Lantzville, B.C. V0R 2H0 Tel: (250) 390-7602 E-mail: stoth@shaw.ca

TABLE OF CONTENTS

1.0	IN	TRODUCTION	
1.1	PR	OPOSED DEVELOPMENT	1
2.0	M	ETHODS	1
2.1	BA	CKGROUND INFORMATION REVIEW	2
4.0		ESULTS	
4.1	BA	CKGROUND INFORMATION REVIEW	2
	4.1.1	Sensitive Ecosystems	2
	4.1.2	Riparian Areas	3
	4.1.3	Steep Slopes	
	4.1.4	Rare Species and Ecological Communities	4
4.2	FIE	LD ASSESSMENT	7
	4.2.1	Environmentally Sensitive Areas	7
	4.2.2	Rare Species	7
	4.2.3	Forest Cover	
4.3	WI	LDLIFE HABITAT VALUES AND WILDLIFE SPECIES	
	4.3.1	Bird use	8
	4.3.2	Mammals	8
	4.3.3	Herptiles	8
	4.3.4	Habitat Values	
4.4	W	ATERCOURSES	14
4.5	W	ATERCOURSE SETBACKS	14
5.0	D	SCUSSION & RECOMMENDATIONS	14
5.1		SESSMENT OF PROPOSED CAMPSITES	
6.0		DNCLUSION	
7.0	RF	FERENCES	

LIST OF TABLES

Table 1.	List of potential rare animal species	5
Table 2.	List of potential rare plant species	5
Table 3.	List of potential rare ecological communities	5

LIST OF FIGURES

Figure 1.	DEM Hillshade overlaid on the subject properties with DPA polygons.	9
Figure 2.	May 2021 air photo with 2014 Mature Forest DPA polygons and remaining Mature Forest poly	gons10
Figure 3.	January 2023 air photo with forest cover polygons	11
Figure 4.	July 2016 air photo showing post-2015 logged areas and Riparian DPA polygons	12
Figure 5.	January 2023 air photo with Steep Slope DPAs and proposed campsites	13
Figure 6.	January 2023 air photo with proposed campsites and suggested alternate campsite locations	17

LIST OF PHOTOGRAPHS

Photograph 1.	October 26, 2023. View through shrub stage regenerating forest to Mature Forest on so	outh
facing	rock outcrop	19
Photograph 2.	View through shrub stage (logged 2015) regenerating forest to Mature Forest	19
Photograph 3.	Another view of typical forest cover in areas logged in 2015.	20
Photograph 4.	View of 18 year old closed canopied forest cover typical of areas logged in 2004 / 2005	20
Photograph 5.	View of Jacob Creek	21
Photograph 6.	View of steep ravine side slope above Jacob Creek.	21
Photograph 7.	View from top of ravine to Jacob Creek	21

Toth and Associates Environmental Services

1.0 INTRODUCTION

Toth and Associates Environmental Services were retained by Funky Forest Inc. to conduct an environmental review for a proposed rezoning / Official Community Plan (OCP) amendment of 4 parcels (the subject properties) consisting of approximately 171 ha / 422 acres of forest lands in Shirley, BC.

The subject properties are within the Juan de Fuca Electoral Area of the Capital Regional District (CRD) and lie within the Shirley – Jordan River OCP area. The subject properties have development permit areas (DPAs) designated on them for Riparian, Sensitive Ecosystems and Steep Slope DPAs and are within a Development Approval Information Area. The western 3 properties are zoned AF (Forestry), while the northeast property is zoned RL (Rural Resource).

A field survey of the subject properties was conducted on October 26, 2023 by Steve Toth, AScT, R.P.Bio.

1.1 Proposed Development

The proposed development includes a rezoning / OCP Bylaw amendment application to a new Wilderness Campground (WC) zone to allow for low density campsites and two house sites. It is our understanding that the new WC zone would permit one camping space per 8.5 ha with a 20 m separation distance between each site, as well as continued silviculture, residential, and home-based business uses.

2.0 METHODS

Review methods included consideration of the requirements of the Juan de Fuca Development Approval Information Bylaw (No. 3, 2019), the Shirley – Jordan River OCP (Bylaw No. 4001, 2018), methods and guidelines outlined the Environmental Objectives, Best Management Practices and Requirements for Land Developments (MELP 2001), and Develop With Care, 2014 - Environmental Best Management Practices for Urban and Rural Land Development in British Columbia. Forest values were described and defined within the context of the biogeoclimatic ecosystem classification system (BEC) using methodologies for classification to the site series level described in Land Management Handbook No. 28 (MOF 1994). Ecosystem descriptions were based on those outlined in the Field Manual for Describing Terrestrial Ecosystems (MELP, MOF, 1998).

Habitat values were assessed throughout the property. Physiographic feature descriptions included estimates of slope gradient, aspect, slope position, slope shape, micro-topography and exposure.

Species of vascular plants and byrophytes occurring on the property were recorded and cover classes based on visual estimates were assigned to each species. Total cover for each stratum, as described in Land Management Handbook No. 25 (MOF 1998), were recorded (A - Trees; B - Shrubs; C - Herbs; D - Mosses/Seedlings).

Additional features assessed included: wind damage, evidence of fire and historic logging, susceptibility to fire/wind damage, geologic features, surface water features and drainage patterns.

Forest community composition and structure was qualitatively assessed to determine the suitability in providing habitat features of value to known or potential wildlife species.

2.1 Background Information Review

Maps and air photos of the subject properties were obtained from the Capital Regional District's (CRD's) Regional Map (https://maps.crd.bc.ca/Html5Viewer/?viewer=public), the Shirley – Jordan River OCP (Bylaw No. 4001, 2018) Google Earth©, the BC IMAP website (https://maps.gov.bc.ca/ess/hm/imap4m/) and the LIDAR BC website¹.

The B.C. Conservation Data Centre's (CDC) map site² was reviewed for documented occurrences of rare species in the area of the subject property. The B.C. Species and Ecosystems Explorer database (https://a100.gov.bc.ca/pub/eswp/search.do) was searched for red (endangered) and blue listed (special concern) species with potential to occur on the property. The search was restricted to a specified area of interest centered on the subject properties measuring approximately 40 km².

The CRD's website (https://www.crd.bc.ca/) was visited to review the Shirley - Jordan River OCP and Juan de Fuca Development Approval Information Bylaw, as well as to determine zoning, DPAs, air photos and topographic mapping. The Community Mapping Network's website (https://cmnbc.ca/) was visited to determine if any Sensitive Ecosystems or documented wildlife trees occur within or nearby the subject properties. The BC Habitat Wizard (https://maps.gov.bc.ca/ess/hm/habwiz/) site was reviewed for watercourse information.

4.0 RESULTS

DPAs are designated on the property and include Sensitive Ecosystems, Steep Slopes and Riparian Areas (Figure 1). It is our understanding that the Sensitive Ecosystems were identified by the Sensitive Ecosystem Inventory (SEI) for the Shirley/Jordan River Electoral Area in 2014 (Madrone Environmental Services Ltd., September 2014) and included Mature Forests and Riparian Areas.

Existing mapped watercourse locations were refined based on DEM Hillshade mapping and additional watercourses were added where the Hillshade mapping indicated the presence of drainages.

4.1 Background Information Review

4.1.1 Sensitive Ecosystems

Sensitive Ecosystem DPA polygons were digitized from Schedule E of the Shirley-Jordan River OCP and from the CRD's Regional Map onto Google Earth. The Sensitive Ecosystem DPA polygons identified by Madrone are associated with Mature Forests and cover approximately 55.55 ha (32.5%) of the subject properties.

¹ https://governmentofbc.maps.arcgis.com/apps/MapSeries/index.html?appid=d06b37979b0c4709b7fcf2a1ed458e03

² https://maps.gov.bc.ca/ess/hm/cdc/.

Toth and Associates Environmental Services

Mature Forest is defined in Madrone's SEI report as 80 - 250 years of age. Our comparison of the Mature Forest polygons mapped by Madrone in 2014 and Mature Forest areas shown on more recent air photo imagery indicates that the vast majority of the Mature Forest polygons mapped by Madrone were logged in 2015 (Figure 2).

The Vegetated Land Cover layer on BC IMAP did not provide forest cover age information for the subject properties; therefore we have mapped the approximate forest cover age / logging history for the subject properties based largely on air photo interpretation (Figure 3).

4.1.2 Riparian Areas

Riparian DPA polygons were digitized from Schedule D of the Shirley-Jordan River OCP and from the CRD's Regional Map onto Google Earth. Riparian DPA polygons are primarily associated with Jacob Creek and the headwaters of Swallow Creek and cover approximately 21.89 ha (12.8%) of the subject properties (Figure 4).

The Riparian DPA includes all lands entirely or partially within a riparian assessment area as defined by the provincial *Riparian Areas Protection Regulation* (RAPR). Therefore it is our interpretation that if a watercourse does not have a riparian assessment area as defined by the RAPR, the Riparian DPA would not apply to it.

The RAPR applies to any freshwater watercourse that either provides, or flows to freshwater fish habitat. If a watercourse does not sustain fish populations or flow to downstream freshwater fish habitat the RAPR does not apply to the watercourse, and therefore there would not be a "riparian assessment area" associated with the watercourse.

Under the RAPR the riparian assessment area consists of a 30 m strip on each side of a stream, as measured from the stream boundary (high water mark). If a stream is in a ravine, the riparian assessment area for the stream consists of the following areas, as applicable:

- a) if the ravine is less than 60 m wide, a strip on each side of the stream that is measured from the stream boundary to a point that is 30 m beyond the top of the ravine bank;
- b) if the ravine is 60 or more metres wide, a strip on each side of the stream that is measured from the stream boundary to a point that is 10 m beyond the top of the ravine bank.

In the Riparian DPA, no development permit will be required for the following:

- a) Development where a QEP submits a report or provides certification acceptable to the CRD that the proposed development is located outside a riparian assessment area and the Riparian DPA. In the case of a subdivision, the entire plan of subdivision must be outside a riparian assessment area and the Riparian DPA.
- b) External alterations, including adding an additional storey, that are entirely within the existing building footprint, provided that established driveways are used and there is no clearing of land.
- c) Gardening and yard maintenance activities, such as lawn mowing, pruning and minor soil disturbances that do not alter the general contours of the land, within an existing landscaped area.
- d) Removal of trees that threaten the immediate safety of life and buildings, provided that such trees are deemed hazardous by a QEP.
- e) Removal of non-native, invasive species subject to the prior provision and acceptance by the CRD of report by a QEP.

Toth and Associates Environmental Services

- f) Watercourses that have been determined to be non-fish bearing by a QEP.
- g) Public trails may be developed in the Riparian DPA, but not within a SPEA.
- h) Public trails may only be developed in the Riparian DPA if a QEP has determined that the trail will not have a detrimental impact on the riparian assessment area, including the SPEA.

In addition to these exemptions, we have been instructed by the provincial RAPR Coordinator that submission of a RAPR report for proposed rezoning applications is not required, as rezoning is not considered "development" under the RAPR. Submission of a RAPR report to the province would be required for future campsite development if any of the development activities are located within a "riparian assessment area".

4.1.3 Steep Slopes

The Steep Slope DPA includes all those areas having slopes exceeding 30% or 16.7 degrees over a minimum 10 metre run. Steep Slope DPA polygons were digitized from Schedule C of the Shirley-Jordan River OCP and from the CRD's Regional Map onto Google Earth. Steep Slope DPA polygons cover approximately 58.65 ha (34.3%) of the subject properties (Figure 5).

A comparison of steep slope areas indicated by the DEM Hillshade mapping and mapped Steep Slope DPA polygons suggested that this DPA may be over-mapped in some areas of the subject properties and under-mapped in some areas as well.

In the Steep Slope DPA, no development permit will be required for the following:

- a) External alterations, including adding a second storey, that are entirely within the building footprint.
- b) The proposed development is located outside the Steep Slope DPA, as verified by a QP report or other certification demonstrating to the CRD that the proposed development is not located on land with slopes exceeding 30% or having a slope greater than 16.7 degrees over a minimum 10 metre run.
- c) Recognizing that the Building Inspector has the necessary authority to require a geotechnical report to ensure land is safe for the intended use, a development permit is not required for a building constructed under a valid building permit in the Steep Slope DPA provided that no other part of the land in the Steep Slope DPA will be altered for other purposes, such as the construction of driveways or septic systems.
- d) Pruning of trees that does not adversely affect the health of the tree.
- e) Removal of hazardous trees that threaten the immediate safety of life and buildings.
- f) Removal of trees by hand-held tools providing the tree root ball remains intact and in situ with no soil disturbance.

4.1.4 Rare Species and Ecological Communities

The subject properties are within the western variant of the Coastal Western Hemlock very dry maritime (CWHxm2) biogeoclimatic zone.

The BC Conservation Data Centre's (CDC) mapping site indicated that there are no known rare species or ecological community occurrences on, or adjacent to the subject property. Rare species previously documented in the general area include Wandering salamander (*Aneides vagrans*),

Vancouver Island ermine (*Mustela richardsonii anguinae*) and Northern red-legged frog (*Rana aurora*) near the mouth of Jordan River, Dwarf maiden-hair fern (*Adiantum aleuticum var. subpumilum*) at Fossil Bay, Seaside bone (*Hypogymnia heterophylla*) at Sheringham Point, Keeled jumping slug (*Hemphillia burringtoni*) and Vancouver Island ermine near the mouth of Muir Creek.

There were no raptor or heron nest sites documented on or adjacent to the property by the BC Wildlife Tree Stewardship Atlas³ or Great Blue Heron Management Team Atlas⁴.

The search of the B.C. Ecosystem Explorer site for potential red and blue-listed species within the area identified 167 animal species, 79 plant species, and 48 ecological communities. Although the search area was restricted to a 40 km² centered on the subject properties, the search returned numerous species that are not known from the area or even Vancouver Island.

The list of rare animal species was refined by excluding those species known not to occur on the property based on known limits of distribution or specific habitat requirements that do not exist on the property. Those species not wholly dependent upon some of the characteristics provided by the subject property for critical life functions (e.g. foraging, breeding or shelter) were also excluded. The refined list included 13 species with realistic potential to occur in the general area of the subject properties.

Scientific Name	English Name	BC List	Potential			
Accipiter gentilis laingi	Northern Goshawk, laingi subspecies	Red	Low. It prefers to breed in larger, intact patches of mature forest rather than small isolated stands.			
Anaxyrus boreas	Western Toad	Yellow	Very Low. There are no suitable wetland breeding habitats on the subject properties.			
Aneides vagrans	Wandering Salamander	Blue	High. Wandering salamanders are widespread in low numbers throughout low – mid elevation forests on southern Vancouver Island.			
Cervus elaphus roosevelti	Roosevelt Elk	Blue	Documented on the properties.			
Chordeiles minor	Common Nighthawk	Blue	Moderate. Utilizes open rock outcrop habitats for nesting.			
Glaucidium gnoma swarthi	Northern Pygmy-Owl, swarthi subspecies	Blue	Moderate. We encounter this species fairly frequently in middle elevation forests on southern Vancouver Island.			
Hemphillia burringtoni	Keeled Jumping-slug	Red	Moderate. Where suitable moist conditions are present, this slug c occupy young seral stages but is more often found in stands at lea 60 years old. Often associated with riparian areas.			
Hemphillia dromedarius	Dromedary Jumping-slug	Red	Moderate. Similar conditions as Keeled Jumping-slug.			
Lasiurus cinereus	Hoary Bat	Blue	Moderate. Widespread in low numbers. Roosts singly in trees.			
Megascops kennicottii kennicottii	Western Screech-Owl, kennicottii subspecies	Blue	Low. Significant decline in population since 2000, primarily due to recent westward spread of Barred-owls.			
Mustela richardsonii anguinae	Ermine, anguinae subspecies	Blue	Low. Widespread in low numbers. Often associated with grass / sedge open areas and edges such as fens and meadows.			
Myotis lucifugus	Little Brown Myotis	Blue	Moderate. Widespread and still fairly common.			
Myotis yumanensis	Yuma Myotis	Blue	Moderate. Widespread and still fairly common.			
Oncorhynchus clarkii clarkii	Cutthroat Trout, clarkii subspecies	Blue	May be present in lower Jacob Creek.			

Table 1. List of potential rare animal species

³ https://cmnbc.ca/atlasgallery/wildlife-tree-stewardship/

⁴ https://cmnbc.ca/atlasgallery/great-blue-heron-gbhe-management-team/

Toth and Associates Environmental Services

Scientific Name	English Name	BC List	Potential				
Patagioenas fasciata	Band-tailed Pigeon Blue		Moderate. This species has drastically declined throughout southwestern BC. It is still present in low numbers during the breeding season and has a high dependence on the annual use of mineral sites. Pigeons are terrible nest builders and we have found only two band-tailed pigeon nests in 30 years. We would postulate that this species is likely an old growth dependent species that was reliant upon large diameter moss covered limbs and / or mistletoe for nesting platforms.				
Rana aurora	Northern Red-legged Frog	Blue	High. Despite its listed status, we still frequently encounter red-legged frogs in moist forest habitats and riparian corridors throughout Vancouver Island. Currently the greatest threats to this species include the invasive American bullfrog, land development, emerging diseases such as Chytridiomycosis, logging and climate change (summer droughts; premature drying of ephemeral breeding sites).				
Sorex navigator brooksi	Western Water Shrew, brooksi subspecies	Blue	Very Low. Our targeted surveys for this species over the past 30 years have indicated that it requires streams with relatively stable banks and year-round flows.				

The list of plant species was refined to exclude those species with known limits of distribution or habitat requirements not found within the study area. The refined list included 3 potential rare plant species.

Table 2.	List of	potential	rare p	lant s	pecies

Scientific Name	English Name	BC List	t Potential			
Allium amplectens	slimleaf onion	Blue	Very Low. Not generally known from the west coast but has been documented at Otter Point and Sooke River. Occurs on vernally moist rocky bluffs and meadows in the lowland zone.			
Githopsis specularioides	common bluecup	Blue	Very Low. Not generally known from the west coast but has been documented at Sooke River and Bluff Mountain.			
Prosartes smithii	Smith's fairybells	Blue	Very Low. Not generally known from the area. Nearest occurrence is Loss Creek. Usually associated with stream floodplains.			

All of the terrestrial ecological communities within the CWHxm2 are listed by the province as red or blue listed when in Mature (>80 years) or Old-growth states (>250 years). The list of potential ecological communities was refined to include only those communities that would have realistic potential to develop on the property if the property were to remain undisturbed (i.e. climax communities). There are currently no known rare ecological communities on the subject properties.

Table 3.	List of	potential	rare eco	logical	communities	
----------	---------	-----------	----------	---------	-------------	--

Scientific Name	English Name	Biogeoclimatic Units	BC List	Potential	
Pseudotsuga menziesii - Pinus contorta / Cladina spp.	Douglas-fir - lodgepole pine / reindeer lichens	CWHxm2/02	Red	Very Low. Potential restricted to dry rock outcrops. Shore (lodgepole) pine not prevalent on the properties.	
Pseudotsuga menziesii / Polystichum munitum	Douglas-fir / sword fern	CWHxm2/04	Red	Very Low. This ecological community occurs o dry nutrient-rich sites with significant slope (35-70%) that have deep, medium-texture soils.	
Pseudotsuga menziesii - Tsuga heterophylla / Gaultheria shallon Dry Maritime	Douglas-fir - western hemlock / salal Dry Maritime	CWHxm2/03	Red	Very Low. This ecological community occurs on dry sites that are often on steep upper slopes with warm aspects. Soils are shallow or coarse over bedrock.	

Toth and Associates Environmental Services

6

Thuja plicata / Polystichum munitum Very Dry Maritime	western redcedar / sword fern Very Dry Maritime	CWHxm2/05	Red	Very Low. Generally not known from west coast VI.
Thuja plicata / Rubus spectabilis	western redcedar / salmonberry	CWHxm2/13	Red	Very Low. Generally not known from west coast VI.
Tsuga heterophylla - Thuja plicata / Struthiopteris spicant	western hemlock - western redcedar / deer fern	CWHxm2/06	Red	Low. Potential would be restricted to cool aspects.

4.2 Field Assessment

Habitat values and forest cover were documented throughout the subject properties during the field survey. Features were geo-referenced using a Garmin Map60CSx handheld Global Positioning System (GPS).

4.2.1 Environmentally Sensitive Areas

Environmentally Sensitive Areas (ESAs) include the relatively small areas of remaining Mature Forests (80 - 250 years) on the subject properties as well as riparian areas. While not included in the ESA mapping, moss dominated rock outcrops in our opinion also represent ESAs. The vast majority of rare plant species found on southern Vancouver Island are associated with terrestrial herbaceous rock outcrops and rock outcrops provide important habitat for several bird and bat species. Rock outcrops are largely included within the mapped Mature Forest and Steep Slope DPA polygons.

The Mature Forest ESAs mapped by Madrone on the subject properties in 2014 measured approximately 55.55 ha. Our measurements indicate that the remaining Mature Forest areas on the subject properties measure approximately 26.2 ha, including some areas we have mapped that were not previously mapped as Mature Forest by Madrone.

4.2.2 Rare Species

The late fall timing of the field survey precluded the assessment of use by migratory birds, herptiles and the identification of most annual / perennial flowering herbaceous plants. Evidence of use of a small area on the properties by blue-listed Roosevelt elk indicated the past presence of either a solitary bull or a very small herd of elk.

4.2.3 Forest Cover

Forest cover on the subject properties consists largely of 8 - 19 year old stands with approximately 64.8% of the property logged since 2004. Approximately 19% of the property was harvested in 2005 and 39% of the property was harvested in 2015.

Areas logged in 2015 consist of open, shrub stage regenerating forest with fairly dense shrub and herb layer development (Photographs 1 - 3). Areas logged in 2004 / 2005 consist of dense early Pole-Sapling stage stands with closed canopies and relatively little understorey development (Photograph 4).

Older stands of forest cover on the property are largely limited to steep / inaccessible areas associated with the Jacob Creek ravine / canyon and rock outcrops. Most of these stands have fairly high incidents of tree failure along their borders from windthrow and exposure.

Toth and Associates Environmental Services

4.3 Wildlife Habitat Values and Wildlife Species

4.3.1 Bird use

Bird numbers and species noted on the subject property were low and largely limited to resident species typical of the area including dark-eyed junco, spotted towhee, chestnut-backed chickadee, American robin, Anna's hummingbird, common raven, Bewick's wren and winter wren. Evidence of use included ruffed grouse scratchings, sooty grouse droppings, red-breasted sapsucker, downy woodpecker and northern flicker foraging holes.

No raptor or heron nest sites were observed on the property. One merlin was observed.

4.3.2 Mammals

Evidence of use of the property by black-tail deer indicated a surprisingly low level of use considering the location, habitat and that this private property is gated. While many people may think that deer numbers are high on Vancouver Island due to the presence of high numbers within urban / sub-urban areas, the deer population is actually at an all time historic low. Deer numbers are down from over 250,000 animals in the 1980's to approximately 55,000 in 2019. The current numbers are likely much lower due to the rapid spread of Adenovirus Hemorrhagic Disease (AHD) over most of southern Vancouver Island and the gulf islands since 2019.

Evidence of use by black bear indicated typical levels of use with no particularly high use areas noted. Red squirrels were observed and eastern cottontail pellets were noted. One probable pine marten scat was found. No evidence of cougar or wolf was found.

The documentation of the use of a small area of the subject properties by Roosevelt elk indicated a single bull or possibly a very small herd of elk had been present in the area during the rutting season over the past two years based on rubs and sign.

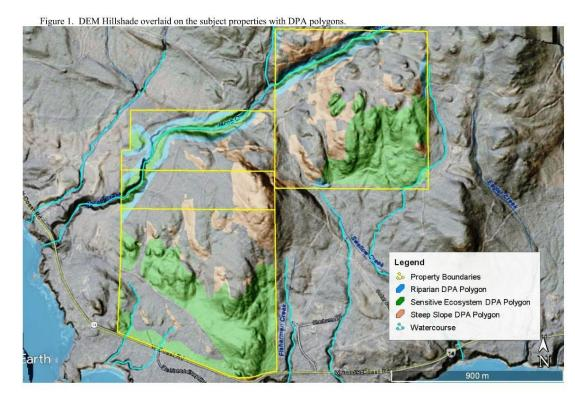
4.3.3 Herptiles

No reptiles or amphibians were observed during the field surveys. Pacific tree-frogs were heard.

4.3.4 Habitat Values

The subject properties contain all of the habitat requisites to support most wildlife species expected to occur in the area. Possible limitations to use by some species include a lack of wetlands, the extensive areas of forest cover < 20 years of age and relative lack of large areas of Mature Forest.

Overall, we would rate the habitat suitability values on the subject properties as moderately high for species such as black bear, Roosevelt elk and black tail deer.



Environmental Review of the Funky Forest Lands, Shirley, B.C.

Toth and Associates Environmental Services

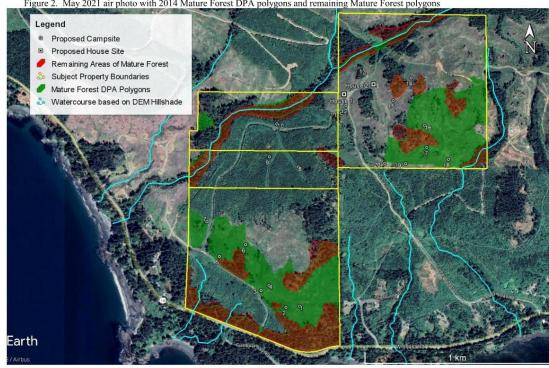
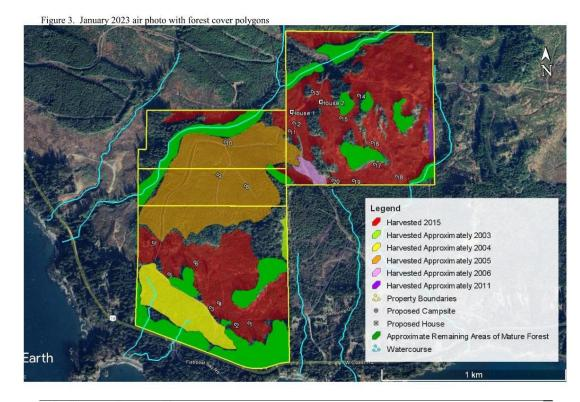


Figure 2. May 2021 air photo with 2014 Mature Forest DPA polygons and remaining Mature Forest polygons

Toth and Associates Environmental Services

10

Environmental Review of the Funky Forest Lands, Shirley, B.C.



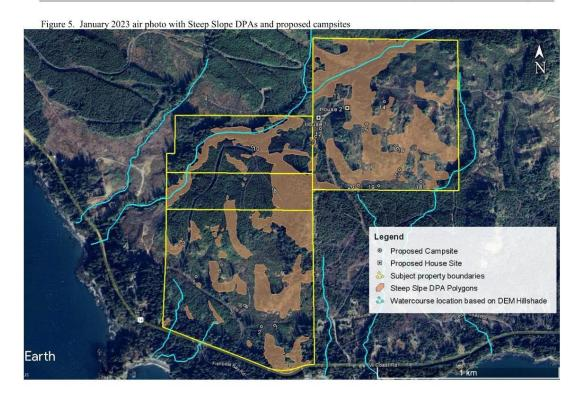
Toth and Associates Environmental Services



Figure 4. July 2016 air photo showing post-2015 logged areas and Riparian DPA polygons

Toth and Associates Environmental Services

12



Toth and Associates Environmental Services

4.4 Watercourses

The main watercourse on the subject property is Jacob Creek (Photographs 5 - 7) which is located in a deep ravine / canyon along the north side of the subject properties. Practically no information was found from our search of provincial websites, other than that it is fish bearing. Jacob Creek through the properties consists an 8 - 15% grade, cascade pool morphology with a channel width of 10 - 13 m.

There are a number of other small seasonal drainages / watercourses on the properties, none of which are of significant size. These watercourses include the headwaters of Aleda and Swallow Creeks. No information regarding fish populations was available for these watercourses from the BC Habitat Wizard site.

4.5 Watercourse Setbacks

Under the provincial *Riparian Areas Protection Regulation's* Simple Assessment Method Jacob Creek would require Streamside Protection and Enhancement Area (SPEA) setbacks of 10 m from top of ravine bank. The approximate top of ravine bank was mapped based on the DEM Hillshade imagery (Figure 6). All of the other drainages on the subject properties would require 10 m SPEA setbacks from high water mark under the RAPR's Detailed Assessment Method, *if the RAPR applies to these drainages* – which is yet to be determined. For planning purposes we have applied 10 m setbacks to all of the other drainages.

5.0 DISCUSSION & RECOMMENDATIONS

The proponent's intent is to utilize existing disturbed areas such as old rock quarries, spur roads / skidder trails and logging landings wherever possible in order to reduce the new footprint impacts associated with the proposed campsites. In many ways this a very laudable objective; however we feel that this approach must be tempered with providing a reasonable, safe campsite footprint and in most cases this should include some level of tree removal / vegetation modification.

The tree density in most of the areas logged prior to 2015 on the property is excessively high and thinning / spacing of trees in the vicinity of the campsites would actually be beneficial to long term forest development and biodiversity.

The BC FireSmart Manual⁵ recommends that a minimum 1.5 metre non-combustible surface should extend around dwellings and any attachments, such as decks. Examples of non-combustible landscaping include primarily decomposed granite, gravel and rocks, pavers and brick.

The Manual indicates that between 1.5 m and 10 m from a dwelling (i.e. Zone 1) should be a fireresistant zone, free of all materials that could easily ignite from a wildfire and recommends planting / retaining only low-density, fire-resistant plants and shrubs, as well as avoiding having any woody debris present, including mulch. Coniferous trees with cones and needles are highly flammable and should not be within 10 m of a dwelling.

⁵ https://firesmartbc.ca/wp-content/uploads/2019/01/FireSmart-Homeowners-Manual.pdf

Toth and Associates Environmental Services

For Zone 2 (10 - 30 m from a dwelling) the Manual recommends thinning and pruning evergreen trees to reduce fire hazard in this zone. Regular clean up of accumulations of fallen branches, dry grass and needles from the ground should be conducted to eliminate potential surface fuels. There should be a minimum of 3 m *between the outermost branches of trees* (not 3 m tree spacing). Remove smaller coniferous trees and resinous shrubs that could act as a "ladder" and allow fire to move into the treetops.

Assuming a footprint of 30 m radius for each campsite based on the BC FireSmart Manual's recommendations for vegetation management provides a total area for 20 campsites and 2 house sites of approximately 6.22 ha, or roughly 3.6% of the entire land base of the subject properties. This is the footprint associated with maintaining a fire safe area at each campsite / house location and the actual development footprint associated with structures would be much lower.

The primary predicted / expected impact of the proposed development of campsites on the subject properties is associated with increased human use. It has been our experience that most wildlife species can become accustomed to persistent, low levels of human disturbance particularly when wildlife is not being harassed or hunted. However, species such as black bear, blacktail deer and Roosevelt elk do not seem to be very tolerant of dogs and therefore we recommend that the campsite rules include a requirement for any dogs to be leashed.

Ancillary use associated with campsites often includes walking / biking trails. While we encourage these activities, trail locations need to be sited carefully to avoid disturbance of sensitive sites such as moss / herb dominated rock outcrop areas and wet seepage sites, steep slopes or watercourses.

5.1 Assessment of Proposed Campsites

We have reviewed the proposed campsite locations in relation to the Steep Slope, Riparian and remaining Mature Forest DPAs and provide the following comments and alternate campsite locations (Figure 6) for discussion purposes.

- Campsites 1 & 2 no change, not within DPAs;
- Campsites 3 & 4 minor relocation to existing disturbed areas, not within DPAs;
- Campsites 5 & 6 no change, not within DPAs;
- Campsite 7 within Steep Slope DPA, we have provided an alternate location outside DPAs in a relatively flat area harvested in 2015;
- Campsite 8 no change, although it is shown as within a Steep Slope DPA, the field survey
 indicated that this area is not steep;
- Campsite 9 although the proposed location is not within a DPA, the 2006 air photo indicates the proposed location is on a minor non-defined drainage and therefore we have provided an alternate site approximately 36 m south;
- Campsite 10 although it is not shown within a DPA, our mapping indicates this campsite location is most likely within a Riparian Assessment Area and possibly within a SPEA setback, therefore we have suggested an alternate location approximately 180 m west;
- Campsite 11 the proposed location is within a mapped Steep Slope DPA located approximately 25 m below a cut and fill section of road, therefore we have suggested an alternate location approximately 65 m west;

Toth and Associates Environmental Services

Environmental Review of the Funky Forest Lands, Shirley, B.C.

- Campsite 12 although it is not within a DPA the proposed location appears to be on a cutthrough road which may be of use for long loads in the future, therefore we have suggested an alternate location approximately 25 m south;
- Campsites 13 & 14 no change, not within DPAs;
- Campsites 15 & 16 no change, although campsite 15 is shown as within a Steep Slope DPA, the field survey indicated that this area is not steep;
- Campsites 17 & 18 Campsite 17 is within a Steep Slope DPA and therefore we have suggested an alternate location on an old spur road approximately 150 m northeast. We have suggested a slight relocation of Campsite 18 to 20 m north to be on an old spur road.
- Campsite 19 no change, not within DPAs; and,
- Campsite 20 the proposed location is within mapped Steep Slope & Riparian DPAs, therefore we have suggested an alternate location approximately 180 m west on an old skidder trail.

6.0 CONCLUSION

The proposed rezoning of the subject properties to a new Wilderness Campground zone is in order to allow for development of two house sites and approximately 20 campsites. This a very low level of proposed development given the large size of the subject properties, and while we have conducted studies in support of several proposed campsites over our 30 years of environmental consulting experience we have not had a development proposal with such low development density. In many ways the low level of intended development made the assessment of potential environmental impacts somewhat difficult to measure, as there does not appear to be any significant potential for environmental impacts as a result of the proposed development, particularly when compared with the historic / currently permitted land uses.

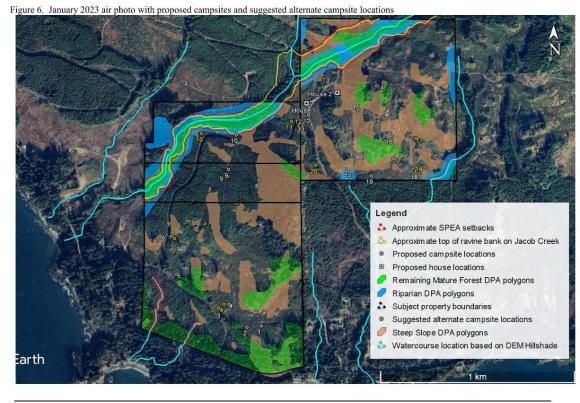
Please contact us if you have any questions or concerns regarding the contents of this report or require any additional information

Sincerely,

Steve Toth, AScT, R.P.Bio.

Toth and Associates Environmental Services





Environmental Review of the Funky Forest Lands, Shirley, B.C.

Toth and Associates Environmental Services

7.0 REFERENCES

Bartels, R., J.D. Dell, R.L. Knight and G. Schaefer. 1985. Dead and down woody material. In: Management of wildlife and fish habitats in forests in western Oregon and Washington. E.R. Brown (ed.). USDA For. Serv. Pub. No. R6-FoWL-192. Portland, OR. pp. 171-186.

B.C. Ministry of Environment, Lands and Parks, B.C. Ministry of Forests. 1998. Field Manual for Describing Terrestrial Ecosystems, Land Management Handbook No. 25. 214 pp.

B.C. Conservation Data Centre. BC Species and Ecosystems Explorer. B.C. Minist. of Environ. Victoria, BC. URL: <u>http://a100.gov.bc.ca/pub/eswp/</u> (accessed November 2023).

B.C. iMapBC 2.0 Mapping Service [web application]. Victoria, British Columbia, Canada. URL: <u>http://maps.gov.bc.ca/ess/sv/imapbc/</u> (accessed November 2023).

B.C. Ministry of Environment. December 2014. Develop With Care - Environmental Best Management Practices for Urban and Rural Land Development in British Columbia. 242 pp.

Bentley, D.M., M. Demarchi, and L. Sopuck. March 2005. Draft Best Management Practices for Raptor Conservation during Urban and Rural Land Development in British Columbia. Prepared for BC Ministry of Water, Land and Air Protection Ecosystem Standards and Planning Biodiversity Branch. 137 pp.

Biolinx Environmental Research Ltd. and E. Wind Consulting. November 2004. Best Management Practices for Amphibians and Reptiles in Urban and Rural Environments in British Columbia. Prepared for B.C. Ministry of Water, Lands, and Air Protection. 149 pp + appendices.

Campbell, R. W., N. K. Dawe, I. McTaggart-cowan, J. M. Cooper, G. W. Kaiser, M. C. E. Mcnall. 1990. The Birds of British Columbia. Volume III: Passerines, Flycatchers through Vireos. 636 pp.

Demarchi, D. 1996. An introduction to the ecoregions of British Columbia. MELP, Wildlife Branch. Victoria, B.C. 46 pp + appendices.

Green, D.M. and R.W. Campbell. 1984. The Amphibians of British Columbia. Royal British Columbia Museum Handbook No. 45. Victoria, B.C. 100 pp.

Green, R.N. and K. Klinka. 1994. A field guide for site identification and interpretation for the Vancouver Forest Region. Land Management Handbook Number 28. BC Ministry of Forests. Victoria, B.C. 285 pp.

Luttmerding, H.A., D.A. Demarchi, E.C. Lea, D.V. Meidinger and T. Vold. 1990. Describing Ecosystems in the Field, Second Edition. BC Ministry of Environment, Lands and Parks, BC Ministry of Forests. Victoria, B.C. 213 pp.

Meidinger, D. and J. Pojar. 1991. Ecosystems of British Columbia. BC Ministry of Forests. Victoria, B.C. 330 pp.

Canadian Wildlife Service and BC Ministry of Environment. 1997. Sensitive Ecosystem Inventory of the East Coast Vancouver Island and Gulf Islands.

Stevens, V. 1995. Wildlife Diversity in British Columbia: Distribution and habitat use of amphibians, reptiles, birds and mammals in Biogeoclimatic Zones. Res. Br., BC Min. For., Wildl. Br., B.C. Min. Environ., Lands and Parks. Victoria, B.C. Work Pap. 04/1995.

Toth and Associates Environmental Services

Environmental Review of the Funky Forest Lands, Shirley, B.C.



Photograph 1. October 26, 2023. View through shrub stage regenerating forest to Mature Forest on south facing rock outcrop.



Photograph 2. View through shrub stage (logged 2015) regenerating forest to Mature Forest.

Toth and Associates Environmental Services



Environmental Review of the Funky Forest Lands, Shirley, B.C.



Photograph 4. View of 18 year old closed canopied forest cover typical of areas logged in 2004 / 2005.

Toth and Associates Environmental Services

Environmental Review of the Funky Forest Lands, Shirley, B.C.



Photograph 5. View of Jacob Creek.

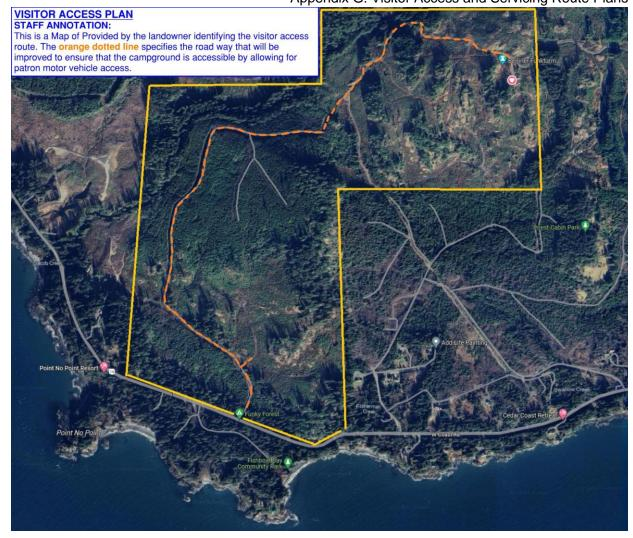


Photograph 6. View of steep ravine side slope above Jacob Creek.



Photograph 7. View from top of ravine to Jacob Creek.

Toth and Associates Environmental Services



Appendix G: Visitor Access and Servicing Route Plans



Appendix H: Proposed Bylaw No. 4550

CAPITAL REGIONAL DISTRICT BYLAW NO. 4550

A BYLAW TO AMEND BYLAW NO. 2040, THE "JUAN DE FUCA LAND USE BYLAW, 1992"

The Capital Regional District Board, in open meeting assembled, enacts as follows:

1. Bylaw No. 2040 being the "Juan de Fuca Land Use Bylaw, 1992" is hereby amended as follows:

A. SCHEDULE A, PART 2 - ZONING DISTRICTS

(a) By adding the new 22.0A Wilderness Campground Zone - WC as follows:

22A.0 WILDERNESS CAMPGROUND ZONE - WC

22A.01 Permitted Uses

In addition to the uses permitted by Section 4.15 of Part 1 of this Bylaw, the following uses and no others shall be permitted in the Wilderness Campground (WC) zone:

Principle uses:

- (a) One-family dwelling;
- (b) Camp ground;
- (c) Silviculture.
- Accessory uses:
- (d) Home Based Business Categories One, Two and Three;
- (e) Secondary Suite pursuant to Part 1, Subsection 4.19;
- (f) Detached Accessory Suite pursuant to Part 1, Subsection 4.20.

22A.02 <u>Minimum Lot Size for Subdivision</u> <u>Purposes</u>	(a)The minimum lot size for subdivision purposes is no less than 8 ha.
22A.03 Number of Residential Units	(a)One dwelling unit per lot is permitted.
22A.04 Height	(a)Maximum height shall be 11 m.
22A.05 Lot Coverage	(a)Maximum lot coverage shall be 10 percent.
22A.06 Density	(a)One camping space per

- (a)One camping space per 8.5 ha;
- (b) Individual camping spaces shall be a maximum of 400 m².

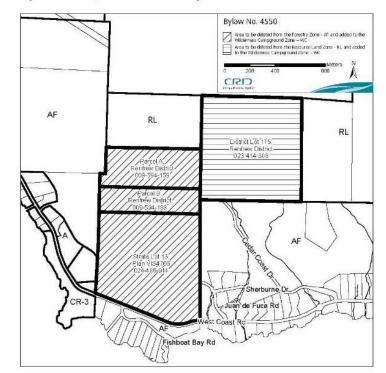
CRD Bylaw No. 4550

22A.07 <u>Setback Requirements</u>	(a) All campsites, buildings, and structures, must be setback a minimum of 15m from every parcel line and watercourses.
22A.08 Separation Space	(a) All campsites, buildings, and structures must be separated by a minimum of 20m measured from the outside surface of the nearest exterior wall of a building or structure; and the outermost edge of an area cleared of trees and other vegetation for a campsite, or other outdoor uses.

B. SCHEDULE B, ZONING MAPS

- a. By deleting Parcel A (DD 1047521I) of District Lot 745, Renfrew District, from the Forestry Zone - AF, and adding to the Wilderness Campground Zone – WC, as shown in Plan No. 1.
- b. By deleting Parcel B (DD 52657I) of District Lot 745, Renfrew District, from the Forestry Zone - AF, and adding to the Wilderness Campground Zone – WC, as shown in Plan No. 1.
- c. By deleting District Lot 175, Renfrew District, from the Resource Land Zone RL, and adding to the Wilderness Campground Zone WC, as shown in Plan No. 1.
- d. By deleting Strata Lot 13 of Section 76 and District Lot 745, Renfrew District, Strata Plan VIS4766 together with an interest in the common property in proportion to the unit entitlement of the Strata Lot as shown on Form 1, from the Forestry Zone AF, and adding to the Wilderness Campground Zone WC, as shown in Plan No. 1.

CRD Bylaw No. 4550



Plan No. 1 of Bylaw No. 4550, an amendment to Bylaw No. 2040

2. This Bylaw may be cited as "Juan de Fuca Land Use Bylaw, 1992, Amendment Bylaw No. 160, 2023".

READ A FIRST TIME THIS	day of	2024
READ A SECOND TIME THIS	day of	2024
READ A THIRD TIME THIS	day of	2024
ADOPTED THIS	day of	2024

CHAIR

CORPORATE OFFICER



REPORT TO THE JUAN DE FUCA LAND USE COMMITTEE MEETING OF TUESDAY, MARCH 19, 2024

SUBJECT Zoning Bylaw & Official Community Plan Amendment Application for Section 4, Renfrew District, Except Those Parts in Plans 427R, 23879, VIP68644, VIP79213, VIP80549, VIP82411, EPP69011 and EPP117093; PID: 009-573-356

ISSUE SUMMARY

The landowner has made an application to redesignate a 3.3 ha portion of the subject property from the Pacific Acreage (PA) to the Commercial (CO) land use designation and amend the Commercial designation policies, and to amend the Wildwood Terrace Neighbourhood Commercial (C-1A) zone to permit additional commercial uses and facilitate subdivision.

BACKGROUND

The 130 ha subject property (the "Land") is located in the community of Jordan River on the northern side of West Coast Road. The Land is split-zoned Wildwood Terrace 4 (WT-4) and Wildwood Terrace Neighbourhood Commercial (C-1A) in the Juan de Fuca Land Use Bylaw, 1992, Bylaw No. 2040 (the "LUB") (Appendix A). The Land is designated Pacific Acreage in the Shirley-Jordan River Official Community Plan, Bylaw No. 4001 (the "OCP"), and is subject to the Commercial and Industrial development permit (DP) area. The Land is not located within community water, sewer or fire protection local service areas. Covenant CA5916759 is registered on the title of the property and requires that all buildings and structures require an automatic sprinkler system that fully meets the requirements of the National Fire Protection Association.

The Land is the subject of a 2-lot subdivision application (SU000749) to provide a separate title to the 3.3 ha C-1A portion from the 126.9 ha WT-4 remainder. The subdivision has received sign-off from the CRD and is in the final stages of approval with the Provincial Approving Officer. Although the OCP designates the northwestern portion of the Land as a Riparian DP area, a Qualified Environmental Professional has certified that the future commercial parcel is outside the Riparian Assessment Area. The Land was the subject of a zoning bylaw amendment in 2021 to adjust the WT-4/C-1A zone boundary and to permit a country market and micro-brewery with ancillary onsite store, picnic area, lounge and special event area. Development permit DP000378 was approved in October 2022 to address the form and character and landscaping of a proposed microbrewery.

The landowner has submitted an application to amend the C-1A zone for the purpose of permitting subdivision to create a commercial bare land strata and to include additional neighbourhood commercial uses with changes to the siting and development requirements. The proposal envisions a village gathering place that serves the community, supports local tourism, provides opportunities for local ownership of commercial lands (Appendix B). The application is supplemented by a comprehensive land use analysis (Appendix C), an environmental assessment (Appendix D), and a groundwater report (Appendix E). The application includes an OCP amendment to remove the 3.3 ha lands from the PA designation, which primarily supports rural residential, agricultural and small-scale neighbourhood commercial uses and add it to the CO designation with an amendment to support the smaller proposed lot size. Staff have prepared Bylaw No. 4598 to outline proposed amendments to the OCP (Appendix F) and Bylaw No. 4599 to outline proposed amendments to the OCP (Appendix F) and Bylaw No. 4599 to outline proposed amendments to the Wildwood Terrace Neighbourhood Commercial zone (Appendix G) for consideration through the referral process.

ALTERNATIVES

Alternative 1

That staff be directed to refer proposed Bylaw No. 4598, "Shirley - Jordan River Official Community Plan Bylaw No. 5, 2018, Amendment Bylaw No. 2, 2024"; and proposed Bylaw No. 4599, "Juan de Fuca Land Use Bylaw, 1992, Amendment Bylaw No. 162, 2024"; to the Shirley-Jordan River Advisory Planning Commission, appropriate CRD departments, First Nations and the following external agencies for comment: Pacheedaht First Nation

T'Sou-ke First Nation BC Hydro BC Parks District of Sooke Island Health Ministry of Forests - Archaeology Branch Ministry of Forests - Water Protection Section Ministry of Land, Water and Resource Stewardship Ministry of Transportation & Infrastructure RCMP Sooke School District #62

Alternative 2

That proposed Bylaw Nos. 4598 and 4599 not proceed.

IMPLICATIONS

Legislative Implications

The Advisory Planning Commissions (APCs) were established to make recommendations to the Land Use Committee on land use planning matters referred to them related to Part 14 of the *Local Government Act* (*LGA*). Staff recommend referring proposed Bylaw Nos. 4598 and 4599 to the Shirley-Jordan River APC.

Should the proposal proceed, a public hearing pursuant to Part 14, Division 3 of the *LGA* will be required subsequent to the amendment passing second reading by the CRD Board. Property owners within 500 m of the subject property will be sent notice of the proposed bylaw amendment and a public hearing will be advertised in the local paper and on the CRD website.

Regional Growth Strategy Implications

The RGS designates the subject property as Rural / Rural Residential, which includes lands used for rural and rural residential purpose. While not intended to become future urban areas requiring extensive services, commercial uses serving the local community by providing employment opportunities in a rural context can be supported if impacts to the local community and environment are minimal.

Section 445 of the *LGA* requires that all bylaws adopted by a regional district board after the board has adopted a regional growth strategy (RGS) be consistent with the RGS. Since the proposal includes an amendment to the OCP, the bylaw will be considered by the Planning and Protective Services Committee and the CRD Board for determination of consistency with the RGS prior to first reading.

First Nations Implications

First Nations communities continue to live in lands that encompass the subject property for more than 10,000 years prior to contact with European nations. The CRD pursues enhancement of reciprocal engagement and procedures with First Nation communities towards advancing reconciliation, including but not limited, to the application referral process. The subject property is located within the traditional territory of the Pacheedaht and T'Sou-ke First Nations and each nation will be invited to participate in the land use review process to better inform consideration of the proposal.

Context and Policy Development Implications

The OCP provides a broader context of Jordan River community to inform policy development, such as community health with historical information. For example, Section 372, explains that Jordan River in the early 1900's used to be a larger community with a robust local economy structured primarily by mining, fishing, and logging industries. Subsequently, the population steadily declined following the gradual

departure of its industries, including the closure of the mine. Comparatively, the OCP policies account for current land use patterns and a smaller population. In particular, the current Pacific Acreage (PA) land use designation, which supports 2.0 ha residential parcels, agriculture uses, and small-scale neighborhood commercial activities. The proponent's land use analysis suggests that the proposed C-1A zone amendments are better suited to Commercial designation, which supports small-scale commercial; civic, institutional, tourism, recreation, silviculture; community parks; and light industrial uses. However, the Commercial designation currently applies only to lands in an extreme flood inundation area posing an inherent risk to human life and property; designated as Restricted Development. Together, these designations stipulate a minimum lot size of 120 ha, preventing subdivision and limiting the availability of land for commercial development in Jordan River. This proposal includes a text amendment to policy 484 N. of the OCP; to reduce the minimum parcel size from 120 ha to allow for an average parcel size of 0.4 ha and a minimum of 0.2 ha. Additional OCP amendments (Appendix F) are required in conjunction with the proposed change to the minimum lot size for the Commercial designation.

Land Use Implications

The applicant's primary objective for this application is to improve the viability and access to rural commercial land within Jordan River. In order to support the change to an average lot size of 0.4 ha and a minimum of 0.2 ha, this application proposes an OCP amendment to redesignate the Land from Pacific Acreage to Commercial, and to update the corresponding policies. The community values expressed by the OCP identify goals and objectives for servicing rural areas and promote opportunities for pedestrian connectivity to reduce motor vehicle trips to address potential impacts to the environmental and enhance local character.

Section 208 – Regional Growth Strategy

In keeping with the RGS, OCP policies support compact rural settlements that are not intended to become future urban areas requiring extensive servicing. The application proposes onsite well and septic systems, which support a rural scale of development rather than an urban scale seen in neighbouring incorporated communities where community level services are available. The proposed rural servicing will be referred to Provincial agencies as permitting and licensing will be required at the time of development.

Section 310 of the OCP - Water

The proposed amendments are aligned with the existing permitted commercial uses. Activities associated with potential hazardous spills and contamination, such as a gas stations and bulk fuel sales, are not included in the proposal. The Groundwater Report commented that potential contamination of the aquifer is not anticipated and recommended regular monitoring following construction of the wells, which would occur under Provincial jurisdiction.

Section 333 – Connectivity and Section 335 – Park Land Acquisition of the OCP

The OCP states that residents have expressed interest in a network of local trails developed in both the communities of Shirley and Jordan River. This network should connect residential areas with commercial nodes, local and regional parks and trails, and other community-based amenities. There is also a community concern for providing safe routes for school-aged children when travelling independently in their community and to the school bus stops. The application proposes to establish a rural commercial node in Jordan River to service the local community. It is the opinion of staff that the application may present opportunities for connectivity in relation to adjacent residential areas.

Section 392 of the OCP – Reducing the Number of Vehicle Trips

One of the key ways the residents of Shirley and Jordan River can contribute to reducing greenhouse gas emissions is through reducing the number of vehicle trips. Delivery of medical and community outreach programs at a venue in Shirley or Jordan River could see the service providers making one or two round trips within the Plan area instead of multiple trips outside the community by residents travelling elsewhere to access services. Increased recreational and social opportunities for youth within the Plan area would reduce the need for parents to take their children to and from activities in Sooke. Support for neighbourhood commercial uses and farm gate sales can also reduce the travel necessary to purchase food and other goods. Installation of Electric Vehicle infrastructure is also supported.

Planning Analysis

The Shirley-Jordan River OCP, Bylaw No. 4001, designates the subject property as Pacific Acreage. The intent of the Pacific Acreage designation is to support rural residential uses; suites; duplexes; agriculture; home based businesses; as well as small-scale commercial and tourism activities. Supported parcel sizes are generally in the 2 ha range, which is larger than the proposed minimum parcel size. The OCP identifies a Riparian development permit area on the northwestern corner of the subject property; however, the qualified environmental professional has provided an environmental assessment certifying that the subject area is located outside any riparian assessment areas.

The land is zoned C-1A by the Juan de Fuca Land Use Bylaw, which permits principal uses such as convenience stores; civic uses; food and beverage processing; country market; and retail stores. The zone specifically excludes gas bars, gas stations, bulk fuel sales, auto repair, carwashes, or any use for which a permit is required under the *Environmental Management Act* or *Regulation*. Accessory uses include residential; screened outdoor storage; onsite store; picnic area; lounge; special event area in conjunction with *Liquor Control and Licensing Act;* as well as buildings or structures that support a permitted principal use. The C-1A zone stipulates a maximum height of 9 m; a parcel coverage of 25%; a maximum floor area of 2,000 m²; and a minimum parcel size of 3.3 ha with setbacks of 7.5 m (front); 6.0 m (side); and 10.0 m (rear). The C-1A zone, has only been implemented on the subject property and was initially established through the adoption of Bylaw No. 3759 on October 9, 2013, and later amended through Bylaw No. 4381 on December 8, 2021, to permit food and beverage processing, a country market, and accessory uses related to a manufacturer liquor license.

The C-1A zone amendments (Appendix G) introduced by the application propose reducing the minimum parcel size from 3.3 ha to an average parcel size of 0.4 ha and a minimum of 0.2 ha to accommodate a commercial bare land strata; replace the maximum total floor area specification of 2,000 m² with a floor space ratio (FSR) of 0.4; permit restaurant, personal service, office, and health services uses; reduce the parking space setback in the front yard from 7.5 m to 3.0 m; and reduce the side yard setback from 6.0 m to 3.0 m and the rear yard setback from 10.0 m to 5.0 m. The amendment also proposes to increase to maximum height of buildings and structures from 9 m to 12 m.

As noted, in order to support the change to the minimum lot size, this application proposes to remove the C-1A zoned portion of the Land from the Pacific Acreage designation and add it to an amended Commercial designation. The Pacific Acreage designation is supportive of rural residential uses with an average parcel size of 2 ha. The Commercial designation is supportive of the proposed amendments to the permitted uses in the C-1A zone, and intends to allow small scale commercial and light industrial uses within the Jordan River area. However, during development of the OCP, all lands currently designated as Commercial were located within the flood inundation area identified by BC Hydro. In order to prevent further subdivision of land within the inundation area, and at the request of BC Hydro, the OCP established a minimum parcel size of 120 ha for all lands with the Commercial designation. These areas were also designated as Restricted Development areas. Staff are of the opinion that adding the 120 ha restriction to the Restrict ed Development designation would more appropriately address the inundation concerns and make the Commercial designation available for its intended purposes of providing policy guidance for rural commercial uses outside the inundation area. The subject property is outside the inundation area.

The proposed commercial bare land strata arrangement with smaller lots is intended to allow for financing and development at an individual business level, as well as to promote an opportunity for clustering and building character diversity, rather than the single-owner model with larger, more uniform building design and leased commercial spaces.

In addition to the environmental assessment, the proposal is supported by a groundwater report, prepared by a professional hydrogeological engineer, that assessed the feasibility of implementing ten individual wells to provide future commercial development with potable water. The report found that based on the potential scale of the rural commercial development, the comparatively low water quantity demand can be readily obtained from the aquifer. Furthermore, potential impacts to neighbouring wells and surface water sources were investigated, identifying that in addition to the low demand, water licenses, issued by the Province, would be required.

Staff recommend that the application be referred for community and agency comment and input.

CONCLUSION

The purpose of Bylaw No. 4598 and 4599 is to amend the Shirley-Jordan River Official Community Plan, Bylaw No. 4001, by redesignating a 3.3 ha portion of the subject property from Pacific Acreage (PA) to Commercial (CO) with amendments, and amend the Wildwood Terrace Neighbourhood Commercial (C-1A) zone of the Juan de Fuca Land Use Bylaw, 1992, Bylaw No. 2040, by permitting additional commercial uses and a smaller average and minimum parcel size to facilitate subdivision. Staff have prepared the proposed Bylaws and recommend referral to the Shirley-Jordan River Advisory Planning Commission, First Nations, CRD departments, and external agencies for comment and expression of community interests. All comments received will be brought back to the Land Use Committee. At that time, the Committee may consider a recommendation for first and second reading.

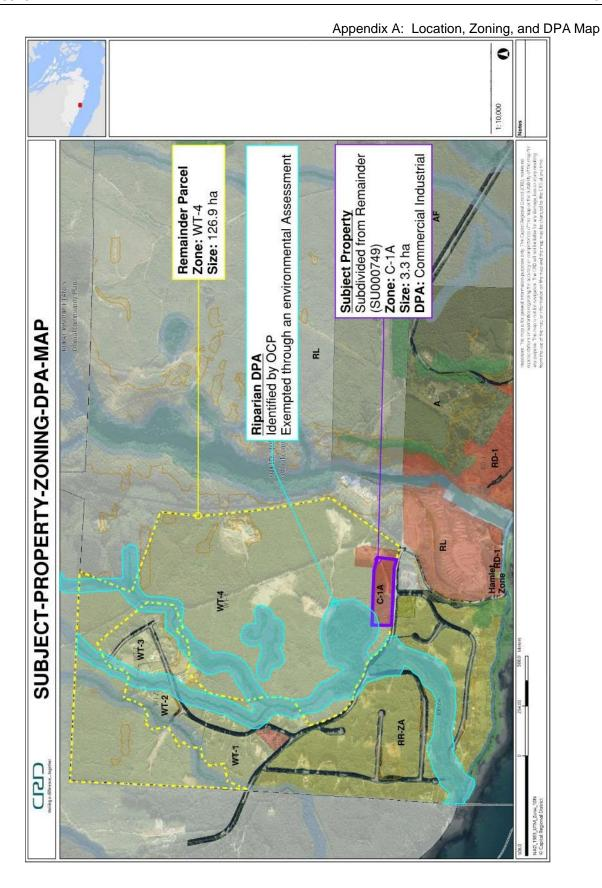
RECOMMENDATION

That staff be directed to refer proposed Bylaw No. 4598, "Shirley-Jordan River Official Community Plan Bylaw No. 5, 2018, Amendment Bylaw No. 2, 2024", and Bylaw No. 4599, "Juan de Fuca Land Use Bylaw, 1992, Amendment No. 162, 2024" to the Shirley-Jordan River Advisory Planning Commission, appropriate CRD departments, First Nations and the following external agencies and for comment: Pacheedaht First Nation T'Sou-ke First Nation BC Hydro **BC** Parks **District of Sooke** Island Health Ministry of Forests - Archaeology Branch Ministry of Forests - Water Protection Section Ministry of Land, Water and Resource Stewardship Ministry of Transportation & Infrastructure RCMP Sooke School District #62

Submitted by:	lain Lawrence, RPP, MCIP, Senior Manager, Juan de Fuca Administration
Concurrence:	Kevin Lorette, P.Eng, MBA, General Manager, Planning & Protective Services

ATTACHMENTS

- Appendix A: Location, Zoning, and DPA Map
- Appendix B: Concept Plan
- Appendix C: Project Details
- Appendix D: Environmental Assessment
- Appendix E: Preliminary Groundwater Assessment, March 15, 2023, prepared by Alan P. Kohut P. Eng
- Appendix F: Bylaw No. 4598 Outlining Proposed Amendments to the OCP
- Appendix G: Bylaw No. 4599 Outlining Proposed Amendments to the Wildwood Terrace Neighbourhood Commercial Zone





Appendix C: Project Details



A portion of **12036 West Coast Road** REZONING AND OCP AMENDMENT APPLICATION

December 2023

PROJECT SUMMARY

This is a comprehensive application package for a Rezoning and Official Community Plan Amendment for a portion of 12036 West Coast Road. This portion of the property consists of approximately 8.15-acres or 3.3ha. The intention is to create smaller parcel sizes via a commercial bareland strata, add some additional neighbourhood commercial land uses, and incorporate some additional planning tools to enable appropriately scaled development within each new parcel. The proposed change in parcel size will necessitate an amendment to the OCP.

SITE SUMMARY

The portion of property at 12036 West Coast Road under application is approximately 8.15acres (3.3ha) in size. The subject property is designated 'Pacific Acreage' in the Shirley-Jordan River Official Community Plan (OCP), and is zoned Wildwood Terrace Neighbourhood Commercial (C1-A) under the Juan de Fuca Land Use Bylaw No. 2040. This property has been zoned for neighbourhood-scale commercial purposes for some time, with the landowner preparing to create some additional commercial activity on the property.

Recently, the owner amended the zoning on the property to add Country Market and Food and Beverage Processing to support the microbrewery use at the commercial site (Bylaw 4381), received a development permit to construct the new brewery, and the commercial area is actively being subdivided from the main parcel.

PROPOSAL

The vision for this site is to create a village gathering place for the rural community of Jordan River that will serve locals and support tourism in the region. The position of this property provides an opportunity to build a community gathering place in a location with greater resilience to several known hazards in the area. The intention is to create a number of commercial bareland strata parcels that would enable more diverse ownership and investment of a relatively large commercial site.

The application is to amend the Wildwood Terrace Neighbourhood Commercial Zone (C1-A) to permit additional land uses, reduce the minimum parcel size, introduce the concept of Floor Space Ratio, to consider a reduction to the setback for parking areas, consider reduced setbacks, and increase in building height to support architectural options by way of a site-specific zoning amendment.

The reduced parcel size will necessitate an amendment to the Shirley-Jordan River OCP. Due to the proximity of the Wildwood Neighbourhood commercial area to the Jordan River Village, it is suggested that the property be redesignated 'Commercial' in the OCP. Some adjustment to policies related to the Commercial designation may need to be contemplated as part of this consideration.

A conceptual subdivision layout and site plan has been attached to this report as a representation of how the site could be developed (Attachment 1). This is not a large departure from what can currently be built, but it does allow much more flexibility surrounding ownership and opportunity.

REZONING RATIONALE

Proposed Zoning Amendments

To help achieve the vision, the following modifications are requested to the C1-A Zone by way of this application.

<u>a. Minimum parcel size</u>; the current zone permits a minimum parcel size of 3.3ha making the parcel un-subdividable. This proposal includes incorporating a minimum parcel size of 0.2ha (2000m²) within the site to accommodate a commercial bareland strata.

Rationale: Commercial properties have unique financing and often need more flexibility to realize the potential of the property. Creating the ability for a property owner to divide the site into individual units provides more certainty for lenders and reduces risk for future commercial owners/operators. From a practical point of view, an 8.15 acre (3.3ha) parcel is a large land area and this amendment would enable potential for new business opportunities for the community.

In addition, other existing commercial properties within the plan area have a minimum parcel size of 900m² and have a zoning of Village Commercial Zone (C-2). In this context, a 2000m² minimum parcel size can be viewed as reasonable and less intensive than other existing commercial areas.

<u>b. Incorporate FSR</u>; In order to better scale commercial buildings, its proposed that the maximum size of principal building area be replaced with the use of a Floor Space Ratio (FSR) of 0.4.

Rationale: Introducing FSR to the land use bylaw, used in combination with setbacks, height and lot coverage, ensures buildings are proportionate to the size of each parcel. FSR also encourages more open space on a development site, allowing the owner an opportunity to incorporate more landscaping and natural drainage solutions.

Currently, a total floor area of 2000m² is permitted for the entire parcel. Floor space ratio is proposed as a solution/tool for total floor area cap, so that future buildings would be constructed in relation to the size of the parcel created.

c. <u>Add new permitted uses</u>; including restaurant, personal services, offices, and health services.

Rationale: The proposed new uses are complimentary and in alignment with typical neighbourhood commercial activities. The proposed land uses continue to exclude automobile oriented uses such as gas station, bulk fuel sales, auto repair and carwash.

The proposed uses give those living in the area an opportunity to access some services to meet their daily needs, and include some tourist serving uses. This is in alignment with aspirations of the Shirley-Jordan River Official Community Plan, and is in alignment with uses in the Commercial designation within the Jordan River Village area.

d. <u>Setback exemption for parking stalls</u>; currently a 7.5m setback is required for parking stalls from the road, and a 3m setback is proposed.

Rationale: A 3m setback for proposed parking spaces continues to support a landscaped buffer between the road right of way and the commercial site but is a more typical setback for parking areas. This request is site-specific for this property but could be applied more generally if desired.

e. Building Setbacks; 7.5m front, 3m side yard setback, 5m rear yard setback

Rationale: The setbacks proposed are reasonable for the overall concept and allow for a minimum of 6m building separation within the site. These setbacks are similar to setbacks identified in other commercial zones within the plan area.

f. <u>Building Height increase of 3 metres</u>; currently building is limited to 9 meters. An increase of 3 meters to 12 metres is proposed.

Rationale: A increase in building height to 12 metres will allow for greater architectural flexibility for roof lines and is consistent with other maximum heights for commercial zoning in the plan area such as C-2 Village Commercial.

OCP AMENDMENT RATIONALE

Proposed OCP Amendment

The current land use designation on the property is 'Pacific Acreage'. This land use designation supports primarily rural residential uses, and enables small scale neighbourhood commercial, commercial tourism, parks and civic land uses. The proposal

does not entirely fit within the Pacific Acreage designation due to the residential nature of the designation and the typical residential lot size that is supported.

It is proposed that this property be redesignated 'Commercial' due to its proximity to Jordan River as it will help to achieve the overall OCP vision for the community. However, potential amendments to the Commercial designation may need to be considered, particularly as it relates to lot size.

The applicable OCP policies include:

404 Commercial Land Use Designation

The intent of the Commercial Land Use Designation is to support small-scale neighbourhood commercial and light industrial uses in the Jordan River inundation area. Civic, institutional, tourism, recreation, silviculture and community park uses are also supported.

Analysis: The proposed land use designation of Commercial is appropriate for the land uses proposed. A further text amendment to the policies of the OCP needs consideration regarding the prescribed minimum lot size of 120 ha, which prevents further subdivision of these lands, even for economic development purposes.

483 Objectives for Development and Local Economy

B. Support a range of economic activities at a scale appropriate to the size of the community and its rural nature.

E. Recognize that Shirley and Jordan River are predominantly rural areas where resourcebased activities such as forest management and timber harvesting occur.

484 Policies for Development and Local Economy

N. For lands designated as Commercial on Schedule B, a density of <u>one parcel per 120 hectares</u> and no dwelling units is supported.

O. On lands designated as Commercial on Schedule B, commercial, retail, restaurant, civic and light industrial and silviculture uses are supported.

Analysis: An amendment to the above-noted parcel size will be required to the 'Commercial' designation in order to establish a smaller and more appropriate parcel size for this property. Smaller commercial property sizes could be beneficial more broadly to other commercially designated properties and could help to develop a local-serving and tourist-based economy as envisioned in the OCP.

There are several local-serving commercial sites within the JdF Planning Area that have set precedent for the reduced parcel sizes for commercial sites. Many of these neighbourhood

commercial properties serve as a hub for community and serve both local and tourist needs within the area. Existing neighbourhood commercial zones have minimum lot size of 900m2 (0.09ha) within the C-2 Zone of the JdF Land Use bylaw. Further emphasizing that smaller parcel sizes are appropriate in commercial sites elsewhere in the JdF Planning area and its reasonable to be considered in the 'Commercial' designation as well.

It seems that the identified hazard lands in the OCP may be impacting the potential for creating some smaller commercial parcels. In this instance, the commercial designation would apply to a parcel with no identified hazard and located outside of the Restricted Development Land Use area.

Other Relevant OCP Policies

Climate Change Adaptation and GHG reduction

392 Reducing the Number of Vehicle Trips

One of the key ways the residents of Shirley and Jordan River can contribute towards reducing GHGs is through reducing the number of vehicle trips. Home based businesses reduce the need to commute. The use of transit, carpooling and alternative means of transportation, such as cycling and walking, all reduce dependency on cars. Delivery of medical and community outreach programs at a venue in Shirley or Jordan River would see the service providers making one or two round trips to the Plan area instead of multiple trips outside the community by residents travelling elsewhere to access the services. Increased recreational and social opportunities for youth within the Plan area would reduce the need for parents to take their children to and from activities in Sooke. Support for neighbourhood commercial uses and farm gate sales can reduce the amount of travel necessary to purchase food and other goods. Installation of Electric Vehicle infrastructure is supported.

Analysis: provision of some businesses and services in keeping with rural character and scale can lead to reduction in the number of vehicle trips of residents. Enabling some economic development will help support goals related to creating complete communities.

REGIONAL GROWTH STRATEGY AND THE RCS

Consistency with the Regional Context Statement

There are several applicable policies that identify consistency between this proposal and the Regional Context Statement. The following applicable policies have been identified and consistency with the RCS has been outlined.

208 Regional Growth Strategy Consistency (pg. 21-23 of the OCP)

D. To manage regional infrastructure services sustainably, the community water servicing policy provisions for Shirley – Jordan River are not to exceed the existing 126 parcels within the Sheringham Water District. No CRD water systems are proposed in the Plan area. No community sewer systems are proposed in the Plan area and the CRD supports the Ministry of Environment and Island Health in their regulation of sewage.

Analysis: Services to the property will be rural. Water will be provided with wells and there is no need for extending services to the area in order to facilitate the proposal. Sewer will be managed using septic systems. All health approvals will be obtained through the appropriate application processes.

E. To build Shirley and Jordan River as complete communities, a number of policies in this OCP support community safety, such as the Restricted Development Land Use Designation on lands within the flood inundation zone identified by BC Hydro and the designation of DPAs for hazardous conditions. Ways to build a healthy community include community volunteerism and local delivery of health care services, social programs and recreational programs. There is a desire for a community meeting place in Jordan River and improvements to the Shirley Community Hall.

Analysis: This property is located outside of the identified hazard area, and will contribute to making Jordan River a more complete community. This property has the potential to provide a location for residents to gather and/or access services or programs. Amending the designation of this property to Commercial will enable this property, and more broadly other properties, to create a community meeting place/hub within the Village.

H. To strengthen the regional economy, the reliance on other regional centres is recognized in this Plan. Agriculture, home based businesses, renewable resource activities and lowimpact tourism uses are viewed as Shirley – Jordan River's contribution to the regional economy.

Analysis: The additional uses proposed, including an appropriate lot size for commercial purposes will strengthen the regional and local economy by complementing resource-based activities with low-impact tourism uses, and the opportunity to provide local services and programs to meet the needs of residents.

Consistency with the Regional Growth Strategy

Outside Urban Containment Policy (pg 13)

Rural/Rural Residential Policy Area – this application supports and is in alignment with the Regional Growth Strategy. The area is rural, with rural servicing requirements. The commercial uses proposed are local serving that complement the rural character, including office, health services, personal services and restaurants in addition to those that are already permitted. These are typical 'neighbourhood commercial' uses. Any building proposal on this parcel will require the rigor of a development permit evaluation for Commercial

development. The proposed parcel size is larger than other commercial zones within the Plan Area, typically zoned C-2, which permits more intensive commercial uses than those being requested.

Protect the Integrity of Rural Communities (Pg 22-24)

Rural and rural-residential communities offer a choice of rural lifestyles and outdoor recreation opportunities that complement the surrounding working landscapes and preserve ecological diversity. This proposal does not include further residential expansion but strengthens the rural qualities of the community by creating an opportunity for a neighbourhood commercial/gathering place for the residents of Jordan River.

The character of this property will reflect the local outdoor enthusiast and the current and historical resource-based economy of the region. A hydrogeologist report has determined that there is adequate well water available to service the site and overall site drainage will enhance natural systems as the site is developed. Detailed rainwater management will be submitted as part of any future subdivision/building application.

5.1 Realize the Region's Economic Potential

Finding ways to expand and diversify the economy of formerly resource-dependent communities in Sooke and the Juan de Fuca Electoral Area, such as through low impact recreation and tourism.

Analysis: The proposed amendment is relatively minor as commercial activities are already permitted on the parcel. What this amendment does is more appropriately designates the property as 'commercial' and enables more flexibility in commercial lot size. It gives the opportunity for diversity in ownership of a large commercial site, adding resiliency for business owners while also increasing the potential of realizing commercial services in the area.

NATURAL ENVIRONMENT

The site has been evaluated by a Qualified Environmental Professional (Attachment 2). No wetlands or watercourses are located on or within 50m of its boundaries.

INFRASTRUCTURE

It is proposed that septic will accommodate any future development. The details of this will be considered as part of the bareland strata subdivision application.

Water will be provided with onsite wells. There are no anticipated concerns with provision of water as part of this proposal. The hydrogeologist report ascertains that, based on the well records situated closest to the subject property, the conditions appear very favourable for constructing relatively shallow wells within the aquifer with individual wells potentially yielding 5 to 10 USgpm (18.93 to 37.85 L/min) each (Attachment 3).

FIRE AND EMERGENCY SERVICING

No impact on fire and emergency servicing is anticipated as a result of the proposed amendments. Commercial activities are already permitted on the property, with the commercial site resulting in additional owners. The property permits civic use and could be used by the community, if so desired, to meet community or emergency planning requirements.

TRAFFIC IMPACTS

No impact is anticipated as a result of the proposed amendments. Commercial activities are already permitted on the property, and access to the site is being sorted out through the subdivision of the land. All Ministry of Transportation and Infrastructure requirements will be addressed through future strata subdivision.

PARKLAND DEDICATION

The applicant has already completed parkland dedication as part of a previous subdivision approval process.

ATTACHMENTS:

- 1. Conceptual Site Plan/Vision
- 2. Environmental Assessment letter Corvidae Environmental Consulting
- 3. Hydrogeologist Report
- 4. Current Certificate of Title

Appendix D: Environmental Assessment



March 17, 2023

To: Darren Lucas Capital Regional District 625 Fisgard Street Victoria, BC V8W 1R7 From: Julie Budgen, R.P.Bio. Corvidae Environmental Consulting Inc. 6526 Water Street Sooke, BC V9Z 0X1

12036 West Coast Road Assessment Letter for Lot Subdivision (CRD file number SU000749)

To Darren Lucas,

On February 8th, a Qualified Environmental Professional (QEP) with Corvidae performed a site visit at 12036 West Coast Road (PID 009-573-356), to determine if the proposed 2-lot subdivision (CRD file number SU000749) at this location occurs within a Riparian Assessment Area (RAA) or within a Riparian Development Permit Area (DPA) as shown in Schedule D of the Shirley – Jordan River Official Community Plan (OCP)¹.

The QEP confirmed during the assessment there are no wetlands or watercourses on the proposed lot subdivision or within 50 m of the its boundaries (Figure 1). The area mapped on Schedule D of the OCP that appears in the shape of a wetland was observed in the field to be comprised of a predominantly western redcedar (*Thuja plicata*) canopy and a salal (*Gaultheria shallon*) understory. Soils in this area possess a high clay content and thus have limited drainage capacity, however, no surface water or hydrophytic, wetland-associated vegetation was detected during the site assessment.

Given that the proposed subdivision does not occur within or in proximity to a RAA or Riparian DPA, the proposed development is exempt from requiring a development permit as per Section 534 A of the Shirley – Jordan River OCP. Photos of the property and adjacent forested habitat (including mapped DPAs) have been included in Appendix A.

If you have any questions or concerns, please contact me for further details.

Prepared by,

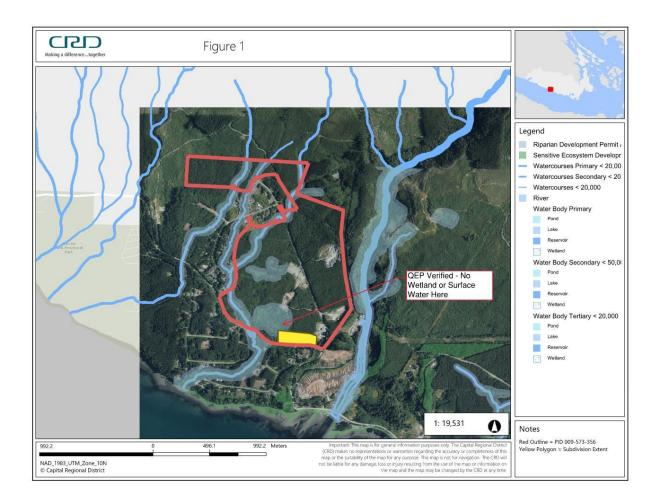


Julie Budgen, R.P.Biol., B.Sc., Senior Environmental Planner 250-415-8553

¹ Shirley -Jordan River OCP. 2018 https://www.crd.bc.ca/docs/default-source/crd-documentlibrary/bylaws/juandefucaelectoralarea/3717---official-community-plan-for-shirley-jordan-river-bylaw-no-1-2010b.pdf?sfvrsn=573a9ac 6



PPSS-35010459-3233





APPENDIX A – SITE PHOTOS

Photo 1. Northwest view of mapped Riparian DPA. February 8, 2023.



Photo 2. Typical view of forested habitat on the property in the west extent. February 8, 2022.





Appendix E: Preliminary Groundwater Assessment, March 15, 2023, prepared by Alan P. Kohut P. Eng



File: 2205191 March 15, 2023

Totangi Properties Ltd Jordan River BC

Attention:

Re: <u>Preliminary Groundwater Assessment for Wildwood Terrace Neighbourhood</u> <u>Commercial Zone, C-1A at Jordan River</u>

As requested, Hy-Geo Consulting has completed a desktop assessment of the feasibility of obtaining a sufficient supply of potable groundwater involving up to 10 individual water supply wells for the proposed subject property development at Jordan River (Figure 1). Potential impacts of the proposed groundwater use on neighbouring properties and existing water sources including wells and nearby streams has also been assessed. My understanding is that drilling and testing of an initial production well for a proposed brewery on one of the proposed parcels is currently being planned.

Site Location

The subject property is situated along the north side of the West Coast Road at Jordan River (Figure 1) and currently zoned as Wildwood Terrace Neighbourhood Commercial Zone, C-1A under Bylaw No. 2040, "Juan de Fuca Land Use Bylaw, 1992" (CRD, 2023a). In 2021 an amendment to Bylaw No. 2040 under Bylaw No. 4381 included added potential water uses for food and beverage processing and country market (CRD, 2021). The current proposal for the property includes 10 commercial use parcels ranging in size from 0.20 to 0.46 hectares in size (Figure 2). There are numerous existing wells in the general region directly south and west of the property (Figure 3). First Creek lies approximately 175 m (574 feet) west of the western boundary of the property. The site is situated at an elevation of about 55 m (180.4 feet) on a glacial-fluvial terrace that slopes gently southwesterly towards the ocean. Towards the southeast, elevations drop abruptly from the site towards the mouth of the Jordan River.

Climate

The region is situated in the *Coastal Western Hemlock Biogeoclimatic Zone* with long, mild, and wet winters, and relatively sunny and dry summers. While a long-term climate station for Jordan River is not available, monthly normal precipitation for the Sooke Lake North climate weather station for the 1981-2010 period has been reported

by the Government of Canada (2023) for climate station 1017563 as shown in Figure 4. The region receives about 1497 mm of precipitation on an annual basis (Government of Canada, 2023). Precipitation normally follows a seasonal cycle, with highest rainfall during the fall, winter and early spring months while the summer months are subject to drought conditions.



Figure 1. Location of subject property at Jordan River. Basemap from Province of British Columbia (2022a).

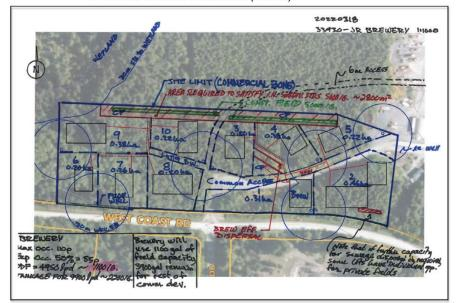


Figure 2. Draft proposed parcel plan for property. Figure from Totangi Properties Ltd., July 14, 2022.

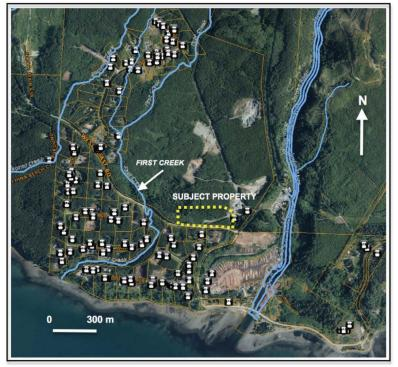


Figure 3. Location of neighbouring water wells and streams. Basemap from CRD (2022b).

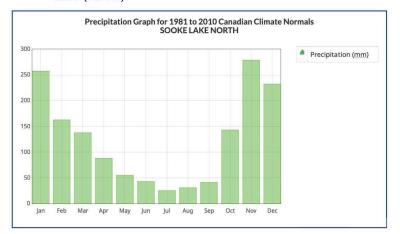


Figure 4. Graph of monthly normal precipitation for Sooke Lake North station (Climate ID. 1017563). Graph from Government of Canada (2023).

Geology and Hydrogeological Setting

The subject property is underlain by a confined glacio-fluvial sand and gravel aquifer system, designated Aquifer 944 under the *BC Aquifer Classification System* (Bernardinucci and Ronneseth, 2002). The aquifer is also classified as a moderately productive and moderately vulnerable IIB aquifer. More detailed descriptions of the aquifer can be found at the *British Columbia Water Resources Atlas* (Province of British Columbia, 2022a).

The *British Columbia Water Resources Atlas* also shows a fractured crystalline aquifer, (Aquifer 943) comprised of igneous intrusive or metamorphic, meta-sedimentary, and meta-volcanic rocks underlying the unconsolidated deposits of Aquifer 944.

Examination of drilling records in the region carried out under this assessment also indicated descriptions of sedimentary sandstone, conglomerate and siltstone underlying the unconsolidated deposits locally. These latter bedrock units may belong to the Sooke Formation that has been reported to be comprised of cross-bedded sandstone, interbedded with lesser amounts of siltstone, and conglomerate containing cemented pebble to boulder sized clasts (Massey, 1994; Yorath and Nasmith, 1995).

Groundwater occurs within the pore spaces of the unconsolidated deposits and in open fractures in the underlying bedrock as they are encountered during drilling of water wells. Groundwater is likely recharged by infiltration of precipitation and runoff from the upland area north of the aquifer with groundwater moving southerly towards lower elevations and ultimately discharging to the ocean.

Reported Wells

Figure 5 shows the location of reported wells in the vicinity of the subject property. The majority of these are situated south and west of the property. A summary of the wells shown in Figure 5 is provided in Table 1. Wells are identified with a unique, computer generated WTN (well tag number) in the provincial WELLS database (Province of British Columbia, 2022a and 2022b). The wells shown do not necessarily comprise all existing wells in the area and all well locations have not been necessarily verified in the field.

Well records for the region shown in Figure 5 indicate that the unconsolidated deposits comprise a heterogeneous array of materials ranging from glacial till, cobbles and boulders, fine sand and silt to coarse-grained gravels. The unconsolidated deposits range from 33 to 418 feet (10.06 to 127.41 m) in thickness. Most wells are completed in sand and gravel units with or without well screens. Reported well yields range from 2 to 80 USgpm (7.57 to 302.83 L/min) with a median of 10 USgpm (37.85 L/min). About 20 percent of the wells shown in Figure 5 are completed in bedrock at depths ranging from 280 to 598 feet (85.34 to 182.27 m) with well yields in the range 1 to 7 USgpm (3.78 to 26.50 l/min) with a median of 5 USgpm (18.93 L/min).

Groundwater Prospects on the Subject Property

Based on the records of wells situated closest to the subject property (Figure 6), the geologic conditions appear very favourable for constructing relatively shallow wells within the unconsolidated aquifer unit. Figure 7 shows that there may be up to 10 m (32.81 feet) of saturated sand and gravel underlying the site with individual wells potentially yielding 5 to 10 USgpm (18.93 to 37.85 L/min) each.

Potential Water Demands for Future Commercial Uses

CRD Bylaws No. 2040 and Bylaw No. 4381 permit the following principle land uses in the commercial zoned property namely:

(a) Convenience Store;

(b) Retail Store, excluding gas bars, gas stations or bulk fuel sales, auto repair or car wash, or any use for which a permit is required under the *Environmental Management Act or Regulation*;

- (c) Civic Uses;
- (d) Food and beverage processing;
- (e) Country Market.

It is estimated that the proposed brewery for the subject property would initially need 350,000 L/year (959 L/day) of potable water potentially growing to 2,000,00 L/year (5480 L/day) after 5 years (Totangi Properties, 2023). This would be equivalent to an initial well production rate of 0.18 USgpm growing to 1.01 USgpm, from a well on the property. Other parcels at the site would unlikely require as much water for their needs compared to the brewery requirements. While the specific individual business water needs are not currently known, the maximum total potential water use from 10 wells on the site would not likely be more than 3 to 5 USgpm (11.36 to 18.93 L/min). Geological and groundwater conditions based on neighbouring wells indicates this quantity of water could be readily obtained from properly designed and constructed wells on the subject property.

Potential Impacts on Neighbouring Wells and Surface Water Sources

Based on a relatively low, continuous water demand of 3 to 5 USgpm (11.36 to 18.93 L/min) from the commercial site, it is unlikely that groundwater use at this rate would have any significant effect on neighbouring wells or the flows of First Creek. Potential wells used for commercial purposes would also need to be adequately tested to support an application for a water licence under the *Water Sustainability Act* and meet provincial guidelines for testing and monitoring (Todd *et al.*, 2016 and 2020) to assess any potential impacts on neighbouring wells or nearby surface water sources.

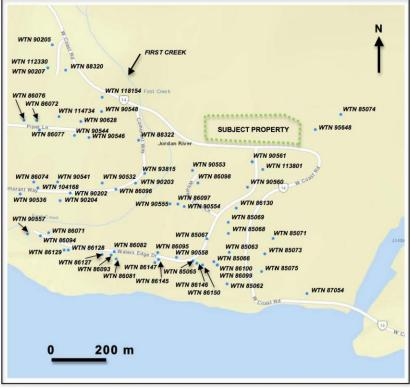


Figure 5. Reported wells in the vicinity of the subject property. Well locations and basemap from Province of British Columbia (2022a).

6

Nell Tag No. (WTN)	Well Identification Plate No. (WID)	Depth Drilled or Dug (feet)	Depth Well Drilled (m)	Diameter (inches)	Diameter (cm)	Driller's Estimated Yield Value(Usgpm)	Water Depth (feet)	Water Depth (m)	Depth to Bedrock (feet)	Depth to Bedrock (m)	Construction Completion Date	General Remarks	Legal District Lot	Legal Plan	Lot No.	Section	Owner When Constructed	Well Purpose
85062		39	11.89	6	15.24	3	14	4.27	39	11.89	03/29/2005	5.5 inch screen set 34.3 to 39 ft, 18 slot, sand and gravel			1	4		Private Domestic
85063		280	85.34	6	15.24	5	165	50.29	40	12.19	04/13/2005	sandstone 40-70 ft, conglomerate 70 to 280 ft, 1 gpm at 240, 3 gpm at 260 and 5 gpm at 280 ft			2			Private Domestic
85065		280	85.34	6	15.24	6	174	53.04	40	12.19	04/04/2005	sandstone 40-73 ft, conglomerate 73 to 280 ft, 0.5 gpm at 220, 2 gpm at 240 and 4 gpm at 260 ft, 6 gpm at 280 ft			3	4		Private Domesti
85066		50.5	15.39	6	15.24	5	28	8.53			04/01/2005	5.5 inch screen set 43 10" to 50.5 ft, 10 slot, sand and gravel			4	4		Private Domesti
85067		280	85.34	6	15.24	5	150	45.72	35	10.67	03/30/2005	sandstone 35 -55 ft, conglomerate 55 to 280 ft, 0.5 gpm at 220, 2 gpm at 240 and 4 gpm at 280 ft, 5 gpm at 280 ft			5			Private Domesti
85068		280	85.34	6	15.24	5	187	57.00	33	10.06	04/12/2005	sandstone 33 -65 ft, conglomerate 65 to 280 ft, 0.75 gpm at 220, 1.5 gpm at 240 and 4 gpm at 260 ft, 5 gpm at 280 ft			1	4		Private Domesti
85069		285	86.87	6	15.24	3	213	64.92	54	16.46	04/08/2005	sandstone 54 -72 ft, conglomerate 72 to 285 ft			7	4		Private Domesti
85071		280	85.34	6	15.24	7	200	60.96	42	12.80	04/07/2005	sandstone 54 -76 ft, conglomerate 75 to 280 ft, 0.5 gpm at 240, 3 gpm at 260 and 7 gpm at 280 ft			9	4		Private Domestic
85073		300	91.44	6	15.24	6	160	48.77	33	10.06	03/23/2005	sandstone 33 -70 ft, shale 70 - 98, mudstone? 88-130, congiornerate 130 to 240 ft, sandstone 240-275, congiornerate 275-300, 1.5 gpm at 240, 2 gpm at 260, 5 at 280, and 8 at 300 feet			11	4		Private Domesti
85074		280	85.34	6	15.24	6	150	45.72	34	10.36	03/28/2005	sandstone 34 -90 ft, conglomerate 90 to 95 ft, sandstone 95-120, conglomerate 120-280, 1.5 gpm at 240, 4 gpm at 260, 6 at 280			12	4		Private Domesti
85075		44	13.41	6	15.24	10	19	5.79			03/22/2005	drilled to 52 feet, sand and gravel with boulders, open bottom			14	4		Private Domesti
86071	18003	130	39.62	6	15.24	2	70	21.34			10/17/2006	drilled to 137 ft, sand with little gravel, screen set 123.5 to 130 ft, 18 slot		68644	21	4		Private Domesti
86072	18064	120	36.58	6	15.24	15	88	26.82			12/07/2006	gravel and sand, screen set 113.5 to 120 ft, 25 slot		68644	45	4		Private Domesti
86074	18069	120	36.58	6	15.24	10	88	26.82			12/20/2006	gravel with boulders, open hole		68644	36	4		Unknown Well Us
86076	18161	100	30.48	6	15.24	10	69	21.03			12/11/2006	gravel with boulders, open hole		68644	46	4		Private Domesti
86077	18070	134.5	41.00	6	15.24	15	91	27.74			12/06/2006	gravel and sand, screen set 128 to134.5 ft, 18 slot		68644	41	4		Unknown Well Us
86081	18002	154.9	47.21	6	15.24	3	125	38.10			10/21/2006	sand and gravel, screen set 149 to 154.9 ft, 25 slot		68644	62	4		Private Domesti
86082	18007	151	46.02	6	15.24	2	115	35.05			10/19/2006	sand and gravel, screen set 144.25 to 151, 15 slot		68644	20	4		Private Domesti
86093	18157	518	157.89	6	15.24	2			418	127.41	08/23/2006	completed in sandstone, overlain by silty sand, till and clay		68644	6	4		Private Domesti
86094	18006	132	40.23	6	15.24	5	70	21.34			10/11/2006	gravel with sand, screen set 125.25 to 13 ft2, 12 slot		68644	10	4		Private Domestic
86095	18196	153	46.63	6	15.24	2	134	40.84			10/24/2006	sand with gravel, open hole		68644	18	4		Private Domestic
86096	18067	129	39.32	6	15.24	10	77	23.47		1 1	11/16/2006	sand with gravel, open hole		68644	33	4		Private Domestic
86097	18158	147	44.81	6	15.24	2	108	32.92			11/09/2006	gravel with sand, screen set 140.3 to 147 ft, 12 slot		68644	26	4		Private Domestic
86098	18160 18159	149 298.5	45.42 90.98	6	15.24	7	108	32.92 48.77	314	95.71	11/14/2006 11/07/2006	gravel with sand, open hole sand, screen set 291 to 298.5 ft, 18 slot		68644 68644	23	4	_	Private Domestic Private Domestic

Well Tag No. (WTN)	Well Identification Plate No. (WID)	Depth Drilled or Dug (feet)	Depth Well Drilled (m)	Diameter (inches)	Diameter (cm)	Driller's Estimated Yield Value(Usgpm)	Water Depth (feet)	Water Depth (m)	Depth to Bedrock (feet)	Depth to Bedrock (m)	Construction Completion Date	General Remarks	Legal District Lot	Legal Plan	Lot No.	Section	Owner When Constructed	Well Purpose
86100	18001	305	92.96	6	15.24	6	160	48.77			11/01/2006	sand, screen set 298.5 to 305 ft, 18 slot		68644	1	4		Private Domestic
86127	18162	149	45.42	6	15.24	8	111	33.83			10/06/2006	sand and gravel, screen set 142.25 to 149 ft. 20 slot		68644	7	4		Private Domestic
86128	18199	598	182.27	6	15.24	1	150	45.72	408	124.36	10/04/2006	sandstone bedrock, 0.75 gpm at 520 ft, 1 gpm at 598 ft		68644	8	4		Private Domestic
86129	18198	427	130.15	6	15.24	10	150	45.72		1	09/27/2006	sand and gravel, open hole		68644	9	4		Private Domestic
86130	18004	219	66.75	6	15.24	20	154	46.94			09/04/2006	gravel and sand, open hole		68644	15	4		Private Domestic
86145	18195	150	45.72	6	15.24	10	121	36.88		§	09/14/2006	gravel, open hole		68644	4	4	1.	Private Domestic
86146	18109	157	47.85	6	15.24	8	100	30.48			09/12/2006	gravel and sand, silty, screen set 150.3 to 157 ft, 25 slot		68644	3	4		Private Domestic
86147	18197	187	57.00	6	15.24	10	144	43.89			09/18/2006	sandy gravel, open hole		68644	5	4		Private Domestic
86150	18200	310	94.49	6	15.24	25+	150	45.72			09/11/2006	sand and gravel, screen set 303,3 to 310 ft. 20 slot		68644	2	4		Private Domestic
87054		60	18.29	6	15.24	80 to 100	9			1 3	02/08/2005	sand with gravel, screen set 58 to 60 ft, 12 slot		4194	6	2		Unknown Well Use
88320	18055	56	17.07	6	15.24	10	20	6.10			01/16/2007	boulders and gravel, open hole		68644	47	4		Private Domestic
88322	18049	121	36.88	6	15.24	12	55	16.76			01/05/2007	gravel and sand, open hole		68644	38	4		Private Domestic
90202	18081	96	29.26	6	15.24	10	45	13.72			01/03/2007	sand and gravel, open hole		68644	29	4		Unknown Well Use
90203	18082	127	38.71	6	15.24	10	68	20.73			01/04/2007	gravel, open hole		68644	28	4		Unknown Well Use
90204	18084	118	35.97	6	15.24	8	77	23.47			01/11/2007	sand, little gravel, screen set 111.5 to 118, 12 slot		68644	30	4		Unknown Well Use
90205	18086	59	17.98	6	15.24	10	16	4.88			01/15/2007	gravel, open hole		68644	50	4		Unknown Well Use
90207	18087	59	17.98	6	15.24	10	18	5.49			01/16/2007	coarse gravel, open hole		68644	48	4		Unknown Well Use
90532	18572	138	42.06	6.625	16.83	12					12/21/2006	coarse gravel, open hole		VID83339	34	2		Private Domestic
90536	18570	110	33.53	6.625	16.83	12	55	16.76		1	12/20/2006	coarse gravel, open hole		VID83339		2		Private Domestic
90541	18592	238	72.54	6.625	16.83	30	35	10.67			12/16/2006	gravel, open hole		VID83339		2		Private Domestic
90544	18561	146	44.50	6.625	16.83	6	112	34.14		1 2	12/09/2006	gravel and sand, open hole		VID83339		2		Private Domestic
90546	18580	155	47.24	6.625	16.83	20	110	33.53		1 3	12/06/2006	coarse gravel, open hole		VID83339		2		Private Domestic
90548	18562	154	46.94	6.625	16.83	19	109	33.22		1	12/08/2006	gravel and sand, open hole		VID83339	43	2	8 S.	Private Domestic
90553	18581	150	45.72	6.625	16.83	6	87	26.52			11/14/2006	coarse sand and gravel, screen set 146 to 150, 10 slot		VID83339	22	2		Private Domestic
90554	18598	149	45.42	6.625	16.83	18	78	23.77			11/10/2006	coarse sand and gravel, open hole		VID83339	24	2		Private Domestic
90555	18588	134	40.84	6.625	16.83	8	86	26.21		8 9	11/08/2006	coarse sand and gravel, open hole		VID83339	25	2		Private Domestic
90557	18597	142	43.28	6.625	16.83	18	87	26.52			11/02/2006	gravel, coarse sand, open hole		VID83339	11	2		Private Domestic
90558	18596	157	47.85	6.625	16.83	6	117	35.66			10/31/2006	gravel and sand, open hole		VID83339	17	2		Private Domestic
90560	18599	119	36.27	6.625	16.83	4	92	28.04			10/26/2006	gravel and sand, screen set 115 to119, 20 slot		VID83339	14	2		Private Domestic
90561	18560	70	21.34	6.625	16.83	20					10/25/2006	gravel and sand, screen set 66 to 70, 18 slot		VID83339	13	2		Private Domestic
90628	18579	154	46.94	6.625	16.83	5	112	34.14			12/09/2006	gravel and sand, open hole		VID83339	44	2		Private Domestic
93815	18595	113	34.44	6.625	16.83	6					11/15/2006	gravel and sand		VID83339	27	2		Private Domestic
95648	18153	114	34.75	6	15.24	10	71	21.64			07/19/2006	gravel , open hole		427R, 23875		4		Private Domestic
104168	19818	120	36.58	6.125	15.56	15	98	29.87		-	04/16/2010	gravel and sand, open hole		230/5	36	-		Private Domestic
112330	34474	300	91.44	6.125	15.56	3		10.01	170	51.82	10/29/2014	siltstone, open hole 178.5 to 300 ft		VIP68644	48			Private Domestic
113801	52111	96	29.26	6	15.24	4	77	23.47			10/20/2017	coarse sand with boulders, water-bearing 78 to 96 feet		427 R				Private Domestic
114734	52189	280	85.34	4	10.16	2.5	166	50.60	35	10.67	03/01/2018	gray rock, fracture at 262 feet, perforated liner from 180 to 280 feet		VIP79213	7	4		Private Domestic
118154	53598	114	34.75	6	15.24	10	85	25.91		-	08/22/2019	gravel, screen set 108 to 114 ft, 40 slot		VIP83894	43	4		Private Domestic

8

9

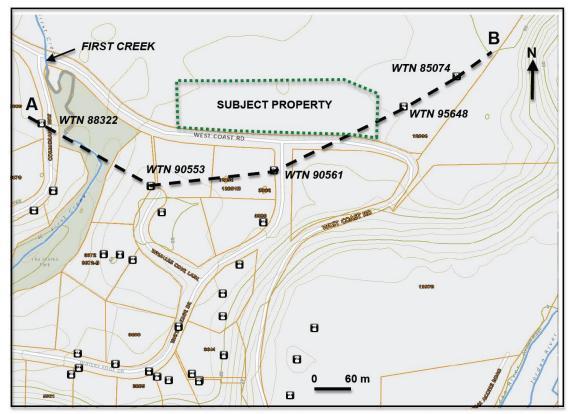


Figure 6. Location of geologic cross section A-B in relation to subject property. Basemap from CRD, 2022a.

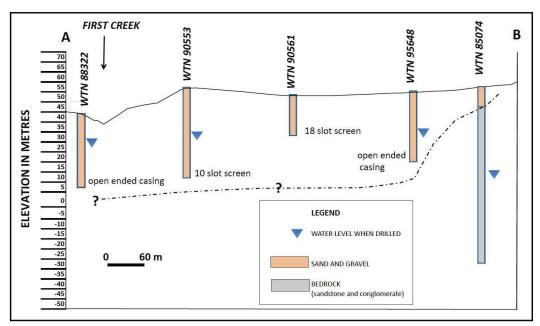


Figure 7. Geologic cross section A-B looking northerly towards subject property.

On-site waste water disposal may pose some minor risk to the aquifer and would require properly designed and constructed waste water treatment systems to minimize any potential impacts on the groundwater resource and neighbouring wells. Wells would need to be constructed in compliance with the *Groundwater Protection Regulation* under the *Water Sustainability Act.* The presence of glacial till near the surface in some wells and relatively deep water levels ranging from 55 to 87 feet (16.76 to 26.52 m) as shown in Figure 7 would minimize any potential risks of aquifer contamination.

Conclusions

Based on examination of available geological and groundwater information in the vicinity of the Wildwood Terrace Neighbourhood Commercial Zone, the prospects for constructing individual wells on each of the ten proposed land parcels are very encouraging. There may be up to 10 m (32.81 feet) of saturated sand and gravel underlying the site with individual wells potentially yielding 5 to 10 USgpm (18.93 to 37.85 L/min) each.

The maximum total water demand for ten parcels is estimated to not likely exceed 3 to 5 USgpm (11.36 to 18.94 L/min) on a continuous basis. The proposed brewery on the property would likely be the largest user of water initially at 350,000 L/year (959 L/day) increasing to 2,000,00 L/year (5480 L/day) after 5 years. It is unlikely that groundwater use at a continuous rate up to 3 to 5 USgpm (11.36 to 18.94 L/min) would have any significant effect on neighbouring wells or the flows of First Creek.

On-site waste water disposal may pose some minor risk to the aquifer and would require properly designed and constructed waste water treatment systems to minimize any potential impacts on the groundwater resource and neighbouring wells. The presence of glacial till near the surface and relatively deep water levels ranging from 55 to 87 feet (16.76 to 26.52 m) would also minimize potential risks of aquifer contamination.

Recommendations

The following recommendations are provided for consideration:

- 1. Proceed with the design and construction of a water supply well for the proposed brewery and pump test the well to evaluate the aquifer parameters and to support a water licence application.
- 2. Monitor water levels in a neighbouring well during the pump testing of the proposed brewery well and sample the brewery well for laboratory water quality analysis.
- 3. Develop a *Well Protection Plan* for the brewery well to minimize any potential risks to water quantity depletion or water quality degradation.

Closure

This report was prepared in accordance with generally accepted engineering, hydrogeological and consulting practices. It is intended for the prime use by Totangi Properties in connection with its purpose as outlined under the scope of work for this project. This report is based on data and information available to the author from various sources at the time of its preparation and the findings of this report may therefore be subject to revision. Data and information supplied by others has not been independently confirmed or verified to be correct or accurate in all cases. The author retains full copyright of the material contained in this report. The author and Hy-Geo Consulting accepts no responsibility for damages suffered by any third party as a result of any unauthorized use of this report. Any errors, omissions or issues requiring clarification should be brought to the attention of the author.

Respectfully submitted,

КОНИЛ

Alan P. Kohut PEng Principal and Senior Hydrogeologist

HY-GEO CONSULTING Permit to Practice Number: 1001034

References

- Bernardinucci J. and K. Ronneseth. 2002. *Guide to Using the BC Aquifer Classification Maps for the Protection and Management of Groundwater*. BC Ministry of Water, Land and Air Protection, Water Air and Climate Change Branch, Water Protection Section.
- CRD. 2021. Capital Regional District, Bylaw No. 4381. Capital Regional District, Victoria, British Columbia.
- CRD. 2022a. Capital Regional District, Bylaw No. 2040, Juan de Fuca Land Use-Bylaw, 1992. Capital Regional District, Victoria, British Columbia. Internet website https://www.crd.bc.ca/about/documentlibrary/Documents/bylaws/juandefucaelectoralarea

- CRD. 2022b. CRD Regional Map. Internet website https://maps.crd.bc.ca/Html5Viewer/?viewer=public
- Government of Canada. 2023. Canadian Climate Normals. 1981-2010 Climate Normals & Averages. Internet website https://climate.weather.gc.ca/climate_normals/index_e.html
- Massey, N.W.D. 1994. Geological Compilation, Vancouver Island, British Columbia (NTS 92 B, C, E, F, G, K, L, 102 I) (1:250,000). Map. Victoria, BC: B.C. Ministry of Energy, Mines and Petroleum Resources, Open File 1994-6, digital files and legend.
- Province of British Columbia. 2022a. British Columbia Water Resources Atlas. Internet website: https://maps.gov.bc.ca/ess/hm/wrbc/
- Province of British Columbia. 2022b. Groundwater Wells and Aquifers. Internet website: https://apps.nrs.gov.bc.ca/gwells/
- Todd, J., M. Wei, M. Lepitre, 2016. Guidance for Technical Assessment Requirements in Support of an Application for Groundwater Use in British Columbia, Version 1. Water Science Series, WSS2016-08. Prov. B.C., Victoria B.C.
- Todd, J., M. Lepitre, D. Thomson, J.A. Ishikawa, M. Wade, C. Beebe, 2020. *Guidance* for Technical Assessments in Support of an Application for Groundwater Use in British Columbia, Version 2. Water Science Series 2020-01, Province of British Columbia, Victoria.

https://a100.gov.bc.ca/pub/acat/public/viewReport.do?reportId=50847

Totangi Properties. 2022. Jordan River wells. E-mail dated July 14, 2022 from

- Totangi Properties. 2023. Draft Jordan River Groundwater Assessment. E-mail dated January 28, 2023 from .
- Yorath, C.J. and Nasmith, H.W. 1995. *The geology of Southern Vancouver Island A field guide*. Victoria, BC: Orca Book Publishers.

Appendix F: Bylaw No. 4598 – Outlining Proposed Amendments to the OCP

CAPITAL REGIONAL DISTRICT BYLAW NO. 4598

A BYLAW TO AMEND BYLAW NO. 4001, THE "SHIRLEY-JORDAN RIVER OFFICIAL COMMUNITY PLAN, BYLAW NO. 5, 2018"

The Capital Regional District Board, in open meeting assembled, enacts as follows:

1. Bylaw No. 4598 being the "Shirley- Jordan River Official Community Plan, Bylaw No. 5, 2018" is hereby amended:

A. SCHEDULE A – SECTION 208 REGIONAL GROWTH STRATEGY CONSISTENCY

(a) By deleting the text of the following paragraph in Schedule A Section 208 B on page 21:

"A Commercial Land Use Designation has been applied to lands in Jordan River that are deemed not safe for residential habitation."

(b) By deleting the text of the following paragraph in Schedule A Section 385 on page 74:

"The hamlet of Jordan River currently has one small restaurant business serving local and tourist needs. The Commercial Land Use Designation applies to lands adjacent to the Jordan River."

(c) By replacing the text of the 5th paragraph in Schedule A Section 386 on page 76 as follows:

"The Commercial Land Use Designation applies to lands in Jordan River that provide a potential for local services towards development in the local economy; where some of those lands restrict/prohibit residential and overnight habitation uses due to the risk of flooding. An average density of on *parcel* per 0.4 ha within a plan of subdivision is supported. The prescribed minimum lot size (120 ha) would prevent further subdivision of these lands."

(d) By replacing the text of Schedule A Section 404 as follows:

"The intent of the Commercial Land Use Designation is to support small-scale neighbourhood commercial and light industrial uses in the Jordan River inundation area. Civic, institutional, tourism, recreation, silviculture and community park uses are also supported

(e) By replacing the text of Schedule A Section 484 N as follows:

"For lands designated as Commercial on Schedule B, an average density of one *parcel* per 120 0.4 hectares and no with one caretaker dwelling is supported"

(f) By replacing the text of Schedule A Section 484 R as follows:

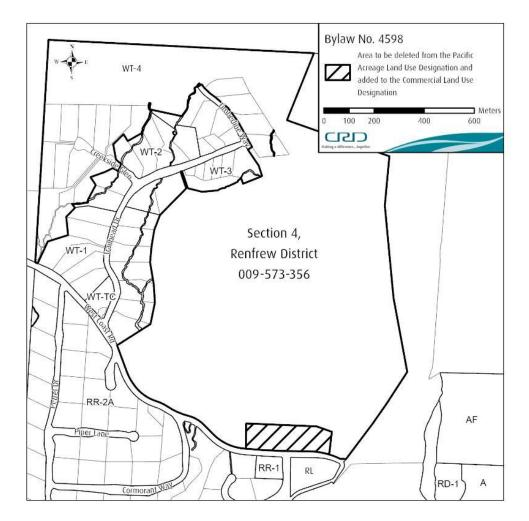
"For lands designated Renewable Resource and Restricted Development on Schedule B, a density of one parcel per 120 hectares is supported. and eOne dwelling per parcel is supported for those lands designated Renewable Resource.

B. SCHEDULE B – LAND USE DESIGNATIONS

- (a) By deleting that part of Section 4, Renfrew District Except Those Parts In Plans 427R, 23879, VIP68644, VIP79213, VIP80549, VIP82411 And EPP69011, from the Pacific Acreage Land Use Designation, as shown on Plan No. 1;
- (b) By adding that part of Section 4, Renfrew District Except Those Parts In Plans 427R, 23879, VIP68644, VIP79213, VIP80549, VIP82411 And EPP69011, to the Commercial Land Use Designation, as shown on Plan No. 1.

Plan No. 1 of Bylaw 4406, an amendment to Bylaw No. 4001

CRD Bylaw No. 4598



CRD Bylaw No. 4598

3

Amendment Bylaw No. 2, 2024".			
READ A FIRST TIME THIS	day of	, 202	24.
READ A SECOND TIME THIS	day of	, 202	24.
READ A THIRD TIME THIS	day of	, 202	24.
ADOPTED THIS	day of	, 202	24.

2. This bylaw may be cited as "Shirley - Jordan River Official Community Plan, Bylaw No. 5 2018,

CHAIR

CORPORATE OFFICER

2

Appendix G: Bylaw No. 4599 – Outlining Proposed Amendments to the Wildwood Terrace Neighbourhood Commercial Zone

CAPITAL REGIONAL DISTRICT BYLAW NO. 4599

A BYLAW TO AMEND BYLAW NO. 2040, THE "JUAN DE FUCA LAND USE BYLAW, 1992"

1. Bylaw No. 2040 being the "Juan de Fuca Land Use Bylaw, 1992" is hereby amended as follows:

A. SCHEDULE A, PART 2 - ZONING DISTRICTS

(a) By deleting section 6G.0 Wildwood Terrace Neighbourhood Commercial Zone – C-1A and replacing it with the amended 6G.0 Wildwood Terrace Neighbourhood Commercial Zone – C-1A as follows:

6G.0 WILDWOOD TERRACE NEIGHBOURHOOD COMMERCIAL ZONE - C-1A

6G.01 <u>Permitted Uses</u> In addition to the uses permitted in Section 4.15 of Part 1 of this Bylaw, the following uses and no others shall be permitted in the Wildwood Terrace Neighbourhood Commercial C-1A Zone:

Principal Uses:

- (a) Convenience Store;
- (b) Retail Store, excluding gas bars, gas stations or bulk fuel sales, auto repair or car wash, or any use for which a permit is required under the *Environmental Management Act or Regulation*;
 (c) Civic Uses;
- (d) Food and Beverage Processing;Bylaw 4381(e) Country Market;Bylaw 4381(f) Restaurant;Bylaw 4599(g) Personal Services;Bylaw 4599(h) Offices;Bylaw 4599(i) Health Services;Bylaw 4599

Accessory Uses:

- (j) Residential;
- (k) Screened storage yard;
- (I) Buildings or structures accessory to the above uses pursuant to Part 1, Subsection 4.01.
- (m) Onsite store, picnic area, lounge and special event area accessory to a manufacturer liquor licence subject to the Liquor Control and Licensing Act. Bylaw 4381

6G.02 Minimum Parcel Size for Subdivision Purposes

- (a) The minimum parcel size for subdivision purposes is 0.4 ha;
- (b) Notwithstanding Section 6G.02(a) of Part 2 of this Bylaw, lot averaging is permitted with an average lot size of 0.4 ha and a minimum lot size of 0.2 ha.

For Section 4, Ronfrew District, except these parts in Plans 427R, 23879, VIP68644, VIP79213 and VIP82411, as shown on Map Nos. 1 and 2, one 3.3 ha parcel is permitted.

6G.03 Density Provisions

One dwelling unit in conjunction with a principal use.

6G.04 Height

No building or structure, shall exceed 9 m 12.0 m in height;

Bylaw 3759

CRD Bylaw No. 4599

6G.05 Parcel Coverage

Maximum parcel coverage shall be 25%.

6G.06 Minimum Frontage for Subdivision Purposes

Minimum frontage on a highway shall be 16 m.

6G.07 Maximum Size of Principal all Buildings and Structures

The Total Floor Area and sum of all buildings and structures on a parcel shall not exceed a Floor Area Ratio of 0.4.

The maximum size of all buildings and structures shall not exceed a Total Floer Area of 2,000 m², Bylaw 4381

6G.08 Yard Requirements

(a) Front Yards shall be a minimum of 7.5 m;

- (b) Side Yards shall be a minimum of 6-m 3.0 m except;
 - (i) Side Yards shall be a minimum of 9.0m from all lot lines of a Residential, Rural Residential, or Multiple Family Residential zone;
- (c) Flanking Yards shall be a minimum of 6.0 m CTS;
- (d) Rear Yards shall be a minimum of 10 m; 5.0 m except;
 - (i) Rear Yards shall be a minimum of 10.0m from all lot lines of a Residential, Rural Residential, or Multiple Family Residential zone;
- (e) Where a permitted use in this zone is proposed adjacent to a Rural Residential Zone, no building or structure or use except a fence and/or a retaining wall shall be located in the required yard which separates the two;

6G.08 Parking Setback

Parking spaces provided in accordance with this Bylaw shall be a minimum of 3.0 m or more from the front lot line.

Optional table for Yard requirements and height

	Principal Building or structure siting requirements (in metres):					
Yards	Distance from Residential, Rural Residential, or Miltiple family Residential zones.	Distance from all other zones				
Front	7.5 m minimum	7.5 m minimum				
Side	9.0 m minimum	3.0 m minimum				
Flanking	6.0 m minimum	6.0 m minimum				
Rear	10.0 m minimum	5.0 m minimum				

2. This Bylaw may be cited as "Juan de Fuca Land Use Bylaw, 1992, Amendment Bylaw No. 162, 2024".

READ A FIRST TIME THIS	day of	2024
READ A SECOND TIME THIS	day of	2024
READ A THIRD TIME THIS	day of	2024
CRD Bylaw No. 4599		3
ADOPTED THIS	dou of	2024
ADOPTED THIS	day of	2024

2



STAFF REPORT TO THE JUAN DE FUCA ELECTORAL AREA PARKS AND RECREATION ADVISORY COMMISSION MEETING OF TUESDAY, APRIL 23, 2024

SUBJECT: Staff News

ISSUE: Information

Priest Cabin

- A map has been commissioned from a local contractor to create a map that shows parks and trails.
- The Manager is working with CRD Real Estate to renew the access agreement at Priest Cabin Park.
- Signs have been ordered to instruct the public to stay on the trail(s), this is to address complaints of public trespass onto adjacent property.

Kemp Lake Fishing Dock – Chubb Road Location

Work underway and to be done to relocate dock facility at the potential Chubb Road location:

- The Manager has forwarded the Water License approval documentation back to the Province for signatures and processing.
- Picnic table to be installed after dock installation.
- A Section 11 notification to authorize works in or about a stream (lake) has been granted by the Ministry of Environment to proceed with dock installation once the Water License has been finalized.
- Removal of the existing dock will occur just prior to dock installation.
- Dock installation is scheduled for after June 15, 2024.

Butler Road Park Improvements

Some of the improvements/requirements that have been discussed and underway are:

- Reforestation and or revegetation ongoing.
- Environmental Assessment Report requirements are being scheduled for spring 2024.
- Cedar split rail fencing will be used to show access options and beautify the area.
- Rock and gravel have been situated in the park to allow for fire breaks and definition of the planted areas.

The Park – Port Renfrew

Several concerns were raised by Pacheedaht and local residents regarding the existing equipment and proposed replacement playground during the open house. The open house was well-attended, and several possible improvements were suggested:

- repair the zip-line track ride as soon as possible underway
- continue with general maintenance items such as greasing the equipment, garbage removal and hazard abatement underway

With the assistance of the CRD Archaeology Manager, archaeological work has commenced at The Park. Initial work will consist of background information gathering and local resident interviews, physical ground truthing work will proceed late spring and summer. The draft report is scheduled to be completed by September 30, 2024.

Lot 64 – Port Renfrew

Trail and Parking Lot construction project planned works include:

- A trail that connects the tennis court to the marina trail.
- Define the boundaries of Lot 64 with possible fencing.
- Removal of debris.
- Define the parking lot area at the tennis court.

The initial work will consist of background information gathering and local resident interviews for Lot 64.

Work is ongoing to clean up the burn pile at this location and work with local resident to remove inappropriate material from Lot 64. Removal scheduled for April 17, 2024.

This trail project is on hold due to the concerns raised at the open house.

Fishboat Bay

A Community Works Fund (CWF) application can be applied for to complete staircase and viewing platform work, if supported by the JdFEA Parks and Recreation Advisory Commission.

Admiral's Forest

Work at Admiral's Forest has commenced with the installation of split rail fencing/signage to define park boundaries and closed trails. Split rail fencing will be used to improve main access trail locations (ongoing).

Seagirt Ponds Park

First Nation archeological mapping training commenced on March 11, 2024, for two days. This work is funded out of the Archeological Program at CRD HQ.

The final report resulting from this work has yet to be provided to the Manager.

Wieland Road Trail Project

The Manager has started preparation of the Wieland Road Trail project. This project consists of trail construction from the end of the existing Wieland Road Trail at the Sooke Business Park to Kemp Lake Road. Approximately 2.0 km.

Elements of the project:

- The Manager will determine rough location of trail on the Road right of way.
- This will be a multi-year project.
- The Commission has accepted the offer to secure/construct the trail portion on the Wieland Road statutory right-of-way. This trail section will be between the Kemp Lake Road (treed) section and the riparian area behind the storage business at Butler Industrial Park (approx. 805 meters).

Sheringham Point Trail

Staff cleaned and attached non-slip metal screening to a foot bridge on the trail.

Port Renfrew Community Hall

Several maintenance items have been or will soon be addressed:

• Replacement of locks scheduled March 20, 2024, has been completed. Funding for the lock replacement work will come from surplus funds from 2023 budget.

Review of Bylaw No. 3623, Recreation Services and Facilities Fees and Charges Bylaw

Each year the Commission is asked to forward a recommendation to the CRD Board regarding its fee schedules for the upcoming year.

Current fee schedules are attached (amendment Bylaw No. 4557).

The fee schedules were last changed in 2021 when the Commission resolved to:

- add a permit fee for children's parties (Schedule D)

- clarify that the clean-up fee is \$25.00 per hour (Schedule E)

Submitted by:	Don Closson, Manager, Juan de Fuca Electoral Area Parks and Recreation
Concurrence:	lain Lawrence, MCIP, RPP, Senior Manager, Juan de Fuca Local Area Services

SCHEDULE "D"

JUAN DE FUCA ELECTORAL AREA PARKS AND RECREATION FEES AND CHARGES Effective September 1, 2023

Special Events or Activities

PARK USE PERMIT SPECIAL USE CATEGORIES	PERMIT FEE (Subject to applicable tax)				
For events or activities such as a festival, tournament, competition, show or outdoor ceremony which attracts participants and spectators.	\$30.00/permit				
Frequent Users:5 or more events/year	\$120.00/permit				
For children's parties.	\$30.00/permit				
For private event such as weddings or birthdays with 10 or more participants.	\$100.00/permit				

SCHEDULE "E"

PORT RENFREW COMMUNITY RECREATION CENTRE FEES AND CHARGES

Effective September 1, 2023

Dance Hall (Subject to applicable tax)					
Events up to 100 people	\$ 200.00 day/night				
Events with greater than 100 people	Negotiated				
Set-up Fee	\$ 50.00				
Clean-up Fee (minimum 4 hours)	\$ 25.00/hr				
Damage deposit – events up to 100 people	\$100.00				
Damage deposit – events greater than 100 people	\$ 500.00				
Meeting Room (Subject to applicable tax)					
Rate per hour (4 hour minimum)	\$ 25.00/hr				
Fee for use of kitchen	\$ 50.00				
Offices (Subject to applicable tax)					
Monthly lease	Negotiated				